

Name: CONGREGATION ADAS DEJ Address: 225 37<sup>TH</sup> Street, Miami Beach, Fl 33140




WEST ELEVATION & SIGNAGE (FROM 37<sup>TH</sup>STREET) SITE & SURROUNDING AREAS Taken: 11/27/08



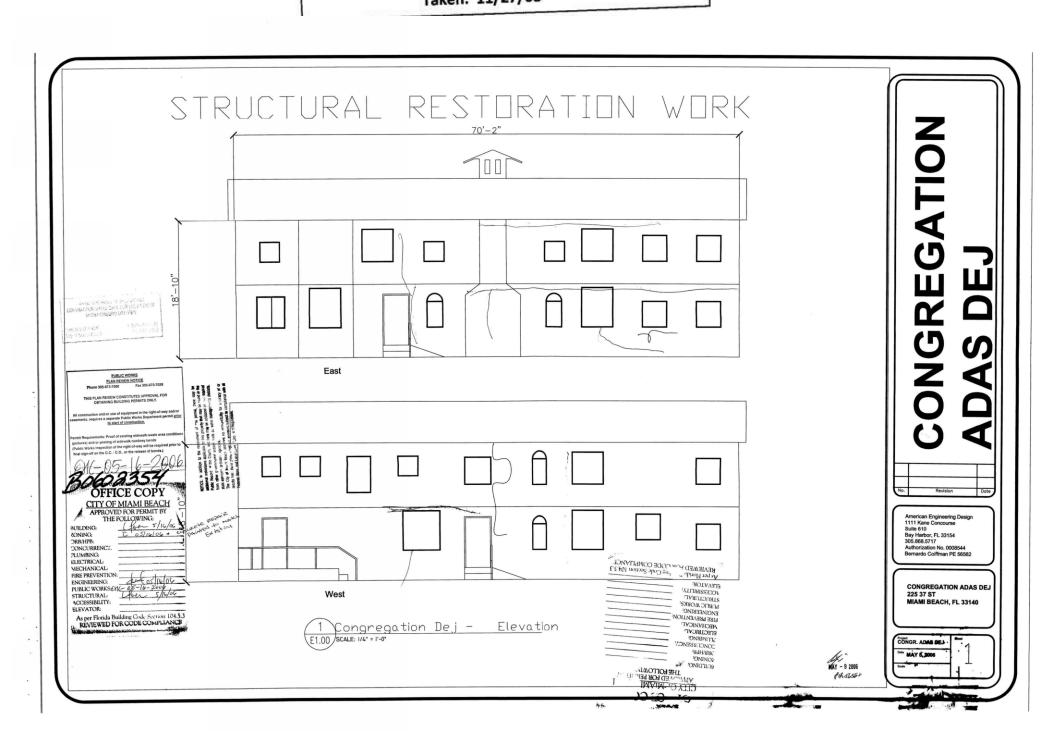
Name: CONGREGATION ADAS DEJ

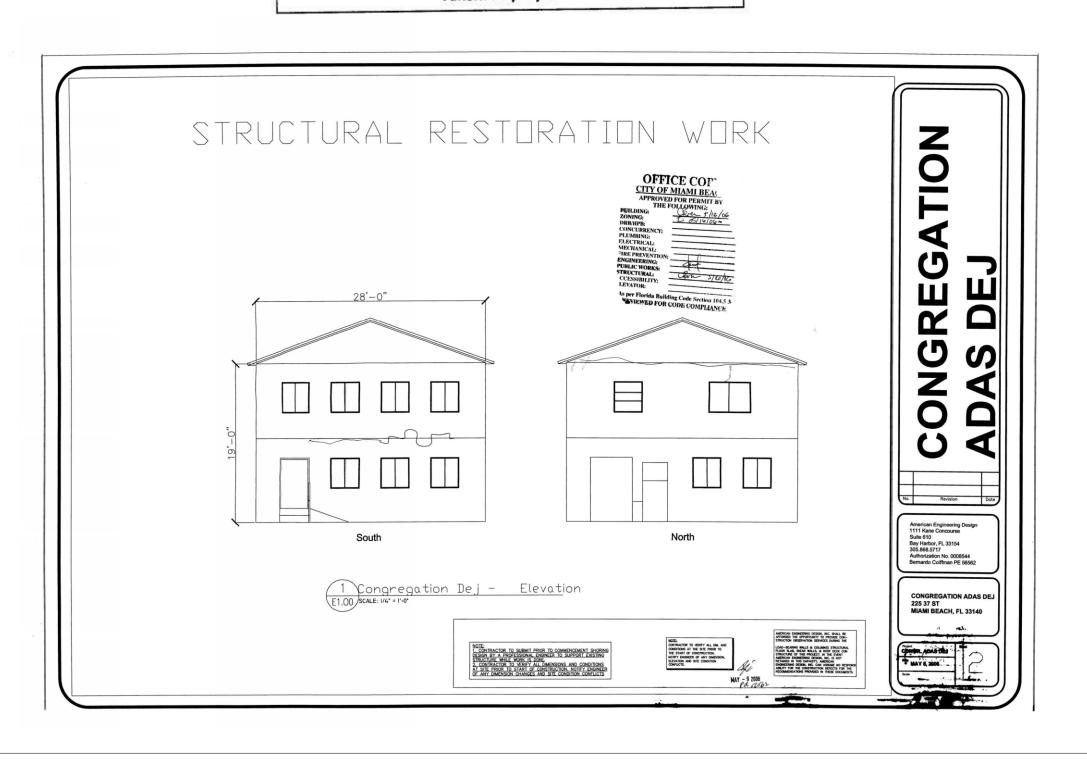
Address: 225 37TH Street, Miami Beach, Fl 33140

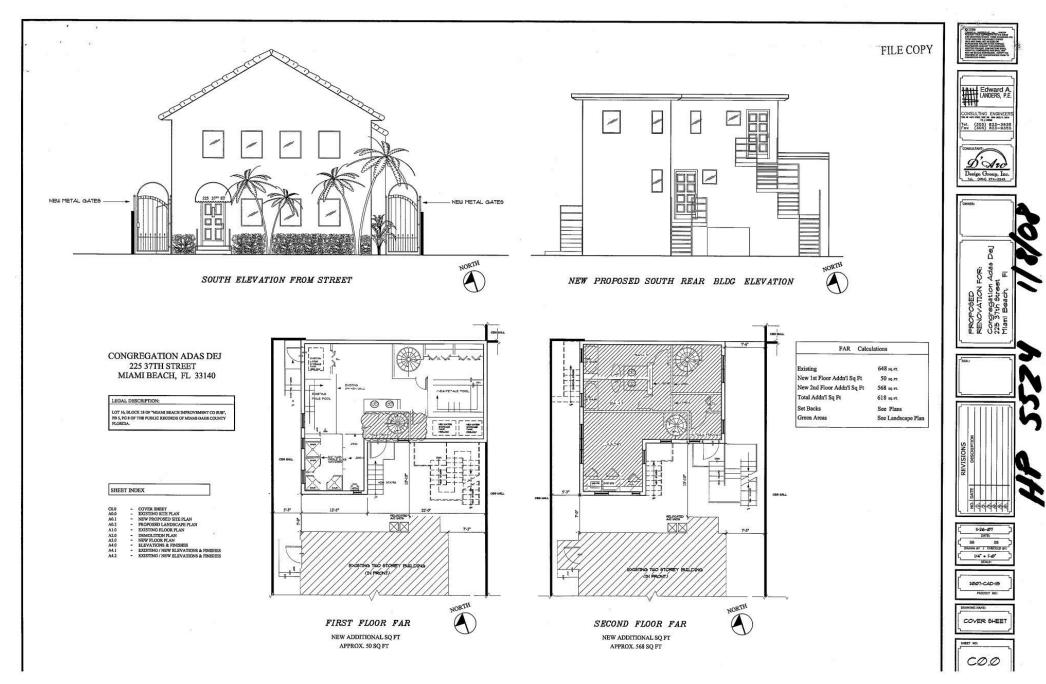
SOUTH ELEVATION OF PROPOSED BLDG FOR RENOVATION SITE & SURROUNDING AREAS Taken: 11/27/08



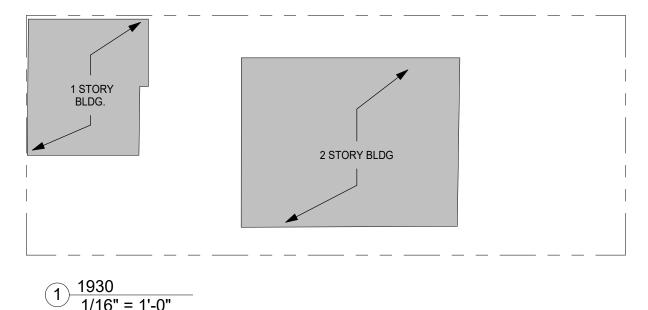
NORTH ELEVATION OF PROPOSED BLDG FOR RENOVATION SITE & SURROUNDING AREAS Taken: 07/06/07

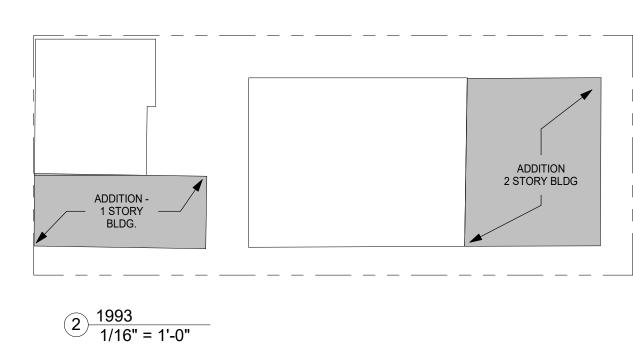


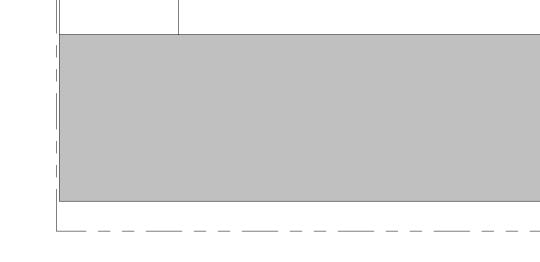




DIAGRAMMATIC SITE EVOLUTION








3 PROPOSED LAYOUT - 2022 1/16" = 1'-0"

ADAS DEJ SYNAGOGUE 225 37TH ST. MIAMI BEACH FL. 33139

HPB21-0492 FEB. 7TH 2022 **MICROFILM** 

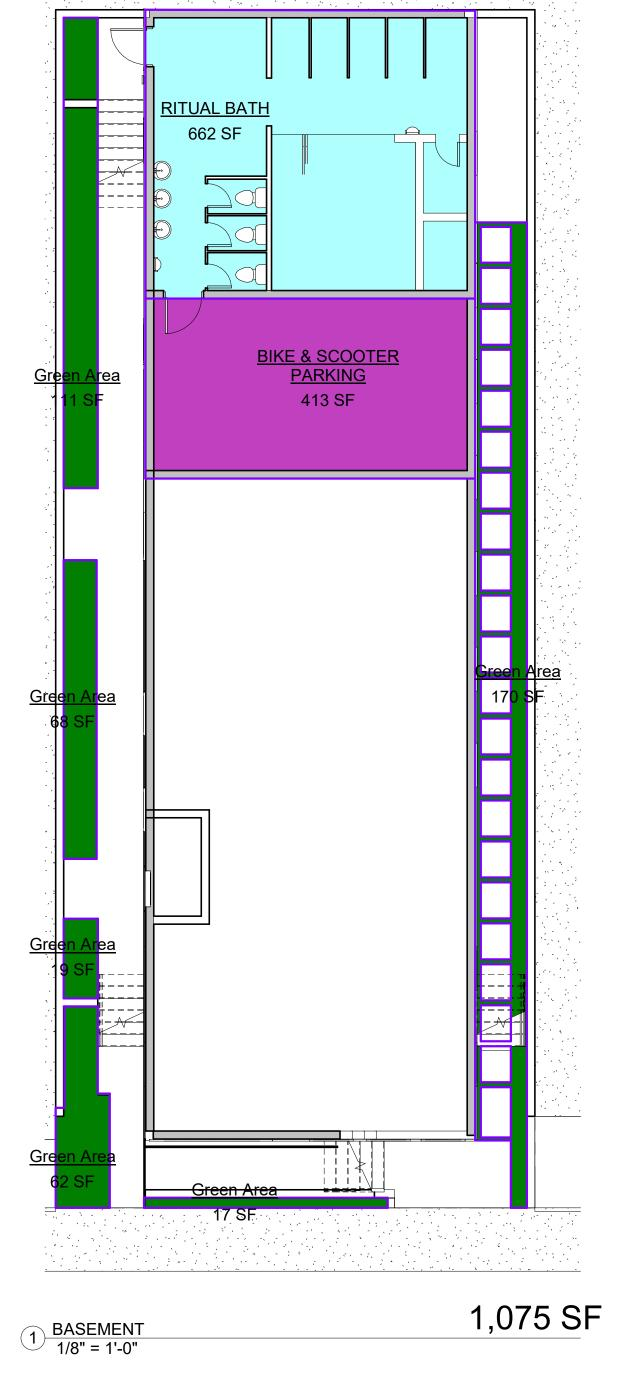
Project #21-009 **A0.6** 

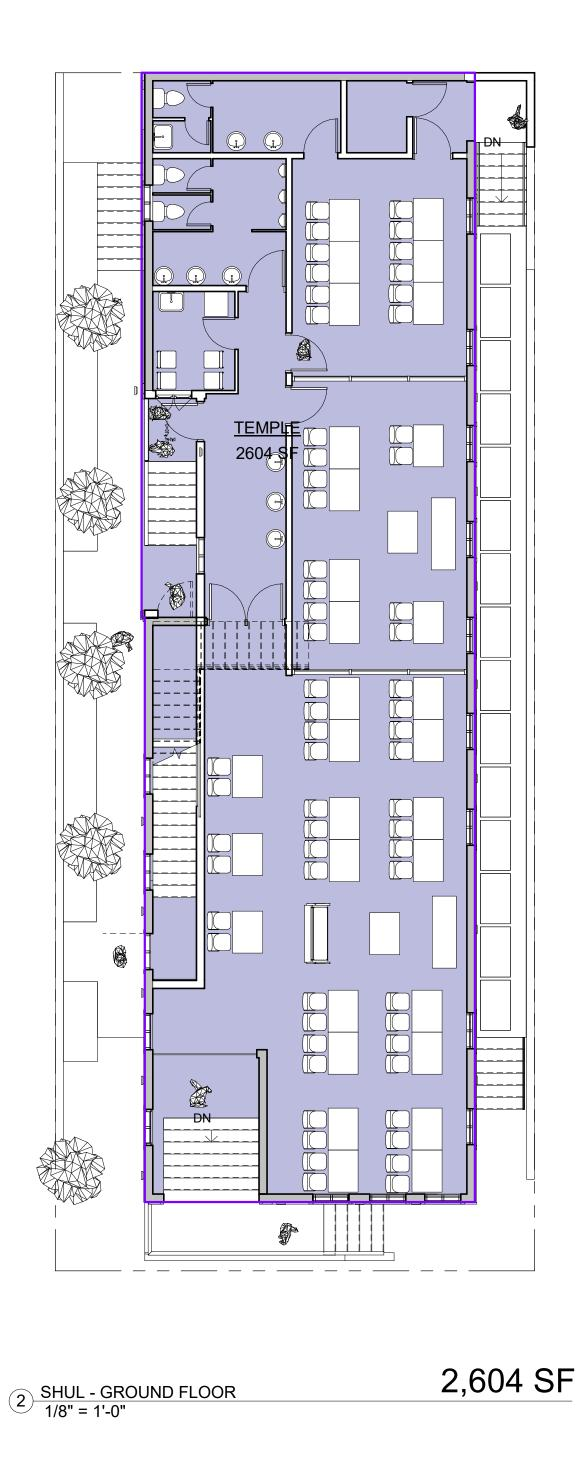


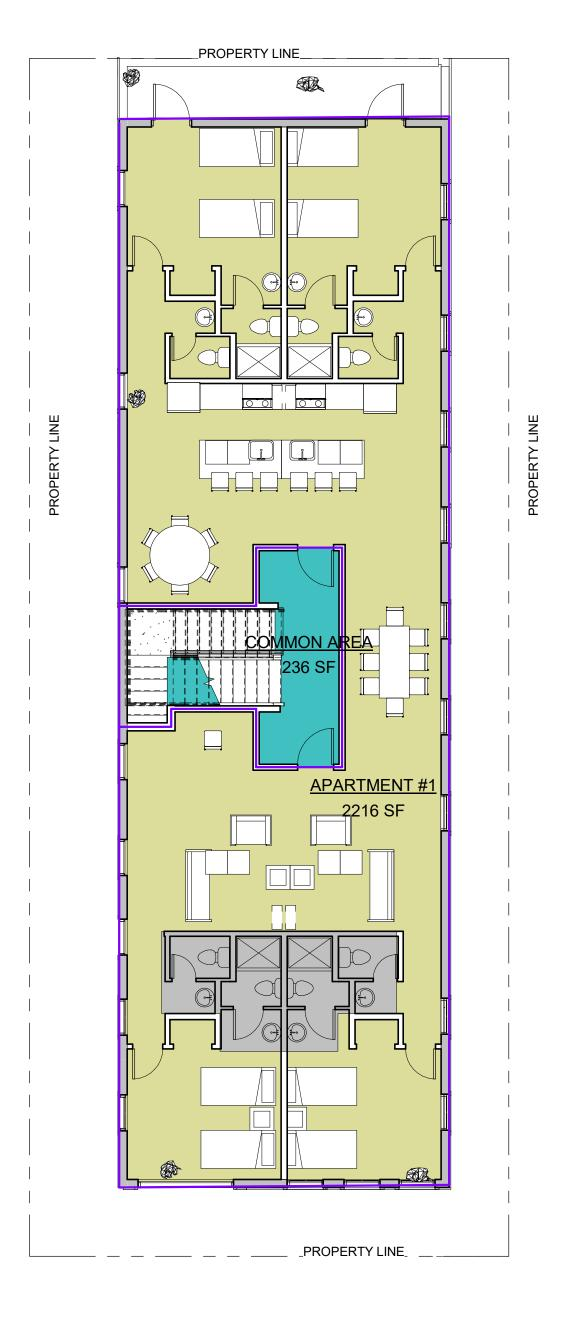
PROJECT LOCATION 225 37 STREET

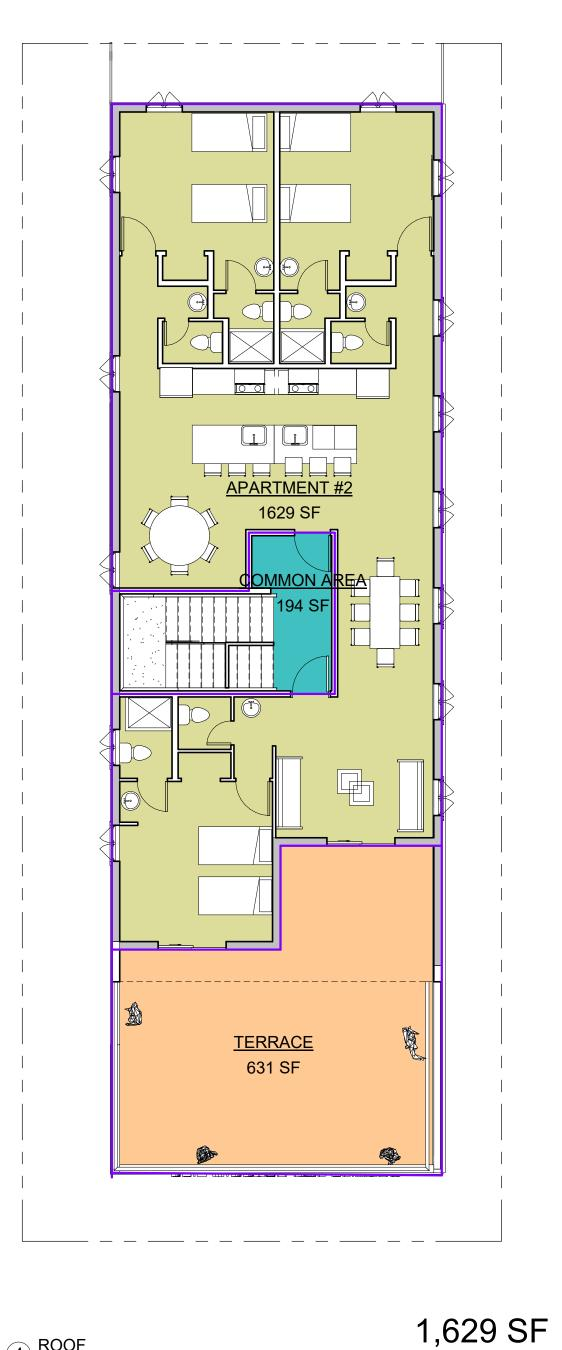












Green Space 447 SF

3 APARTMENT - 2nd LEVEL 2,216 SF

LOT SIZE = 4,000.00 SF

MAX F.A.R. 2.0 = 8,000.00 SF

Basement / Bycicle Parking = 1,075.00 SF Ground Floor TEMPLE = 2,604.00 SF 2nd Level APARTMENT #1 = 2,216.00 SF 3rd Level APARTMENT #2 = 1,629.00 SF TOTAL F.A.R. PROPOSED= 7,524.00 SF



4 ROOF 1/8" = 1'-0"

## REQUESTED VARIANCES

- A variance from the rear setback. Required 10'-0". Proposed zero.
- 2) A variance to exceed the maximum 25% projection allowed for an access steps and stoop in the front for the entrance to the main temple.
- 3) A variance for the front setback of the building. Required 20'-0". Proposed: 5'-9"
- 4) A variance for the east side setback. Required 7'-6". Proposed: 5'-0"
- 5) A variance for steps in the northeast setback for an entry to the women temple.
- 6) Minimun lot area (7,000 sq. ft): 4,000 sq. ft. proposed.
- 7) Minimun lot width (50'-0"): 40'-0" proposed.

See Zoning Data Chart on Page A0.1

