

Historic Preservation Board File No. 21-0481

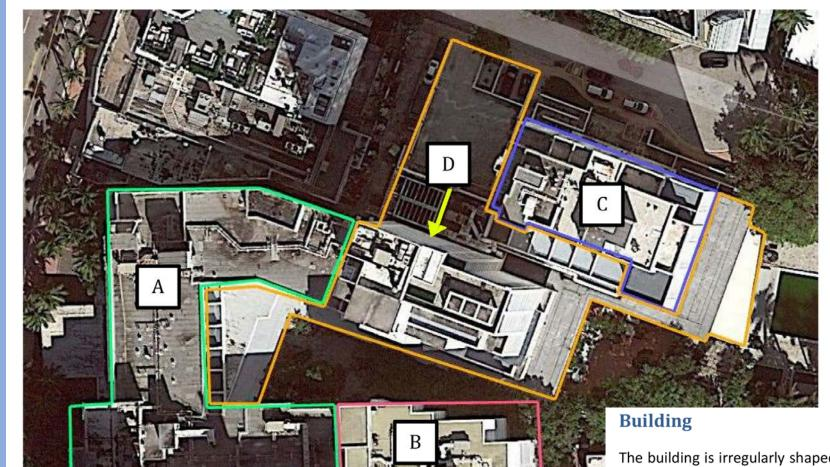
1901 Collins Avenue Shore Club

Presentation by Law Offices of Kent Harrison Robbins, P.A.

on behalf of the Setai Resort & Residences Condominium Association, Inc., Setai Hotel Acquisition, LLC / the Dempsey-Vanderbilt, Setai 1802 LLC, Setai 1808, LLC, Setai 2204, LLC, Setai Unit 2304 LLC, Two W Unit, LLC and Dr. Stephen Soloway.

February 8, 2022

THE FOUR BUILDINGS OF THE SHORE CLUB



The building is irregularly shaped and is comprised of four distinct components. (Fig. 145) The original Shore Club (A) has an irregular "U"-shaped plan. The front façade is oriented north-south and faces Collins Avenue, and two wings extend to the east. The 1955 addition to the Shore Club (B) is attached at the east elevation of the south wing of the "U". The former Cromwell Hotel (C) has a rectangular plan and is situated on a horizontal axis roughly parallel to 20th Street. The 1999-2001 additions (D) include the 20-story tower and the low-scale structures that connect the former Cromwell and the original Shore Club buildings.

SHORE CLUB 1955 MELVIN GROSSMAN ADDITION

CONTRIBUTING BUILDING TO BE DEMOLISHED



Fig. 69. Aerial view of Shore Club and former Cromwell, looking southeast, 1997.

(Chipperfield, Shore Club HRR)




Fig. 70. Aerial view of Shore Club and former Cromwell, looking southwest, 1997.

(Chipperfield, Shore Club HRR)

North Elevation

The north elevation features several setbacks. Projecting angled window bays and corner windows provide ocean views. (Fig. 179, Fig. 180, Fig. 181)



Fig. 179. View of north elevation of 1955 Shore Club Tower, looking southeast, July 2021.



Fig. 180. View of north elevation, looking west, July 2021.



Fig. 181. Detail of angled windows at north elevation, July 2021.

East Elevation

The east elevation is "L"-shaped with a setback at the north end to provide maximum ocean views. Projecting balconies with solid knee walls are present at each level, and an eyebrow ledge shelters the balconies at the top level. (Fig. 182, Fig. 183, Fig. 184)



Fig. 182. View of east elevation, looking west, July 2021.

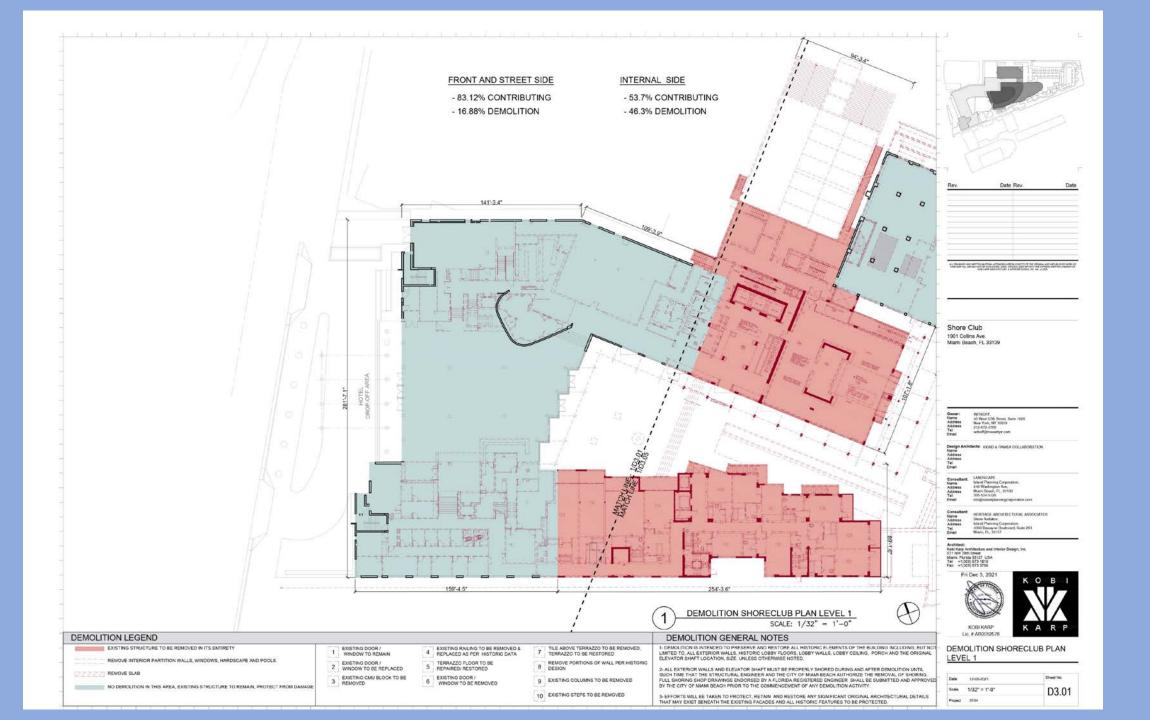


Fig. 183. View of east elevation, looking southwest, July 2021.



Fig. 184. Detail of balconies at east elevation, July 2021.

SHORE CLUB DEMOLITION PLANS





IMPACT OF DEMOLITION

DEMOLITION OF CONTRIBUTING BUILDING

 Loss of an important MiMo structure.

 Adds 32,000 square feet to an excessively massive tower.

SHORE CLUB PROPOSED WEST ELEVATION



A4.27 of Applicant's Final Submission Plans

SHORE CLUB PROPOSED NORTH ELEVATION





SHORE CLUB PROPOSED EAST ELEVATION



A4.24 of Applicant's Final Submission Plans

SHORE CLUB PROPOSED SOUTH ELEVATION



ORDINANCE §142-246(f)

FOR LOTS GREATER THAN 115,000 SQUARE FEET

1. TOWER MAY EXCEED 50 FEET UP TO 200 FEET.

2. TOWER MAY HAVE FLOORPLATE
UP TO A MAX OF 20,000 SQUARE FEET.

Miami Beach Code, §142-246 (f) states as follows:

Notwithstanding the above, for oceanfront lots located in the architectural district, with a lot area greater than 115,000 square feet, a ground floor addition, whether attached or detached, may exceed 50 feet in height, but shall not exceed 200 feet in height, in accordance with the following provisions:

- 1) Placement of the structure. The ground floor addition shall be located internal to the site, and shall be set back a minimum of 100 feet from the front property line, 75 feet from the streetside property lines, and 100 feet from the rear (oceanfront) property line.
- 2) Limits on the floorplate of additions exceeding 50 feet in height. The maximum floor plate size for the portion of an addition that exceeds 50 feet in building height is 15,000 square feet per floor, excluding projecting balconies. The historic preservation board may approve an increase in this overall floor plate, up to a maximum of 20,000 square feet per floor, excluding balconies, in accordance with the certificate of appropriateness criteria in chapter 118, article X of these land development regulations.