#### **GENERAL LANDSCAPE NOTES**

#### REFER TO ARCHITECTURE FOR SITE, BUILDING, AND ZONING INFORMATION.

- 1. The Contractor shall be responsible for verifying all underground utilities prior to digging in any area. The Contractor shall notify all necessary utility companies 48 hours minimum prior to digging for verification of all underground utilities, irrigation and all other obstructions and coordinate with Owner's Representative prior to initiating operations. Drawings are prepared according to the best information available at the time of preparing
- 2. The Contractor is responsible to ensure proper watering and maintenance of new and relocated materials during the warranty period.
- 3. Contractor is to report any discrepancies between the construction drawings and field conditions to the Owner immediately
- 4. All planting materials shall meet or exceed Florida Grade # 1 as specified in Grades and Standards for Nursery Plants and Part II, Palms and Trees, current edition
- 5. Contractor shall familiarize himself/herself with existing site conditions prior to initiating planting. All existing site furnishings, paving, landscape and other elements to remain shall be protected from any damage throughout all construction phases unless otherwise noted.
- 6. Landscape Contractor shall coordinate all work with related contractors and with the general construction of the project in order not to impede the progress of the work of others or the Contractor's own work. Landscape contractor shall provide schedule of his/her works two weeks in advance, beginning two weeks prior to commencing landscape trade construction.
- 7. Contractor shall be responsible to remove existing ground cover for all planting beds as specified prior to planting relocated material. Contractor 33. The contractor shall take every precaution to prevent damage to all utilities (both above and below ground) within the project area. Damage to shall be responsible to replace all portions of existing landscape and hardscape areas damaged while completing planting installation with same grass or materials species to the satisfaction of the Owner
- 8. The Contractor shall bear all costs of testing of soils, amendments, etc. associated with the work and included in the specifications. Prior to commencement of the landscape planting work the Contractor shall provide complete soil tests with recommendations for the installation area.
- 9. All plant material that may need to be replaced shall be in full and strict accordance to Florida No. 1 grade, according to the "Grades and Standards for Nursery Plants", published by the Florida Department of Agriculture and Consumer Services, the project manual and/or specifications. Plant material in some cases may exceed Florida No. 1 grade in order to meet the minimum requirements for the project.
- 10. Landscape Contractor shall field stake the location of all plant material prior to initiating installation for the review and approval of the Owner and/ or Landscape Architect.
- 11. Landscape Contractor shall field adjust location of plant material as necessary to avoid damage to all existing underground utilities and/or existing above ground elements. All changes required shall be completed at the Contractor's expense and shall be coordinated with the Owner and the Landscape Architect.
- 12. Any substitutions in size and/or plant material must be approved by the Landscape Architect or Owner prior to modification of the contract, purchasing and delivery of plants. All plants will be subject to approval by Landscape Architect and/or Owner before planting can begin. All plant materials will not include any plants considered to be invasive to South Florida's native plant communities.
- 13. Contractor shall refer to the landscape planting details, general notes and the project manual and/or specifications for further and complete landscape planting instructions
- 14. Landscape Contractor shall coordinate all planting work with permanent or temporary irrigation work. Landscape Contractor shall be responsible for all hand watering as required by Owner to supplement irrigation watering and rainfall.
- 15. Landscape Contractor shall be responsible for hand watering in all planting areas, regardless of the status of existing or proposed irrigation.
- 16. Landscape Contractor shall clean the work areas at the end of each working day. Rubbish and debris shall be collected and deposited off-site

All materials, products and equipment shall be stored in an organized fashion as directed by the Owner.

- 17. Landscape Contractor shall regrade all areas disturbed by plant removal, relocation and/or installation work, Landscape Contractor shall replace (by equal size and quality) any and all existing plant material disturbed or damaged by plant removal, relocation, and/or installation work.
- 18. Guying I staking practices shall not permit nails, screws, wires etc., to penetrate outer surface of tree or palm. Trees or palms rejected due to this practice shall be replaced at the Contractor's expense
- 19. Burlap material, wire cages, plastic straps, etc., must be cut and removed from top one third
- 20. Trees grown in grow bags or grow bag type material are not allowed.
- 21. Plant size specifications take precedence over container size.
- 22. Contractor to verify quantities and report any discrepancies to Owner and/or Landscape Architect.
- 23. Remove and replace sidewalk. Reconstruct swale. Mill and resurface 2in. avg. using type S-III asphalt mix design on the driving lane. Any work and/or improvements to the right of way including landscaping and irrigation require a separate CMB Public Works Department ROW Construction
- 24. The locations of hardscape and landscape, as shown in these plans, are approximate. The final locations may be adjusted to accommodate unforeseen field conditions, to comply with safety setback criteria, to avoid creating unsafe sight conditions, or as otherwise directed by or approved by the landscape architect.
- 25. Existing grades and existing site information shown on this plan is compiled from base information supplied by the surveyor and architect. The contractor is responsible for confirmation of actual site conditions. Urban robot accepts no responsibility for existing topographic and existing site information.

26. The general contractor shall require landscape installation sub-contractor to provide a detailed report and strategy for the transplanting, staging and reuse of any existing trees or palms within the proposed landscape plans. This shall be verified and approved by the landscape architect.

L1

Landscape Plans

Landscape Notes

Arborist Report A

Arborist Report B

Site Planting Plan

Planting Plan

Removed Alternative

Atrium Planting Plan

Roof Planting Plan

Planting Details

Site Planting Schedule

Mezzanine & Parking Roof

Tree Disposition Plan

Tree Disposition Schedule

L1.1

L1.2

L1.3

114

L1.5

L1.6

L1.6a

117

L1.8

119

L1.10

L1.11

- 27. All dimensions and layout information is referenced to coordinates points provided on the survey.
- 28. The contractor shall verify all existing conditions prior to the commencement of work. Any discrepancies shall be reported to the owner's representative immediately
- 29. The contractor shall perform all work in accordance with all local, state and federal regulations and shall obtain all necessary permits for this
- 30. All site work shall be performed in accordance with landscape (I) and, if applicable, civil (c) drawing sets.
- 31. All notes and dimensions are typical unless otherwise noted.
- 32. All dimensions are square (parallel or perpendicular) unless otherwise noted. The contractor shall notify the owner/owner's representative immediately in the event of any discrepancies found in the documents and/or field, or of conditions uncovered in the work which are not reflected in
- any utilities as a result of actions by the contractor shall be restored by the contractor, at his expense, to conditions equal to or better than before the
- 34. Any areas disturbed by equipment, material storage, demolition and/or installation procedures are to be restored to original (or better) condition by contractor before completion of project and are subject to approval by owner's representative. All existing grassed areas not adequately protected and therefore damaged during construction, shall be replaced by the contractor at no additional cost to the owner.
- 35. The contractor is responsible for keeping the site clean of miscellaneous debris throughout the construction period. All waste material is to be disposed of immediately to an off-site location, unless otherwise indicated on the plans.
- 36. Contractor is responsible for general clean-out of all drainage basins (new and existing), manholes and/or other drainage features which have accumulated sediment as a result of construction activities.
- 37. The contractor shall provide all equipment, labor, materials and related work necessary for the prevention and control of dust resulting from operations in the performance of work of this contract. All cost in connection there with shall be considered to be included in the various unit and/or lump sum prices bid for the various item as listed in the bid.
- 38. Contractor shall submit shop drawings and/or samples of all materials to landscape architect as required within the detail drawings and notes.
- 39. All installation shall comply with City of Miami Beach ordinances. All discrepancies shall be notified to Landscape Architect immediately.

111 SW 3rd Street, Floor 4 Miami Florida 33133 License No. L18000278579

Jonathan W. Cardello, AIA

FL License No. AR93391

Site Planting Plan Bus Stop

Michigan Avenue Miami Beach, Florida

Landscape Notes



HPB FINAL SUBMITTAL 09 MARCH 2022

ALVEY TREE Consulting

ALVEY TREE CONSULTING LLC ALEXIS ALVEY ISA BOARD CERTIFIED MASTER ARBORIST®
#NY-5539B

Arborist Report 411 Michigan Avenue Miami Beach

10/18/2021



**DBH (in)** - 48

Height (ft) - 28

Canopy Spread (ft) - 40

**Arborist Report** 10/18/2021

On October 13th, 2021 I visited the property located at 411 Michigan Avenue at the request of Urban Robot Associates. I evaluated the trees on the site in anticipation of new construction. For each tree, I confirmed species, location, and size (Height, Spread, DBH); evaluated condition (Poor, Fair, Good); provided relevant comments about health and condition; and took photographs. Street trees are included.

For tree disposition and Tree Protection Zones, please see the landscape plans. For trees and palms that are to remain, protective barriers shall be placed at the dripline or 10ft radius from the trunk, whichever is greater. Barriers shall be installed prior to the start of construction, and shall remain in place until development is completed and until the department authorizes their removal. Barriers shall be a minimum of 4ft high, and shall be constructed of continuous chain link fence with metal posts at 8ft spacing, or of 2x4 posts with three equally spaced 2x4 rails. Posts may be shifted to avoid roots. No materials shall be placed or disposed of within the TPZ. Natural grade shall be maintained within the TPZ.

My findings are summarized in the following pages. This report shall in no shape or form be construed as a tree risk assessment which is beyond the scope of work written in the contractual agreement. Please feel free to contact me should any questions arise. Thank-you for the oppor-tunity to assist in this manner.



ISA Board Certified Master Arborist® #NY-5539B

Alvey Tree Consulting LLC 516-728-1366 alveytree@gmail.com

Property Location -411 Michigan Avenue

Miami Beach, FL 33139

Client -Urban Robot Associates

Justine Velez, RLA, Principal 420 Lincoln Road, Suite 600, Miami Beach, FL 33139 786.246.4857 / justine@urbanrobot.net

**DBH (in) -** 16.5

Height (ft) - 40

DBH (in) - 14

Height (ft) - 35

Canopy Spread (ft) - 16

Canopy Spread (ft) - 18

Tree #1

Tree #2 Common Name Royal Palm

Scientific Name

Roystonea regia

Common Name

Scientific Name

Tree #1 is a Royal Palm street tree located along Fifth Street. It is growing in a sidewalk cut-out. The tree is in fair condition with a sharply pencilling trunk and

ree #2 is a Royal Palm street tree located along Fifth street. It is growing in a sidewalk cut-out. The tree is n fair condition with a sharply pencilling trunk and hlorotic foliage.

Condition



Tree #3

Common Name -

Scientific Name -

ee #3 is a Royal Palm street tree located along Fifth reet. It is growing in a sidewalk cut-out. The tree is fair condition with a sharply pencilling trunk and

Condition -

Native? -



Tree #4 **DBH (in)** - 16 Common Name -

Royal Palm Scientific Name Roystonea regia

Height (ft) - 33 Canopy Spread (ft) - 18

**DBH (in)** - 17

Height (ft) - 35

Canopy Spread (ft) - 16



ee #4 is a Royal Palm street tree located along Fifth reet. It is growing in a sidewalk cut-out. The tree is in od condition with a healthy green canopy.

ALVEY TREE CONSULTING

Tree #8

Mahogany

Tree #9

Mahogany

Common Name

Common Name

Scientific Name

**DBH (in) -** 10.5 Height (ft) - 18 Canopy Spread (ft) - 8

ree #8 is a Mahogany located on the south side of the property. It is in poor condition with a small canopy. The



**DBH (in)** - 13

Height (ft) - 30

Canopy Spread (ft) - 12

Tree #10 is a Sabal Palm located on the south side of the

Native?

Native? -



Tree #11 Common Name -

Tree #10

**Common Name** 

Scientific Name

**DBH (in) - 8.5** Foxtail Palm Height (ft) - 20

Scientific Name -Canopy Spread (ft) - 15 Wodyetia bifurcata





DBH (in) - 14.5

Height (ft) - 40

Canopy Spread (ft) - 15

Tree #9 is a Mahogany located on the south side of the property. It is in poor condition. There is little that remains of the canopy. Many limbs have been removed and the tree has poor form. There is an injury on the

Condition



e #11 is a Foxtail Palm located on the south side of the perty. It is in poor condition with a pencilling trunk d chlorotic foliage.



Tree #5

Common Name

Green Buttonwood

Scientific Name -

Conocarpus erectu

Tree #6 Common Name

Tree #5 is a large Green Buttonwood

street tree located along Fifth Street. t is growing in a planting swale that

idest. the tree is multi-trunked and

as hatracked previously, and now a

was haracked previously, and now a dead trunk is present (circled in red, below left). Many of the trunks have included bark and there is decay in the tree crotch (circled in red, below right). The canopy hangs low over the stream the canop knags low over the stream of with only approximately left of overhead clearance. This is hazardus for taller pedestrains. A number of other limbs in the canopy have been hartacked. There are large surface roots throughout the entire planting swale are. If this tree is proposed to remain, a tree risk assessment is recommended.

mately 13ft wide at its

Brazilian Pepper Scientific Name

Tree #7

Mahogany

Common Name -

e property. The tree is in good condition. It has a dense snopy and has grown quite tall for a Pepper. fore need to be removed



**DBH (in) -** 9.5

**DBH (in)** - 16

Height (ft) - 35

Canopy Spread (ft) - 25

Native?

Height (ft) - 35 Scientific Name -Canopy Spread (ft) - 12 Swietenia mahaaoi



recently a Mainingain located on the south side of the oroperty. It is in fair condition with a narrow columnar tabit. It is growing through the canopy of Brazilian depper #6 and is competing with it. There is an injury to

Tree #12 Notes - TPZ Calculations & Tree and Palm Relocation **DBH (in) -** 10.5 Native?

Condition -

Tree #12 is a Mahogany located in the southwest corner of the property. The tree is in poor condition and has been hatracked. Little canopy remains.

Common Name -

Scientific Name -

ALVEY TREE CONSULTING

Height (ft) - 16

Canopy Spread (ft) - 10

Tree Protection Zone (TPZ) -For trees and palms that are to remain, protective barriers shall be placed at the dripline or 10ft radius

From the trunk, whichever is greater.

For trees and palms that are to relamin, protective barriers shall be placed at the dripline or 1 - 2ft outside the rootball, whichever is greater.

Tree and Palm Relocation Notes -

1. All phases of transplanting trees and palms to be performed or supervised by Certified Arborist.

2. Trees to be relocated shall be root pruned six to eight weeks prior to transplanting. Landscape Contractor shall

maintain transplanted material during construction period by watering, moving, spraying, fertilizing, and pruning.

3. Landscape Contractor is responsible for verifying locations of all underground and overhead utilities and easements

3. Earloscape Contractor is responsible to wreniying locations or an intelligential on the intelligence and easternity prior to commencing work. All utility companies and/or the General Contractor shall be notified to verify locations prior to digging. Utility trenching is to be coordinated with the Landscape Contractor prior to beginning of project. The Owner and Certified Arborist shall not be responsible for damage to utility or irrigation lines.

4. The Landscape Contractor shall comply with all local and state codes and shall be responsible for obtaining all appli-

5. The Landscape Contractor shall regularly inspect the relocated material to ensure compliance with standard horticultural practices.

6. The Landscape Contractor is responsible for guaranteeing the transplanted trees and palms for a period of one year. At the time of the final inspection all transplanted trees and palms that are not in viable condition shall be replaced by the Landscape Contractor.

7. The Landscape Contractor shall take all precautions to minimize shock of root pruning and transplanting in accor-

dance with standard arboriculture practices. 8. The diameter of the root ball to be transplanted shall follow the guidelines set forth in the latest edition of the Florida

Grades and Standards for Nursery Plants

Oracles alto Scandards for Norsery Praints.

9. Roots shall be cleanly cut with a sharp spade, hand saw, chainsaw, or other approved root-pruning equipment.

10. Trees shall not be pruned at transplanting to compensate for root loss. Any pruning required shall be as per the ANSI A300 Standards.

11. For all palms except Sabal palmetto, only dead fronds shall be removed. Sabal palmetto shall have all fronds cut

without damaging the bud. Fronds shall be securely tied around the bud prior to relocation and shall be untied after placement in the new planting hole. The bud shall be protected from damage or injury during relocation.

12. After root pruning trees, backfill roots to original existing grade with existing soil free of any deleterious material to

The rectified purpose of 3" much over backfill area to prevent weed growth, conserve moisture and prevent evaporation. Keep mulch 6" away from the trunk.

14. Provide tree protection as per Landscape Architect's Tree Protection Detail to ensure that the tree or root system is

not damaged during the root-pruning period.

15. After root pruning and prior to relocation, tree(s) shall be watered a minimum of twice weekly.

16. Transplanting shall occur within 24 hours after being dug for relocation. The root ball shall be kept moist.

17. Digging and preparation of the new hole for the transplant shall be done prior to removing the tree from the existing

18. The depth of the new hole shall be equal to the depth of the root ball and the width shall be equal to two to three

19. Trees and palms shall be lifted from the ground with heavy equipment designed specifically for tree relocation so 15. Itees and paints shall be linted from the ground with nearly equipment designed specifically for tree relocation so that the trunk and crown is not impacted and damaged by the equipment.

20. The slings used to lift the trees and large palms shall be non-binding nylon slings that are wrapped under the root ball to support the weight of tree or palm. Slings shall not be solely wrapped around the trunk of the tree. Padding the

sling may be necessary so that the trunk is not damaged.

#### Notes - Tree and Palm Relocation (Contd.)

21. Trees and palms shall be planted so that the top of the rootball is flush with the existing grade. Ensure that deep planting does not occur. The tree and palm shall be centrally positioned in the planting hole and set straight, plumb or normal to the growth pattern prior to transplanting.

22. Transplanted trees and palms shall be backfield with a uniform mix of 25% fully decomposed compost and 75%

existing site soil cleaned free of weeds and rocks.

23. Trees and palms shall be watered to eliminate air pockets in the backfill mix prior to mulching

24. A 4" soil berm shall be created around the edge of the planting hole to hold water, or as per the Landscape Archi-

24. A 4" soil berm shall be created around the edge of the planting hole to hold water, or as per the Landscape Architect's Planting Details.

25. Install tree and palm bracing as per the Landscape Architect's Planting Details, to ensure stability of trees and palms.

26. After transplanting trees and palms, the Landscape Contractor shall be responsible for watering to maintain soil moisture during the guarantee period. The following schedule is suggested: First month- Daily; Second month- 3 times per week; Third and Fourth month- 2 times per week; Last Eight months - 1 time per week. For trees over 4" in caliper at the time of planting, the suggested schedule is. First 6 weeks- Daily; from 1.5 months to 6 months - 3 times per week,

#### Notes - Tree and Palm Protection

1. Fences shall be erected to protect trees and palms to be preserved. Fences define a specific protection zone for each tree or group of trees. Fences shall be installed prior to the beginning of construction and are to remain until all site work has been completed. Fences may not be relocated or removed without the written permission of the Arborist. Refer to the Landscape Architect's Tree Protection Detail.

2. Construction trailers, traffic, and storage areas must remain outside fenced areas at all times.

3. All underground utilities and drain or irrigation lines shall be routed outside the tree protection zone. If lines must traverse the protection area, disturbance shall be minimized by using techniques such as tunneling or boring. 4. No materials, equipment, spoil, or waste or washout water may be deposited, stored, or parked within the tree pro-

5. Additional tree pruning required for clearance during construction must be approved by the Certified Arborist and

shall be performed by trained arborists, not by construction personnel.

6. If injury should occur to any tree during construction, it should be evaluated as soon as possible by the Landscape Contractor and the Certified Arborist should be notified immediately.

7. Any grading, construction, demolition, or other work that is expected to encounter tree roots must be monitored by the Landscape Contractor.

8. All trees shall be irrigated at least two times a week. Each irrigation session shall wet the soil within the tree protections.

tion zone to a depth of 30 inches.

9. Before grading, pad preparation, or excavation for foundations, footings, walls, or trenching near trees the trees shall be root pruned at the edge of the tree protection zone by cutting all roots cleanly to a depth of 36 inches. Roots shall be

to tool planet a tire begin in its deep protection zone by outning an inost cleanly to a deep not so uniness, soots sharing cut manually by digging a trench and cutting exposed roots with a saw, wibsting kinfe, rook saw, narrow trencher with sharp blades, or other approved root-pruning equipment.

10. Any roots damaged during grading or construction shall be exposed to sound tissue and cut cleanly with a saw.

11. Spoil from trenches, basements, or other excavations shall not be placed within the tree protection zone, either

mporarily or permanently. 12. No burn piles or debris pits shall be placed within the tree protection zone. No ashes, debris, or garbage may be

13. Maintain fire-safe areas around the fences. Also, no heat sources, flames, ignition sources, or smoking is allowed

13. Maillatil increase areas around the letters. Ass., in the case assets, manually assets, assets, as a second reference and the reference around each tree, cluster of trees, or the edge of the preservation area at the specified distance. Protective barriers shall be a minimum of four feet above ground level and shall be constructed of wood, plastic, or metal, and shall remain in place until development is completed. Protective barriers shall be in place prior to the start of any construction.

Understory plants within protective barriers shall be protected.

13. One excess oil, fill, equipment, building materials or building debris shall be placed within the areas surrounded by protective barriers, nor shall there be disposal of any waste material such as paints, oils, solvents, asphalt, concrete, mortar or any other material harmful to trees or understory plants within the areas surrounded by protective barriers.

17. Trees shall not be braced in such a fashion as to scar, penetrate, perforate or otherwise inflict damage to the tree. 18. Natural grade shall be maintained within protective barriers. In the event that the natural grade of the site is changed as a result of site development such that the safety of the tree may be endangered, tree wells or retaining

walls are required.

19. Fences and walls shall be constructed to avoid disturbance to any protected tree. Post holes and trenches located close to trees hall be dug by hand and adjusted as necessary, using techniques such as discontinuous footings, to avoid damage to major roots.

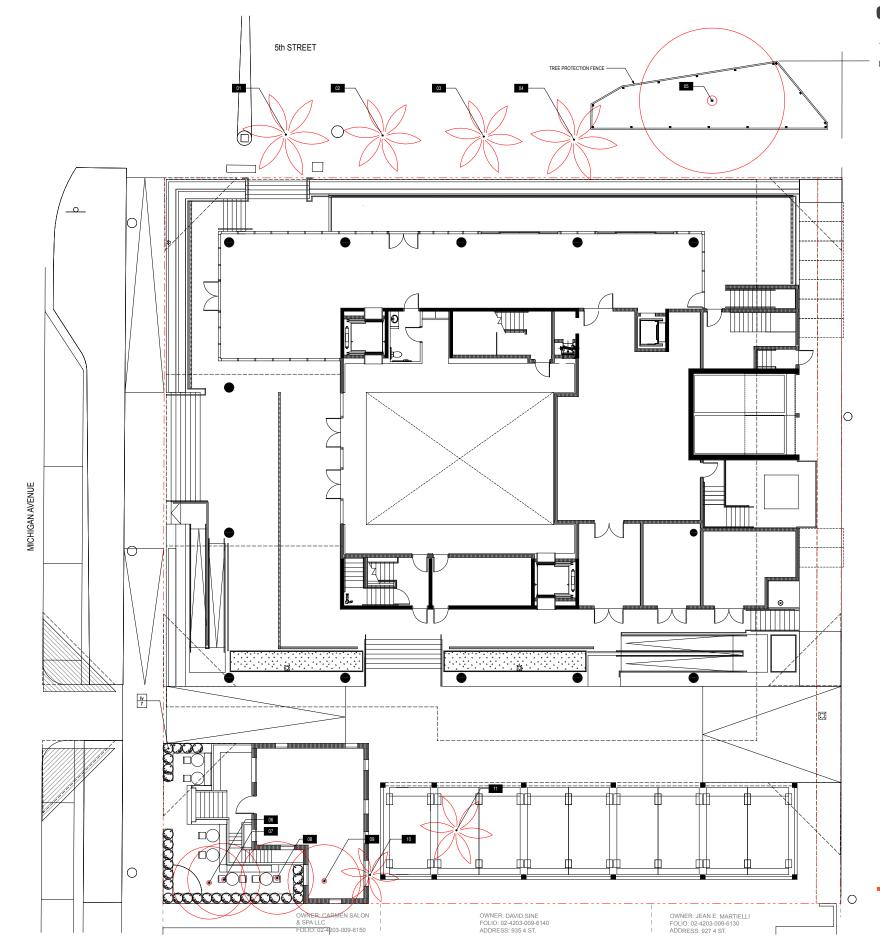
ALVEY TREE CONSULTING ALVEY TREE CONSULTING

411

## LEGEND 000 EXISTING TREE TO REMOVE

REFER TO DISPOSITION FULL SCHEDULE ON SHEET L1.5

DISF	POSITION SCHEE	DULE				
ID	Symbol	Botanical Name	Common Name	DBH	Height	Spread
01		Roystonea regia	Royal Palm	16.5"	40'	18'
02		Roystonea regia	Royal Palm	14"	35'	16'
03		Roystonea regia	Royal Palm	17"	35'	16'
04		Roystonea regia	Royal Palm	16"	33'	18'
05	0	Conocarpus erectus	Green Buttonwood	48"	28'	40'
06	•	Schinus terebinthifolius	Brazilian Pepper	16"	35'	25'
07	•	Swietenia mahagoni	Mahogany	9.5"	35'	12'
08	•	Swietenia mahagoni	Mahogany	10.5"	18'	8'
09	•	Swietenia mahagoni	Mahogany	14.5"	40'	15'
10		Sabal palmetto	Sabal Palm	13"	30'	12'
11		Wodyetia bifurcata	Foxtail Palm	8.5"	20'	15'



CUBE 3 CUBE 3, LLC 111 SW 3rd Street, Floor 4 Miami, Florida 33133 License No. L18000278579

Jonathan W. Cardello, AIA

FL License No. AR93391

411 Michigan Avenue Miami Beach, Florida

Tree Disposition Plan Scale: 1" = 20'-0"



HPB FINAL SUBMITTAL 09 MARCH 2022

- Protective barriers shall be placed at the drip line of each tree, cluster of trees, or preservation area, and in no case less than ten feet from the
- trunk of any protected tree, tree cluster or preservation area.

  2. In situations where trees have been transplanted to the project site, the protective fencing shall be placed no closer to the tree than a point one to two feet outside the root ball, or at the drip line, whichever is greater.
- 3. Fenced tree protection zones shall be extended where necessary to protect tree canopies roots.
- 4. If trees are to be preserved in place and root pruning is required to accommodate new construction, the root pruning locations shall be identified and approved by the environment and sustainability department, and fencing shall be installed one to two feet beyond the edge of the root ball. The installation of the fencing shall be coordinated with any phased root pruning.
- 5. All protective barriers shall be installed prior to the start of any construction or site development, including tree removal, demolition or landclearing activities, and shall remain in place throughout all phases of construction. Protective barriers shall be maintained in place until development is completed and shall not be removed until the environment and sustainability department inspects the site and authorizes their removal. 6. Understory plants within areas surrounded by protective barriers shall be protected.
- 7. No disposal of any waste material such as paints, oils, solvents, asphalt, concrete, mortar, or any other material shall occur within the areas - CONTINUOUS CHAINLINK FENCE

  Surrounded by protective barriers.

  8. Natural grade shall be maintained on areas surrounded by protective barriers. In the event that the natural grade of the site is changed as a result of site development such that the safety of the tree may be endangered, tree wells or retaining walls are required.
  - 9. Only hand digging and grading activities will be permitted within the tree protection zone. All surrounding areas must be graded to a point that
  - meets the outside of the tree protection zone. 10. Underground utility lines, including, but not limited to, irrigation, plumbing, electrical, or telecommunication lines, shall be placed outside the
  - areas enclosed by protective barriers. If such placement is not possible, disturbance and root damage shall be minimized by using techniques such as tunneling, hand digging, excavation with an air spade, or the use of overhead utility lines.
  - 11. No vehicles or equipment shall be permitted within areas surrounded by protective barriers. 12. The cutting of roots with a diameter of two inches or larger is prohibited, unless there is no feasible alternative, as determined by the environment and sustainability director.
  - 13. Trees shall be evaluated by the environment and sustainability director to determine whether the root cutting will destabilize the tree or cause unacceptable damage to the tree.
  - 14. Root cuts shall be made, at minimum, a distance from the trunk equivalent to three times the tree's trunk diameter at four and one-half feet above ground unless unavoidable because of sidewalks, pavement, or other infrastructure. Root cuts must be made at a distance from the trunk equivalent to five times the tree's DBH or greater in all other circumstances.

١	Tree Protection Detail
Г	

NOT TO SCALE

DIS	SPOSITION S	CHEDULE										
ID	Symbol	Botanical Name	Common Name	DBH	Height	Spread	Native	Condition	Protect	Remove	Relocate	Reason for Removal
01		Roystonea regia	Royal Palm	16.5"	40'	18'	Υ	FAIR; FDOT ROW		Х		
02	*	Roystonea regia	Royal Palm	14"	35'	16'	Y	FAIR; FDOT ROW		Х		
03	*	Roystonea regia	Royal Palm	17"	35'	16'	Υ	FAIR; FDOT ROW		Х		
04	*	Roystonea regia	Royal Palm	16"	33'	18'	Y	FAIR; FDOT ROW		Х		
05	•	Conocarpus erectus	Green Buttonwood	48"	28'	40'	Υ	POOR; FDOT ROW		Х		
06	•	Schinus terebinthifolius	Brazilian Pepper	16"	35'	25'	N	GOOD		Х		INVASIVE
07	·	Swietenia mahagoni	Mahogany	9.5"	35'	12'	Y	FAIR		х		
08	•	Swietenia mahagoni	Mahogany	10.5"	18'	8'	Υ	POOR		Х		
09	•	Swietenia mahagoni	Mahogany	14.5"	40'	15'	Υ	POOR		Х		
10	*	Sabal palmetto	Sabal Palm	13"	30'	12'	Υ	GOOD		х		
11		Wodyetia bifurcata	Foxtail Palm	8.5"	20'	15'	N	POOR		х		

## TOTAL TREES AND PALMS TO BE REMOVED

**TREES** 109" DBH

**PALMS** 

SEC. 46-61. - TREE REPLACEMENT

SMALL TREES: minimum of 2" DBH x 6' spread in canopy x 12' in height LARGE TREES: minimum of 4" DBH x 8' spread in canopy x 16' in height PALMS: minimum 12 feet overall height with a two-inch DBH

## PROPOSED TREES — SEE PLANTING PLANS

### STREET TREES

SMALL TREES: 8 8 Silver Buttonwoods\*

LARGE TREES: 7 7 Green Buttonwoods\*

#### **GROUND FLOOR**

SMALL TREES: 8

5 Simpson's stoppers\*, 2 Silver Buttonwoods\*, 1 White Tabebuia\* LARGE TREES: 4

2 Gumbo Limbo\*, 2 Satin Leaf\*

## **UPPER STRUCTURE**

SMALL TREES: 2

2 Simpson's Stoppers\*, LARGE TREES: 1

1 Water Chestnut

#### **TOTAL PROPOSED**

18 SMALL TREES + 12 LARGE TREES

\*Native trees

## **REQUIRED MITIGATION**

#### **MITIGATION FOR REMOVED TREES:**

40 SMALL TREES OR 20 LARGE TREES

#### TOTAL PROPOSED:

18 SMALL TREES + 12 LARGE TREES

#### SHORTFALL:

NONE



HPB FINAL SUBMITTAL 09 MARCH 2022

411

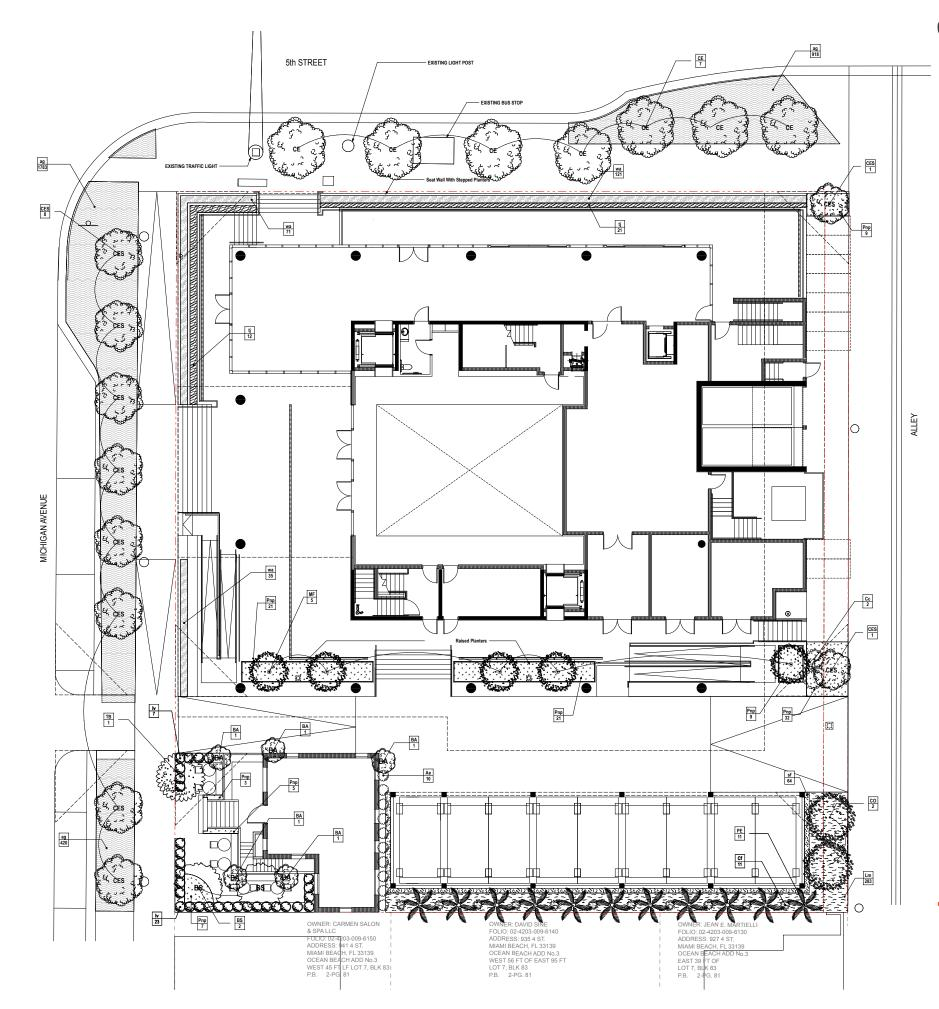
NOTE

REFER TO PLANTING FULL SCHEDULE AND LANDSCAPE LEGEND ON SHEET L1.7

ĺ	TREE SCHEDUL	E			
	Symbol	ID	Qty	Botanical Name	Common Name
	BS	BS	2	Bursera Simaruba	Gumbo Limbo
		CE	7	Conocarpus erectus	Green Buttonwood
	C SESTION OF THE PROPERTY OF T	CES	2	Conocarpus erectus 'Sericeus'	Silver Buttonwood
	CES ?	CES	8	Conocarpus erectus 'Sericeus'	Silver Buttonwood
	0	со	2	Chrysophyllum oliviforme	Satin Leaf
		MF	5	Myrcianthes fragrans	Simpson's Stopper
	X	PE	11	Ptychosperma elegans	Solitaire Palm
		ТВ	1	Tabebuia bahamensis	White Tabebuia

SHRUB SCHEDU	JLE			
Symbol	ID	Qty	Botanical Name	Common Name
	Ae	10	Ardisia escallonioides	Marlberry
C. S.	Cc 2 Cf 11		Capparis cynophallophora	Jamaica caper
W. 33			Cordyline fruticosa	Ti Plant
	lv	30	Ilex vomitoria 'nana'	Dwarf Yaupon Holly
11,11,1	Lm	100	Liriope muscari	Lily Turf
7	Pnp	283	Psychodria nervosa "Little Psycho"	Dwarf Wild Coffee
	wa	3	Wrightia antidysenterica	Asian Snow

GROUNDCOVER	R & VINE S	CHEDUL	.E			
Symbol	ID	QTY	Botanical Name	Common Name		
(BA)	ВА	3	Bougainvillea arborea	Vine Bougainvillea		
1,1,6	Lm	170	Liriope muscari	Lily Turf		
	ag	5361	Arachis glabrata	Golden Ornamental Peanut		
	sf	60 Stephanotis floribunda		Bridal Bouquet		
	tj	60	Trachelospermum jasminoides	Confederate Jasmine		



CUBE 3

CUBE 3, LLC 111 SW 3rd Street, Floor 4 Miami, Florida 33133 License No. L18000278579

Jonathan W. Cardello, AIA

FL License No. AR93391

411 Michigan Avenue Miami Beach, Florida

Site Planting Plan Scale: 1" = 20'-0"



HPB FINAL SUBMITTAL 09 MARCH 2022

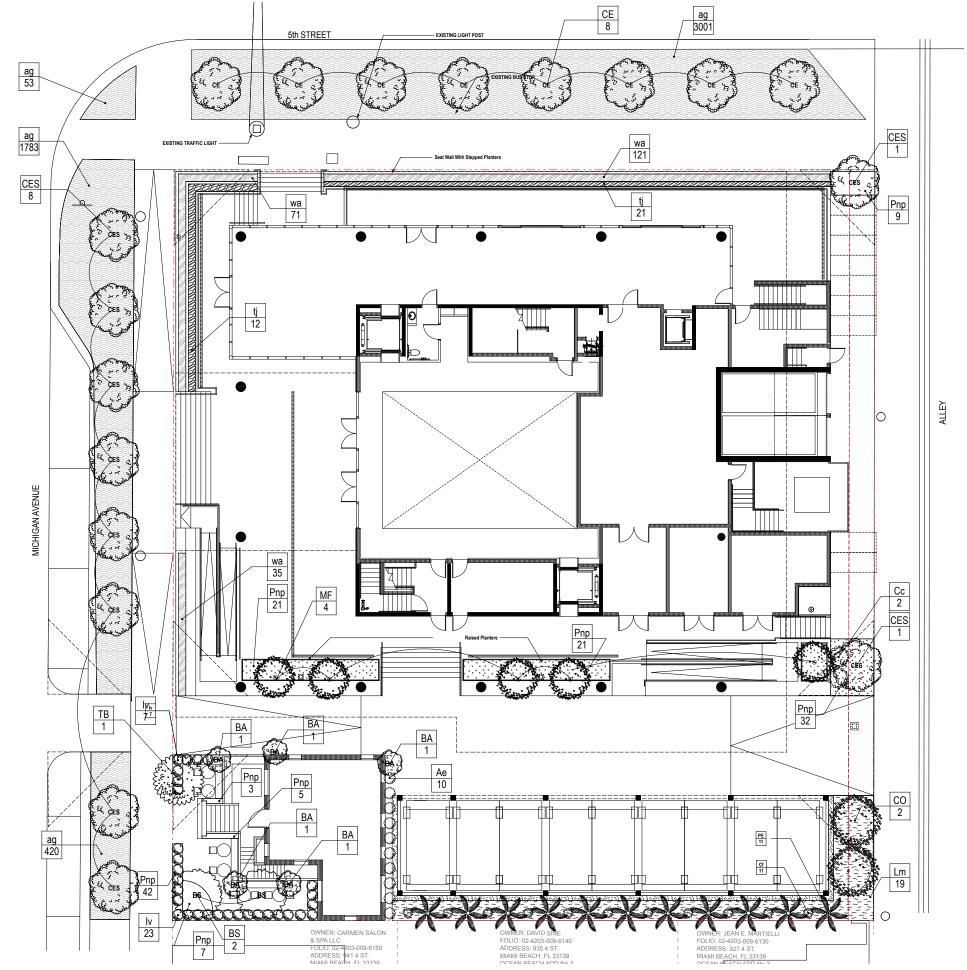
L1.6

# NOTE REFER TO PLANTING FULL SCHEDULE AND LANDSCAPE LEGEND ON SHEET L1.7

REE SCHEDULE									
Symbol ID		Qty	Botanical Name	Common Name					
Se BS	BS	2	Bursera Simaruba	Gumbo Limbo					
	CE	8	Conocarpus erectus	Green Buttonwood					
CES	CES	2	Conocarpus erectus 'Sericeus'	Silver Buttonwood					
CES OF THE PROPERTY OF THE PRO	CES	8	Conocarpus erectus 'Sericeus'	Silver Buttonwood					
0	со	2	Chrysophyllum oliviforme	Satin Leaf					
	MF	5	Myrcianthes fragrans	Simpson's Stopper					
X	PE	11	Ptychosperma elegans	Solitaire Palm					
	ТВ	1	Tabebuia bahamensis	White Tabebuia					

SHRUB SCHEDULE									
Symbol	ID	Qty	Botanical Name	Common Name					
£(	Ae	10	Ardisia escallonioides	Marlberry					
	Сс	2	Capparis cynophallophora	Jamaica caper					
2007 2007 2007	Cf 11		Cordyline fruticosa	Ti Plant					
	lv	30	llex vomitoria 'nana'	Dwarf Yaupon Holly Lily Turf					
1,00	Lm	1	Liriope muscari						
7 A A A A A A A A A A A A A A A A A A A	Pnp	8	Psychodria nervosa "Little Psycho"	Dwarf Wild Coffee					
(1) 1-1-1-1 1-1-1-1 1-1-1-1 1-1-1-1	wa	3	Wrightia antidysenterica	Asian Snow					

GROUNDCOVER	2 & VINE S	CHEDUI	F	
Symbol	ID	QTY	Botanical Name	Common Name
BA	ВА	3	Bougainvillea arborea	Vine Bougainvillea
1,1,1	Lm	7,443	Liriope muscari	Lily Turf
	ag	5361	Arachis glabrata	Golden Ornamental Peanut
	sf	60	Stephanotis floribunda	Bridal Bouquet
	tj	60	Trachelospermum jasminoides	Confederate Jasmine



CUBE 3

CUBE 3, LLC 111 SW 3rd Street, Floor 4 Miami, Florida 33133 License No. L18000278579

Jonathan W. Cardello, AIA

FL License No. AR93391

411 Michigan Avenue Miami Beach, Florida

Site Planting Plan Scale: 1" = 20'-0"

HPB FINAL SUBMITTAL 09 MARCH 2022

L1.6a

COPYRIGHT (C) 2020 CUBE 3, LLC, ALL RIGHTS RESERVED

LA	NDSCAPE LEGEND		
	CITY OF MIAMI BEACH		
	LANDSCAPE LEGEND		
	INFORMATION REQUIRED TO BE PERMANENTLY AFFIXED TO PLANS		
	Zoning District C-PS2 Lot Area 21,000 Acres	s0.48	
		REQUIRED/	
	OPEN SPACE	ALLOWED	PROVIDED
A.	Square feet of required Open Space as indicated on site plan: Lot Area = $\underline{21,000}$ s.f.x $\underline{\qquad}$ % = $\underline{\qquad}$ s.f.		
В.	Square feet of parking lot open space required as indicated on site plan:		
	Number of parking spaces x 10 s.f. parking space =		
C.	Total square feet of landscaped open space required: A+B=		
	LAWN AREA CALCULATION		
	Square feet of landscaped open space required		
B.	Maximum lawn area (sod) permitted= $20 \% \times 21,000$ s.f.	4,200	0
	TREES		
A.	Number of trees required per lot or net lot acre, less existing number of		
	trees meeting minimum requirements=	40	40
_	0.48 trees x 22 net lot acres - number of existing trees=	10	12
	% Natives required: Number of trees provided x 30% = % Low maintenance / drought and salt tolerant required:	4	11
C.	Number of trees provided x 50%=	6	12
D.	Street Trees (maximum average spacing of 20' o.c.)	15	45
_	linear feet along street divided by 20'=	15	15
Ŀ.	Street tree species allowed directly beneath power lines: (maximum average spacing of 20' o.c.):		
	N/A linear feet along street divided by 20'=	NI/A	NI/A
	initial feet along street divided by 20 =	N/A	N/A
	<u>SHRUBS</u>		
A.	Number of shrubs required: Sum of lot and street trees required x 12=	300	282
В.	% Native shrubs required: Number of shrubs provided x 50%=	113	55
	LARCE CURING OR CMALL TREES		
A.	LARGE SHRUBS OR SMALL TREES  Number of large shrubs or small trees required: Number of required shrubs		
	x 10%=	30	25
B.	% Native large shrubs or small trees required: Number of large shrubs or small trees provided x 50%=	15	22
	Similar crees provided x 50/0-	10	

#### NOTE:

4 Additional trees on structure (1 Pachira aquatica, 2 Simpson's Stoppers)

1737 Additional shrubs on Roof (1737 Clusia Nana)

**58 Additional large shrubs on Roof** (58 Bougainvillea)

				Ground L	evel Tree Sc	hedule			
Symbol ID Qty Botanical Name		Botanical Name	Common Name	Cal	Height	Spread	Native	Remarks	
BS BS	BS	2	Bursera Simaruba	Gumbo Limbo	4" min	16' min	10'	Υ	Florida Fancy; Field Grown, 5'CT, Red Peeling Trunk. Lot Tree
	CE	7	Conocarpus erectus	Green Buttonwood	6"-8" min	24' OA	12'	Y	8' CT, FL#1, Single Leader. Field Grown or Collected. Matching heights. Street Trees
CES	CES	2	Conocarpus erectus 'Sericeus'	Silver Buttonwood	9" min	14' min	8'	Υ	4' CT, Florida Fancy, Multi- stemmed; Lot Tree
CES 23	CES	8	Conocarpus erectus 'Sericeus'	Silver Buttonwood	12" min	16' OA	10'	Y	4' CT, Florida Fancy, Multi- stemmed 3-4" per stem. Field Grown or Collected. Matching heights. Street Trees
	со	2	Chrysophyllum oliviforme	Satin Leaf	4" Min	16' min	20'	Υ	5' CT, Florida Fancy, Single Leader, Field Grown. Lot Tree
	MF	5	Myrcianthes fragrans	Simpson's Stopper	N/A	12' min	8'	Υ	5' CT, Florida Fancy, Multi- stemmed; Lot Trees
	PE	11	Ptychosperma elegans	Solitaire Palm		Staggered: 8', 12', 16'			
	ТВ	1	Tabebuia bahamensis	White Tabebuia	2" Min	10' min	10'	Υ	4' CT; Florida Fancy; Multi- stemmed; Lot Trees

	Ground Level Shrub Schedule										
Symbol ID Qty Botanical Name		Common Name	Size	Height	Spread	Spacing	Native	Remarks			
£	Ae 10 Ardisia escallonioides Marlberry		Marlberry	3 gal	2'	2'	See Plan	Υ	Shrub		
	Сс	7	Capparis cynophallophora	Jamaica caper	15 gal	4'	4'	See Plan	Υ	Large Shrub	
W. W	Cf	11	Cordyline fruticosa	Ti Plant	5g	3'	2'				
	lv	30	Ilex vomitoria 'nana'	Dwarf Yaupon Holly	7 gal	2'	2'	30" OC	Υ	Shrub	
1,1,1	Lm	1	Liriope muscari	Lily Turf	1 gal	12"	12"	18"	2	Shrub	
Psychodria nervosa "Little Psycho"		Dwarf Wild Coffee	3 gal	24"	24"	24"	Υ	Shrub			
	wa	227	Wrightia antidysenterica	Asian Snow	3 gal			10"	N	Lower Terrace	

	Ground Level Groundcover & Vine Schedule													
Symbol ID QTY Botanical Name Common Name Size Height Spread Spacing Native Area (sf) Remarks														
BA	BA	3	Bougainvillea arborea	Vine Bougainvillea		8'-10'			N	0	Purple, Trained to Wood Trellis			
1,1,1	Lm	170	Liriope muscari	Lily Turf	1 gal	12"	12"	18"	2	553	Shrub			
	ag	5361	Arachis glabrata	Golden Ornamental Peanut	1 gal			10"	N	1,874	Sidewalk improvements			
	sf	60	Stephanotis floribunda	Bridal Bouquet	3 gal			5'	Υ	129	Twining Vine			
	tj	60	Trachelospermum jasminoides	Confederate Jasmine	3 gal			5'	Υ	182	Twining Vine			



CUBE 3, LLC 111 SW 3rd Street, Floor 4 Miami, Florida 33133 License No. L18000278579

Jonathan W. Cardello, AIA

FL License No. AR93391

411 Michigan Avenue Miami Beach, Florida

Site Planting Schedule



HPB FINAL SUBMITTAL 09 MARCH 2022

L1.7

CUBE 3, LLC 111 SW 3rd Street, Floor 4 Miami, Florida 33133 License No. L18000278579

Jonathan W. Cardello, AIA

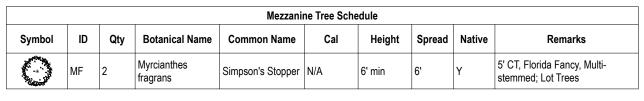
FL License No. AR93391

411 Michigan Avenue Miami Beach, Florida

Mezzanine & Parking Roof Planting Plan Scale: 1" = 20'-0"

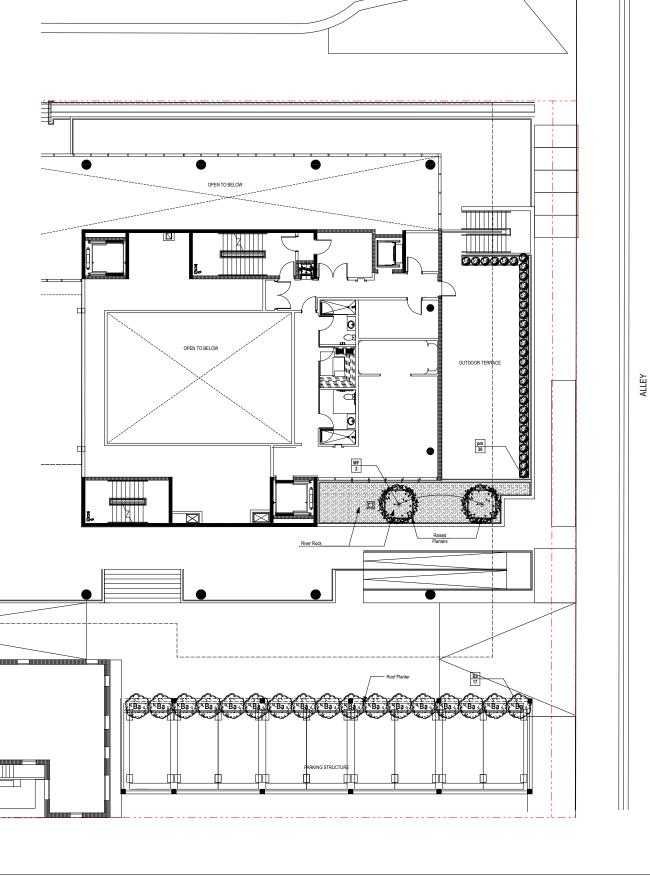
HPB FINAL SUBMITTAL 09 MARCH 2022

L1.8



	Mezzanine Shrub Schedule											
Symbol	ID	Qty	Botanical Name	Common Name	Size	Height	Spread	Spacing	Native	Remarks		
Bay	Ва	17	Bougainvillea arborea	Vine Bougainvillea	25gal	8'-10'	3'		IN	Purple, Trained to Wood Trellis		

	Mezzanine Groundcover & Vine Schedule											
Symbol	ID	QTY	Botanical Name	Common Name	Size	Height	Spread	Spacing	Native	Area (sf)	Remarks	
	pm	30	Podocarpus macrophyllus 'Pringles'	Dwarf Podocarpus - 'Pringles'	3gal			24"	N	0	Hedge in Freestanding Planters	

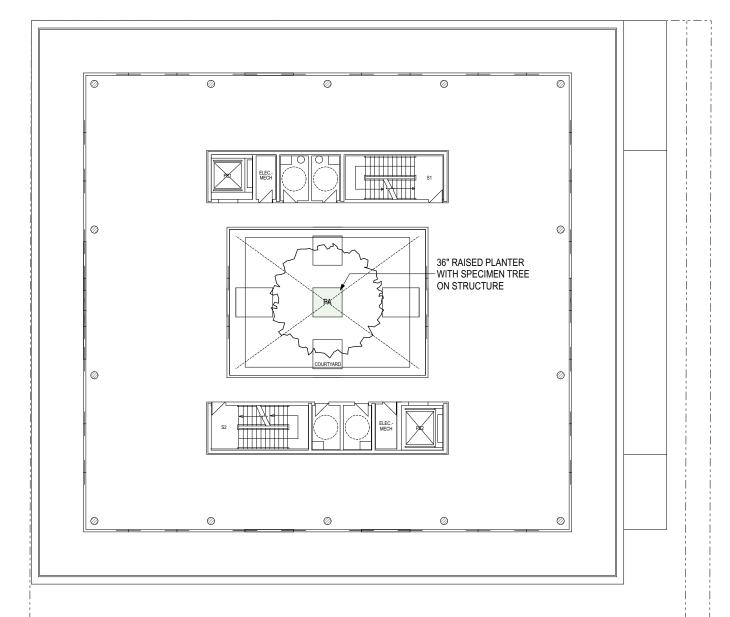


5th STREET

MEZZANINE PLANTING PLAN SCALE: 1" = 20'

> COPYRIGHT (C) 2020 CUBE 3, LLC, ALL RIGHTS RESERVED

	Atrium Tree Schedule											
Symbol	ID	Qty	Botanical Name	Common Name	Cal	Height	Spread	Native	Remarks			
-	PA	1	Pachira aquatica	Water Chestnut	6"	18'	10'	N	Collected specimen			



CUBE 3, LLC 111 SW 3rd Street, Floor 4 Miami, Florida 33133 License No. L18000278579

Jonathan W. Cardello, AIA

FL License No. AR93391

411 Michigan Avenue Miami Beach, Florida

Atrium Planting Plan Scale: 1" = 20'-0"



HPB FINAL SUBMITTAL 09 MARCH 2022

L1.9

COPYRIGHT (C) 2020 CUBE 3,
LLC, ALL RIGHTS RESERVED

CUBE 3	
CUBE 3, LLC	

CUBE 3, LLC 111 SW 3rd Street, Floor 4 Miami, Florida 33133 License No. L18000278579

Jonathan W. Cardello, AIA

FL License No. AR93391

411 Michigan Avenue Miami Beach, Florida

Roof Planting Plan Scale: 1" = 20'-0"



HPB FINAL SUBMITTAL 09 MARCH 2022

L1.10

COPYRIGHT (C) 2020 CUBE 3, LLC, ALL RIGHTS RESERVED

Roof Tree Schedule

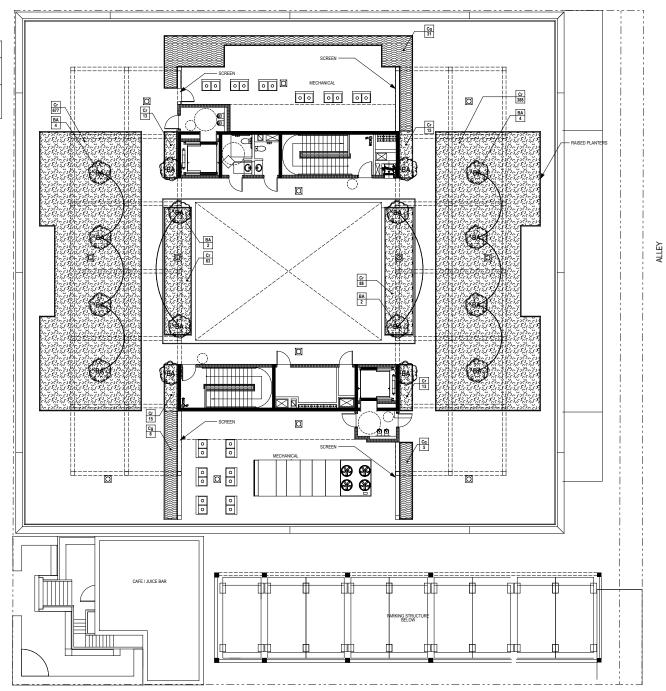
Symbol ID Qty Botanical Name Common Name Cal Height Spread Native Remarks

BA 16 Bougainvillea arborea Tree Bougainvillea 12'-14' N FL #1, Purple

	Roof Shrub Schedule											
Symbol	ID	Qty	Botanical Name	Common Name	Size	Height	Spread	Spacing	Native	Remarks		
	Cg	42	Clusia guttifera	Small Leaf Clusia	15g	5'	5'	3'	N	FL #1		

	Roof Groundcover Schedule											
Symbol	ID	QTY	Botanical Name	Common Name	Size	Height	Spread	Spacing	Native	Area (sf)	Remarks	
5,550 5,550 5,550	Cr	1,597	Clusia rosea 'nana'	Dwarf Pitch Apple	3g	18"	12"	18"	N	3,113	FL#1	

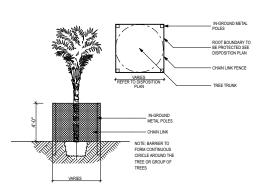
MICHIGAN AVENUE



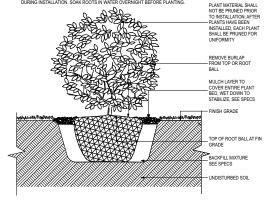
HPB FINAL SUBMITTAL 09 MARCH 2022

HIN BRANCHES AS REQUIRED BY BLACK FABRIC TIES, TIE SECURELY MIN. 2"X2" X 6" P.T. WOOD STAKES MIN. 3 PER TREE REMOVE BURLAP FROM TOP OF ROOT NDISTURBED SOIL

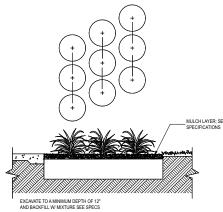
SMALL TREE GUYING DETAIL NOT TO SCALE



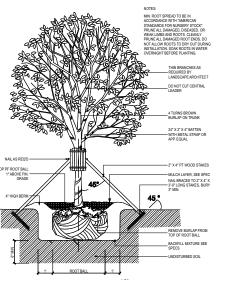
Tree Protection Detail NOT TO SCALE




SHRUB DETAIL 5 NOT TO SCALE



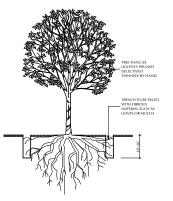
**GROUNDR SPACING DETAIL** NOT TO SCALE



LARGE TREE STAKE DETAIL NOT TO SCALE



TREE TRANSPLANTING DETAIL 2 NOT TO SCALE



**ROOT PRUNING DETAIL** NOT TO SCALE

- 2. All root balls shall conform to the size standards set forth in "American Standards for Nursery Stock".
- 3. All plant material shall be protected during transport and delivery to final location with shade cloth or other acceptable means of windburn prevention.
- 4. All trees must be guyed or staked as shown in the details.

PLANTING SPECIFICATIONS

5. Installation- All plant material shall be installed in a sound, workman- like manner and according to accepted good planting and tree relocation procedures with the quality of plant materials as hereinafter described. All elements of landscaping shall be installed so as to meet all applicable ordinances and code requirements.

1. The Contractor is responsible for maintaining, all planting areas (including watering, spraying, mulching, mowing, fertilizing, etc.) until the job is accepted, in full, by the Owner and/or Landscape

- 6. There shall be no chains or cables used on trees or palms. Handle with two inch (2") minimum width nylon straps or equal
- 7. Contractor shall assure drainage and percolation of all planting pits prior to installation of plant material. Contractor shall fill all tree pits with water before planting to assure that proper drainage and percolation is available. Correct if required to assure percolation. Contractor is responsible for replacement of all plants lost due to inadequate drain- age conditions.
- 8. Contractor to request final acceptance of project in writing. If all work is satisfactory and complete in accordance with conditions of contract documents, then the Owner and the Landscape Architect shall declare the project substantially complete.
- 9. Contractor to replace rejected plant material within one (1) week of written notice.
- 10. Contractor shall mulch all plant material throughout and completely to a three inch (3") depth of loose, weed free, sterilized Melaleuca mulch.
- 11. Plant Material which is not installed at the direction of the landscape architect or owner will become the property of the contractor unless it becomes relocated on site. The Contractor shall provide the owner a credit for any plant material not installed on the site.

#### SOIL PREPARATION AND SOIL MIX

- 1. All shrub beds shall be provided with a minimum 30" depth of approved planting soil if existing soil is not acceptable to the Landscape Architect. Shrub beds shall be excavated to 30" depth and soil replaced as specified. Acceptable soil composition shall be 70% sand, 30% organic content with an overall pH range between 6.5 and 7.5.
- 2. Apply Roundup (manufactured by Monsanto Corp. or equal.) according to manufacturer's rate and specification within limits of all areas to be planted. Protect existing plants to remain from overspray or spray within root zone. Contractor to ensure total weed eradication from all areas to be planted.
- 3. Before replacing topsoil, rake subsoil surface clear of stones (1" diameter and larger), debris, rubbish, and remaining roots from removed plant material.
- 4. Scarify subsoil to a depth of six inches (6").
- 5. Contractor to apply "Surflan" or equal, or approved pre-emergent herbicide in accordance with manufacturer's rate and specifications.
- 6. Planting Soil Mixtures:

All plant material on grade with the exception of palms and beach material, shall be planted with the following soil mix:

Planting Soil Mixture A:

#### a.) Weed free soil and consist of

70% clean silica sand.

30% everglades muck, and

- b.) There must be a slight acidic reaction to the soil with no excess calcium or carbonate.
- c.) Soil shall be delivered in a loose friable condition

#### All palms + beach material on grade shall be planted with the following: Planting Soil Mixture B:

a.) 80% clean sillca sand

b.) 20% everglades mack

All elevated planting areas on structure shall be planted with the following unless otherwise approved by L.A Planting Soil Mixture C:

Mix specifically designed to meet project requirements based on climatic region and plant requirements

- a.) Coarse Stalite, 3/8" Expanded Slate 50%
- b.) Fine Stalite Expanded Slate 10%
- c.) USGA Root Zone Sand 25%
- d.) Approved Compost 15%
- 7. Topsoil shall be natural, fertile, agricultural soil capable of sustaining vigorous plant growth. It shall be of uniform composition throughout, with admixture of subsoil. It shall be free of stones, lumps, live plants an their roots, sticks, and other extraneous matter. Spread topsoil mixture to minimum depth of three inches (3") throughout all lawn areas .
- 8. Remove all rocks and other objects over one inches (1") in diameter.
- 9. Smooth all soil mixture to five inches (5") below top of surrounding pavement edges. This allows room for 3" of mulch and 2" clear space below top of pavement.
- 10. Smooth topsoil mixture to two inches (2") below finish grade in areas to be sodded.
- 11. Topsoil shall not be extremely acid or alkaline, nor contain toxic substances which may be harmful to plant growth. The topsoil pH shall be in the range of pH 6.5 to 7.5. If necessary, the Contractor shall apply the appropriate soil amendments adjusting soil pH to assure a pH range of 6.5 to 7.5.
- 12. Finish grade all topsoil areas to a smooth, even surface, assuring positive drainage away from the structures and eliminate any low areas which may collect water.
- 13. Contractor shall assure percolation and drainage of all planting pits prior to planting. Contractor will be responsible for all plants lost due to the lack of percolation.
- 14. Contractor to remove debris and excess material daily from job site. Contractor shall remove all staking of trees and palms after twelve (12) months of substantial completion.

- 1. Mulch shall be shredded Florimulch (100% Melaleuca mulch). Planting areas not covered by lawn grass/sod shall be mulched to a minimum depth of 3", in order to present a finished appearance.
- 2. Any other mulch must be must be submitted to and approved.

