HISTORIC RESOURCES REPORT

SORRENTO VILLAS

7510 Harding Avenue Miami Beach, Florida



Postcard of Sorrento Villas, c. 1960. (Private Postcard Collection)

Prepared For:

7510 Harding Ave LLC 1162 NE 91st Street Miami, Florida 33138

Compiled By: Heritage Architectural Associates 4300 Biscayne Boulevard, Suite 203 Miami, Florida 33137 www.heritagearchitectural.com

April 1, 2021

TABLE OF CONTENTS

INTRODUCTION	3
SORRENTO VILLAS	4
NEIGHBORHOOD CONTEXT	5
Neighborhood Description	8
HISTORY OF SORRENTO VILLAS	9
Manfred Mancusi-Ungaro	11
DESCRIPTION OF SORRENTO VILLAS	17
Site	17
Building	19
BIBLIOGRAPHY	23

APPENDICES

- A PERMIT CARDS
- **B MICROFILMED ORIGINAL DRAWINGS**
- C SITE SURVEY REPORT
- D FLORIDA SITE MASTER FILE



Sorrento Villas Office, 1969. (Office of the Property Appraiser, Miami-Dade County)

INTRODUCTION

The Miami Beach Historic Preservation Board (HPB) is being asked to approve an application for a Certificate of Appropriateness for proposed work at Sorrento Villas, located at 7510 Harding Avenue, Miami Beach. Sorrento Villas is a contributing resource in the locally-designated North Shore Historic District. Therefore, the project is subject to review by the HPB. The building is also a contributing resource in the National Register-listed North Shore Historic District.

Heritage Architectural Associates (HAA) has been commissioned by 7510 Harding Ave LLC, the owner of the Sorrento Villas (the Owner), to provide an Historic Resources Report to be included in the Certificate of Appropriateness submission packet, per the requirements of the Miami Beach Historic Preservation Ordinance.

The Owner provided some documentation regarding the building's history to HAA at the onset of the project. To prepare the report, HAA conducted research with sources that included books, magazines, newspapers and on-line resources. Additionally, on-site photography was conducted to document the building and its environs as they currently exist. This information has been compiled in the report, which includes a description of the historic context of the neighborhood, the history of the Sorrento Villas, a biography of the architect and a current description of the property. The text is supplemented by numerous historic and contemporary images.

This work was overseen by Steven G. Avdakov, R.A., principal of HAA. The report was written and compiled by Deborah Griffin of HAA. Unless otherwise specified, all photographs were taken by Gordon B. Loader of HAA.



Fig. 1. Sorrento Villas, 1974. (Office of the Property Appraiser, Miami-Dade County)

SORRENTO VILLAS

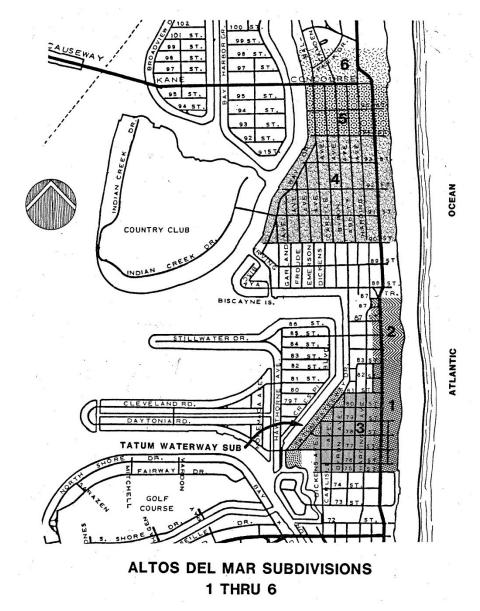


Fig. 2. Sorrento Villas, 7510 Harding Avenue, Miami Beach, March 2021.

Name:	SORRENTO VILLAS
Address:	7510 Harding Avenue
Date of Construction:	1952
Architect:	Manfred Mancusi-Ungaro
Architectural Style:	Miami Modern (MiMo)
Historic Status:	Contributing
Historic Districts:	North Shore Historic District (National Register 2009) North Shore Historic District (Local 2018)

NEIGHBORHOOD CONTEXT

Between 1875 and 1885, the United States Life-Saving Service (which later became the U.S. Coast Guard) constructed eleven houses of refuge along the Florida Coast. The purpose of the houses was to provide shelter and supplies to shipwrecked mariners. The Biscayne House of Refuge was located near presentday 72nd Street, a few blocks south of the subject property. The Tatum brothers– Johnson, Bethel and Smiley – were developers who filed plats for large subdivisions in many parts of Dade County. In 1917, they incorporated Tatum's Ocean Park Company to develop land in North Beach. In 1919, they filed a plat for the Altos Del Mar Subdivision in the North Beach area. Within the next six years, they platted Altos Del Mar Subdivision #2 (1919), Subdivision #3 (1923), Subdivision #4 (1925), Subdivision #5 (1923), and Subdivision #6 (1924). (Fig. 3) The North Beach area was added to the City of Miami Beach in 1924.





Although land sales (and resales) were brisk in Altos Del Mar, very few buildings were constructed, possibly due to the remote location. Although the plat for Altos Del Mar Addition #1 was filed in 1919, the first house was not completed until 1925. The 1926 opening of the Deauville Hotel and Casino at Collins Avenue and 67th Street promised to bring people to this somewhat remote area. However, that possibility was quashed by the devasting hurricane that struck Miami and severely damaged the hotel in September 1926. The hurricane and subsequent real estate crash further contributed to lack of development of the North Beach area. However, in the mid- to late-1930s, several smaller hotels were constructed along the beach and along Collins and Harding Avenues.

Sorrento Villas is located on the southern border of Altos Del Mar Subdivision #3, which is roughly bounded by 75th Street, 81st Street, the Tatum Waterway and the alley east of Harding Avenue. Before World War II, the area was sparsely developed. According to the 1935 Miami Beach Plat Book, only seven blocks (out of thirty) in the Addition had some kind of construction. The adjacent areas were also sparsely developed, even along the beach. Although there was an increased level of construction in the late 1930s, it was not until after World War II that the area began to experience extensive development. The aerial photo below shows that the area between 73rd to 78th Streets was fairly well built out by 1952, just before the construction of Sorrento Villas. (Fig. 4)



Fig. 4. Aerial photo of North Beach between 73rd and 78th Streets, Flight 5H, March 16, 1952. (University of Florida Digital Collections)

Future location of Sorrento Villas, 7510 Harding Avenue Although North Beach was originally envisioned as a neighborhood of single-family residences,

construction of apartment buildings began in the mid-1930s. After the war, development exploded in North Beach, and apartment buildings represented a large percentage of new construction. The garden apartment building was the most common type of multi-family residence on the blocks away from the beach. Many of these buildings, including Sorrento Villas, served as a combination apartment / motel and offered rooms by the week, month or season. The Lancaster Apartments (1951), located next door to Sorrento Villas at 335 75th Street, also offered weekly and longer rentals. (Fig. 5)



Fig. 5. Lancaster Apartments, 335 75th Street, adjacent Sorrento Villas, March 2021.

Other mid-century garden apartments are located in the immediate vicinity of Sorrento Villas. They include a two-story complex at 350 75th Street that was constructed in 1955 (Fig. 6) and a one-story complex at 7610-20 Harding Avenue that was constructed in 1952. (Fig. 7)



Fig. 6. Two-story garden apartment complex at 350 75th Street, March 2021.

Fig. 7. One-story garden apartment complex at 7610-20 Harding Avenue, March 2021.

Since most of North Beach was developed in the post-World War II era, the majority of resources were designed in what has since become known as Miami Modern (MiMo), which is a Modern style adapted to the local climate. MiMo has its roots in the Bauhaus Movement of the 1930s and the International Style that developed from it. However, rather than shunning details, the MiMo style embraces exuberant detailing. Features of the MiMo style include asymmetry, sweeping curves, floating staircases, boxed windows, cantilevers, catwalks, bright colors, geometric cutouts, pylons, and the use of marine imagery.

Much of the area in the neighborhood of Sorrento Villas is included in the North Beach Historic District, which was listed on the National Register of Historic Places in 2008 and was locally designated in 2019.

Neighborhood Description

Sorrento Villas is located on the northwest corner of the intersection of 75th Street and Harding Avenue, one block west of Collins Avenue. North and south of 75th Street along Collins Avenue are generally low scale commercial and public buildings along with some currently open land. The area north of 76th Street features several taller residential buildings.

The immediate area around Sorrento Villas a generally cohesive assemblage of one- and two-story residential housing that dates from the mid-20th century. (Fig. 98-12) An exception is the four-story building at 7440 Harding Avenue (1979), which is located directly across the street from Sorrento Villas. (Fig. 8)



Fig. 8. South side of 75th Street looking west from Harding Avenue, March 2021.



Fig. 10. South side of 75th Street looking east from Harding Avenue, March 2021.



Fig. 12. East side of Harding Avenue looking north from 75th Street, March 2021.



Fig. 9. North side of 75th Street looking west from Harding Avenue, March 2021.



Fig. 11. West side of Harding Avenue looking north from 75th Street, March 2021.



Fig. 13. West side of Harding Avenue looking south from 76th Street, March 2021.

HISTORY OF SORRENTO VILLAS

In January 1952, Sorrento Villas, Inc. was granted permits for the construction of a two-story apartment building at 7510 Harding Avenue, Miami Beach. Sorrento Villas, Inc. was incorporated in February 1950. The building was designed by architect Manfred Mancusi-Ungaro, and the engineer was Riley and Ross. Louis J. Biaggi was the general contractor.

The building was to contain one hotel room and 16 units, each with one bedroom and one bath. From the original plans, it appears that the building was to be U-shaped. Only eight units were constructed in the initial phase, each with one bedroom and two baths. It appears that the one-bedroom apartments may have been designed to allow for conversion to a studio apartment (with kitchen) and a hotel room, each with a bath. At some point, all of the original eight apartments were converted to studios and hotel rooms. A Certificate of Occupancy was issued on October 3, 1952. On October 2, the project was granted a variance to allow extension of two portions of the north balcony at the 2nd story. The neon pole sign was erected in 1955. In June of 1956, four additional one-bedroom units were permitted. Ungaro was the architect, and Riley was the engineer, but the contractor for this phase was County Construction Company. Also in 1956, the office was remodeled, and the stairs were enclosed.



Fig. 14. Sorrento Villas, 1956. (Office of the Property Appraiser, Miami-Dade County)

In 1953, Sorrento Villas was advertised as offering luxuriously furnished one-bedroom apartments, efficiencies and hotel rooms. The next year, the property offered motel rooms and low summer rates on apartments, but the size of the apartments was not specified. It may have been that all one-bedroom apartments had been converted by this time. In 1960, advertising offered apartments by the week, month or season. The roof was cleaned and coated in 1961, and the building was featured in newspaper advertising by White-Tite, Inc.

Sorrento Villas, Inc. was dissolved in May 1976, and the property was transferred to the company's only shareholder, Angelo Rocco. Rocco sold the property to James F. and Eleanor DeRogatis and Alphonse M. and Margaret E. DeRogatis in September 1976. The DeRogatises sold the property to Oscar and Margarita Toro in 1990, and they sold it to Leopold and Beatrice E. Dominguez in 1992. The Dominguezes sold the building to Triton Villas, Inc. in 1994, and Triton sold it to Juan C. and Diana A. Cabrera in 1999. The Cabreras held the property for over 20 years and sold it to the current owner in January 2021.

Other than maintenance items, there were no substantial changes to the appearance of the building between 1956 and 2006. (Fig. 15-18) The doors were replaced in 2006, and the windows were replaced c. 2010. New railings were installed c. 2019.



Fig. 15. Staircase at Sorrento Villas, date unknown. (Office of the Property Appraiser, Miami-Dade County)



Fig. 16. Walkway at 1st Level, 1969. (Office of the Property Appraiser, Miami-Dade County)



Fig. 17. Doors at northeast corner, 1969. (Office of the Property Appraiser, Miami-Dade County)



Fig. 18. Courtyard, 1969. (Office of the Property Appraiser, Miami-Dade County)

Manfred Mancusi-Ungaro



Fig. 19. Manfred Mancusi-Ungaro, date unknown. (Obituary)

Manfredi (Manfred) Mancusi-Ungaro (Fig. 19) was born in Sarno, Italy in 1888. Around 1900, he immigrated to the United States with his mother and siblings to join his father Edmund, who had immigrated in 1897. The family settled in Newark, New Jersey. Manfred became a naturalized citizen in 1911. He was in the Class of 1911 at the Columbia University School of Engineering.¹ He practiced as an architect and civil engineer in the Newark area until the early 1920s, when he relocated to Los Angeles, California. In the 1921 Los Angeles City Directory, he is listed as a civil engineer with Pac Ready-Cut Homes Company. By 1927, he had moved back to the Newark area. He moved to Miami in 1936 and remained a South Florida resident for the remainder of his life.

Mancusi-Ungaro, who was often known as Manfred M. Ungaro or M. M. Ungaro, established an architectural and engineering practice at 7927 NE 2nd Avenue in Miami. His early work consisted primarily of single family homes and duplexes with some commercial projects, including stores and offices. His earliest homes were in the Mediterranean style, which was typical of the time

and place. (Fig. 20) By the late 1930s, his work was beginning to reflect some modernist influences, with features such as corner windows and flat roofs. (Fig. 21) He had several commissions that included multiple residences. Ungaro was listed as an active member of the Florida Association of Architects in their April 1938 bulletin.




Fig. 20. 653 NE 73rd Street, Miami , 1937. (Miami News, 9/26/1937, p. 19)

Fig. 21. Duplex at NE 86th Street, Miami, 1941. (Miami News, 10/5/1941, p. 25)

During World War II, Ungaro served in the U.S. Army Corps of Engineers. By March 1945, he had been discharged by the Army and had resumed his architectural practice with an office in the Olympia Building at 174 E. Flagler Street, Miami.

Ungaro's architectural practice expanded greatly in the late 1940s. Although he designed some individual single-family residences, most of his work at this time was focused on apartment buildings (Fig. 22) and large housing developments. He designed several multi-family residences and a few single-family residences in the newly-formed community of Bay Harbor Islands. He was the architect for the 176-home Kent Estates development outside Miami Springs. Apartments in Miami, North Miami, Coral Gables,

¹ Ungaro's obituary stated that he was a graduate of Columbia University, but the University's alumni register states that he did not graduate.

Hollywood and Miami Beach were constructed from his designs. He also designed a few non-residential buildings, such as Carl's Food Center (Fig. 23) and the Italian-American Club. (Fig. 24) By this time, Ungaro had fully embraced Modernism, which was reflected is his use of flat or low-pitched roofs, boxed windows, wrap-around corner windows, prominent curved corners, slump brick, and large masonry piers.




Fig. 22. Rendering of apartment building at NE 1st Place, between 83rd and 84th Streets, Miami, 1949. (Miami Herald, 8/21/1949, p.57)



Fig. 23. Rendering of Carl's Food Center, 969 Normandy Drive, Miami Beach, 1949. (Miami Herald, 11/13/1949, p. 97)




Fig. 24. Rendering of the Italian-American Club, South Bayshore Drive and Aviation Avenue, Miami, 1949. (*Miami Herald, 7/12/1949, p. 40*)

Ungaro served as the architect for Green Oaks Homes, a North Miami development of 87 single-family homes and 43 duplexes built for and marketed to returning veterans. (Fig. 25Fig. 26)




Fig. 25. Rendering of a home in Green Oaks housing development, North Miami, 1948. (Miami News, 1/18/1948, p. 54)



Fig. 26. Newspaper advertisement for Green Oaks, 1948. (Miami Herald, 1/18/1948, p. 103)

During the 1950s, Ungaro designed many apartment buildings and motels, including the Harding Village Motel in Miami Beach (Fig. 28), Hirbess Apartments in Miami Beach (Fig. 30), and the Miami Heights Motel in Miami. (Fig. 31) He also designed some single family residences, such as a home on W. Broadview Drive in Bay Harbor Islands (Fig. 29) and some commercial buildings, including Woodrum's Furniture Store in Miami. (Fig. 27)



Fig. 27. Woodrum's Furniture Store, 7321 NE 2nd Avenue, Miami, 1950. (Miami Herald, 1/8/1950, p. 101)



Fig. 28. Harding Village Motel, 8500-40 Harding Avenue, Miami Beach, March 2021.




Fig. 29. Rendering of home on W Broadview Drive, Bay Harbor Islands, 1950. (Miami Herald, 11/12/1950, p. 69)



Fig. 30. Hirbess Apartments, 7344-7350 Byron Avenue, Miiami Beach, March 2021.




Fig. 31. Rendering of Miami Heights Motel, NW 79th Street and 34th Avenue, Miami, 1954. (Miami Herald, 10/24/1954, p. 85)

In 1956, Ungaro was the architect for the 119-unit Atchley Village development in Hollywood. The development featured low-priced 2- and 3-bedroom homes with carports. (Fig. 32)



Fig. 32. Newspaper advertisement for Atchley Village in Hollywood, 1956. (Miami News, May 6, 1956, p. 65)

In the mid-1950s, Ungaro moved his office to 7021 Biscayne Boulevard. His practice was listed in the 1958 City Directory as Manfred M. Ungaro & Associates, located at 4100 N. Miami Avenue. In the later 1950s, he designed the Assumption of the Blessed Virgin Mary Ukrainian Catholic Church, a wallpaper store, and numerous apartment buildings.

In the 1960s, Ungaro continued to focus on apartment buildings, and his designs were constructed in Miami, North Miami, Miami Beach, North Miami Beach, Coral Gables, Hialeah and Hollywood. He also had a commission for a non-human residence – a 52-stall horse barn at Tropical Park in Coral Gables. Additionally, he worked with Nuway Construction Company to produce the first all concrete house in Greater Miami in 1963. Ungaro retired from practice in 1971. He died in 1978, at the age of 89.

Manfred Mancusi-Ungaro was a prolific architect who designed single family homes, commercial buildings and religious buildings, but his main focus was on apartments and small motels. In the post-war period, he embraced Modernism and produced a number of buildings in the vernacular MiMo style. The postwar MiMo style is especially evident in the northern areas of Miami Beach. Approximately 16 of Ungaro's works are listed as contributing buildings in the North Shore and Normandy Isles Historic Districts. Although not as famous as some of his contemporaries, he was part of the group of architects who defined a new direction of design in the mid-20th century in South Florida.

DESCRIPTION OF SORRENTO VILLAS

Site

Sorrento Villas, located at 7510 Harding Avenue, is situated on the northwest corner of 75th Street and Harding Avenue in Miami Beach, Florida. (Fig. 33) Directly to the north and east of the site are mid-20th century two-story apartment buildings. A parking lot is situated directly to the east across Harding Avenue, and a four-story apartment building (1979) is located to the south across 75th Street.



Fig. 33. Tax parcel map showing Sorrento Villas property lines, 2021. (Miami-Dade County Property Appraiser)

The ell-shaped building has a small setback from the pedestrian sidewalk along Harding Avenue and is fronted by a curbed grass lawn with shrubs and two small palm trees. (Fig. 34) At 75th Street, the building has a small setback and is separated from the pedestrian sidewalk by a breeze-block wall. (Fig. 35) Within the ell formed by the two wings of the building is a courtyard with a concrete patio, a small grass lawn with shrubs and five parking slots that are accessed from 75th Street. (Fig. 36-Fig. 37)



Fig. 34. Curbed lawn at Harding Avenue facade, March 2021.



Fig. 35. Breeze-block wall at 75th street façade, March 2021.



Fig. 36. Patio and grass lawn at courtyard, March 2021.

A hedgerow runs along the property line on Harding Avenue and gently curves around the corner at 75th Street. An original neon pole sign is located on the grass lawn adjacent the hedge. (Fig. 38) A stuccoclad concrete block wall lines the eastern and northern borders of the property.



Fig. 37. Parking slots accessed from 75th Street, March 2021.



Fig. 38. Curved hedgerow and neon pole sign, March 2021.

Building

Sorrento Villas is a two-story ell-shaped building with a courtyard/parking area within the ell. The building is comprised of two blocks. A long block (1952) is oriented east-west and is situated near the northern border of the property (North Block). The east elevation of the block faces Harding Avenue. A shorter block (1956) is oriented north-south and is connected to the western end of the North Block. It is situated near the western border of the property (West Block). The south elevation of this block faces 75th Street.

The Modern-style building features overhanging upper walkways, (Fig. 39Fig. 40) overhanging roof eaves, (Fig. 41Fig. 42) and decorative stone veneer. (Fig. 39, Fig. 50) The hip-roofed building is constructed of concrete and clad with stucco. It retains most of its original materials, with the exception of the windows, doors and railings.



Fig. 39. Detail of overhanging upper walkway and stone veneer, March 2021.



Fig. 40. Detail of overhanging upper walkway, March 2021.



Fig. 41. Detail of overhanging eaves, March 2021.



Fig. 42. South elevation of North Block and east elevation of West Block, March 2021.

North Block – East Elevation (facing Harding Avenue)

The east elevation of the North Block faces Harding Avenue. (Fig. 43) The 1st Level features a cut corner at the southwest, which contains the entrance to the office. (Fig. 44) A built-in planter is situated next to the office door.





Fig. 43. East elevation of North Block, facing Harding Avenue, March 2021.

Fig. 44. Detail of entrance door, March 2021.

North Block – South Elevation (facing courtyard)

The south elevation faces the courtyard. (Fig. 45) Windows and doors are situated at both levels. Access to the 2^{nd} level is provided via a staircase at the eastern end of the elevation. (Fig. 46)



Fig. 45. South elevation of North Block, facing courtyard, March 2021.



Fig. 46. Detail of staircase at South elevation of North Block, March 2021.

West Block - East Elevation (facing courtyard)

The West Block, which faces the courtyard, is connected to the western end of the North Block. (Fig. 47) Windows and doors are located at both levels. A recessed connector between the blocks features a staircase to the 2nd level. (Fig. 48)



Fig. 47. East elevation of the West Block, facing courtyard, March 2021.



Fig. 48. Detail of staircase at West Block, March 2021.

West Block – South Elevation (facing 75th Street)

The south elevation of the West Block faces 75th Street and features stone detailing between the windows. (Fig. 49) There are no doors on this elevation.



Fig. 49. South elevation of the West Block, March 2021.



Fig. 50. Detail of stone around window openings, March 2021.

West Block – West Elevation

The west elevation features a set of stairs at the southern end that provide access to two apartments at the 2^{nd} level. (Fig. 51) The 1^{st} level at this elevation appears to be utilitarian. (Fig. 52)



Fig. 51. Detail of stairs to 2nd Level at west elevation of West Block, March 2021.



Fig. 52. Detail of utilitarian space at west elevation of West Block, March 2021.

North Block – North Elevation

The north elevation of the North Block has windows and doors at each level. (Fig. 53) A staircase is located at the eastern end of the elevation. (Fig. 54)



Fig. 53. North elevation of North Block, March 2021.



Fig. 54. Detail of stairs at north elevation of North Block, March 2021.

BIBLIOGRAPHY

- "Aerial photographs of Dade County Flight 5H (1952)." University of Florida Digital Collections Aerial Photography: Florida. n.d. https://ufdc.ufl.edu/UF00071738/00011/7j.
- Baca, Mandy. "Exploring vintage North Beach." *The New Tropic.* November 16, 2015. https://thenewtropic.com/north-beach-history/.
- Cabrera, Diana, and Juan Carlos Cabera, interview by Florencia P. Montecchiarini. Sorrento Villas (2021).
- "California, U.S., Voter Registrations, 1900-1968." *Ancestry.com.* 1922, 1924. https://www.ancestry.com/search/collections/61066/.
- City of Miami Beach Planning Department. "Altos Del Mar HIstoric Preservation District ." Designation Repot, 1987.
- "Columbia University Alumni Register." *Hathi Trust.* 1754-1931. https://catalog.hathitrust.org/Record/006257505.
- "County Recorder's Official Record Search Recording Book 14558, Page 1602." *Miami-Dade County Clerk of the Courts*. 1990. https://onlineservices.miamidadeclerk.com/officialrecords/StandardSearch.aspx.
- "County Recorder's Official Record Search Recording Book 15474, Page 1861." *Miami-Dade County Clerk of the Courts.* 1992. https://onlineservices.miamidadeclerk.com/officialrecords/StandardSearch.aspx.
- "County Recorder's Official Record Search Recording Book 16531, Page 2938." *Miami-Dade County Clerk of the Courts.* 1994. https://onlineservices.miamidadeclerk.com/officialrecords/StandardSearch.aspx.
- "County Recorder's Official Record Search Recording Book 18678, Page 2983." *Miami-Dade County Clerk of the Courts.* 1999. https://onlineservices.miamidadeclerk.com/officialrecords/StandardSearch.aspx.
- "County Recorder's Official Record Search Recording Book 32331, Page 1721." *Miami-Dade County Clerk of the Courts.* 2021. https://onlineservices.miamidadeclerk.com/officialrecords/StandardSearch.aspx.
- "County Recorder's Official Record Search Recording Book 9339, Page 2021." *Miami-Dade County Clerk* of the Courts. 1976. https://onlineservices.miamidadeclerk.com/officialrecords/StandardSearch.aspx.
- "County Recorder's Official Record Search Recording Book 9440, Page 996." *Miami-Dade County Clerk* of the Courts. 1976. https://onlineservices.miamidadeclerk.com/officialrecords/StandardSearch.aspx.

- "Florida Association of Architects Bulletin." *University of Florida Digital Collections*. April 1938. https://ufdc.ufl.edu/UF00004770/00018.
- "Folio: 02-3202-007-0790, 7510 Harding Avenue, Miami Beach." *Miami-Dade Property Appraiser*. n.d. https://www.miamidade.gov/Apps/PA/propertysearch/#/.

Fort Lauderdale News. "All Concrete House Makes Building News." August 17, 1963: 30.

Klepser, Carolyn. Lost Miami Beach. Charleston, SC: The History Press, 2014.

Leyden, Charlie. "Real E-stating It." Miami News, March 18, 1945: 30.

- Los Angeles, California. "U.S. City Directories, 1822-1995." *Ancestry.com.* 1921. https://www.ancestry.com/search/collections/2469/.
- Miami Beach, Florida. "U.S. City Directories, 1822-1995." *Ancestry.com*. 1955-1960. https://www.ancestry.com/search/collections/2469/.

Miami Herald. "104-Unit Apartments Project Begins." October 26, 1947: 89.

- Miami Herald. "12 Apartment Buildings Under Way." November 23, 1947: 102.
- Miami Herald. "A Racy Tidbit." October 22, 1961: 122.
- Miami Herald. "Artist's Aerial View of Sunset Gardens Rental Housing Project." March 21, 1948: 100.
- Miami Herald. "Contract Let for 66 Units." November 6, 1960: 130.
- Miami Herald. "Floridians agree..." August 28, 1964: 96.
- Miami Herald. "Green Oaks." January 18, 1948: 103.
- Miami Herald. "Hialeah Apartment." November 17, 1963: 159.
- Miami Herald. "Jerome Signs 22-Unit Deal." May 31, 1959: 124.
- Miami Herald. "Manfred Mancusi-Ungaro, 89 (obituary)." February 23, 1978: 62.
- Miami Herald. "Miami Heights Motel." October 24, 1954: 85.
- Miami Herald. "Nearing Completion." August 21, 1949: 57.
- Miami Herald. "New Home for Bennett Harmon." November 12, 1950: 69.
- Miami Herald. "New Shop Needs No Traffic Lights." November 4, 1956: 123.
- Miami Herald. "Permit Issued for 18 Units." February 9, 1964: 177.
- Miami Herald. "Presenting New Additions to the Miami Scene." November 13, 1949: 97.

Miami Herald. "Strong Apartment Trend in Broward." August 25, 1963: 152.

Miami Herald. "This is the New Woodrum's Furniture Building." January 8, 1950: 101.

Miami Herald. "Tropical Atmosphere...Italian American Club." July 12, 1949: 40.

- Miami Herald. "White-Tite's Active Management, Daily Inspection Assure Quality Coating." February 4, 1962: 143.
- Miami News. "Announcing Atchley Village in Hollywood Heights." May 6, 1956: 65.

Miami News. "Bay Harbor Islands Under Development." October 12, 1947: 32.

Miami News. "Builders Initiate \$1,557,500 Project." August 17, 1947: 36.

Miami News. "Kieley Will Build Beach Apartment." June 11, 1950: 40.

Miami News. "Meyers Doing 4 Buildings." June 19, 1955: 28.

Miami News. "N.E. Project Costs \$65,000." October 5, 1941: 25.

Mlami News. "This is a Drawing..Green Oaks Homes." January 18, 1958: 54.

Miami News. "Towers Will Erect 7-Unit Apartment." June 24, 1951: 39.

Miami News. "Ukranian Church To Be Dedicated." February 16, 1957: 4.

Miami News. "Ungaro Designs Three Buildings." July 29, 1951: 40.

Miami News. "Who Said You Had To Be A Millionaire? This One, \$7,000." September 26, 1937: 19.

Miami Springs Historical Society. "Miami Springs Kent Estates Development 1947-1956." *Facebook.* 2018. https://www.facebook.com/mspringshistory/posts/miami-springs-kent-estates-development-1947-1956kent-estates-was-a-60-acre-tract/2120781128162078/.

Miami, Florida. "U.S. City Directories, 1822-1995." *Ancestry.com.* 1937-1958. https://www.ancestry.com/search/collections/2469/.

"Microfilmed Drawings, Sorrento Villas." 1952.

Myers, Joyce, and Carl Shiver. "Normandy Isles Historic District." National Register Nomination, 2008.

Myers, Joyce, and W. Carl Shiver. "North Shore Historic District." National Register Nomination, 2009.

Nash, Eric P., and Randall C. Robinson, Jr. *MiMo Miami Modern Revealed*. San Francisco: Chronicle Books, 2004.

Newark, New Jersey. "U.S. City Directories, 1822-1995." *Ancestry.com.* 1915-1920, 1927-1935. https://www.ancestry.com/search/collections/2469/.

- "North Shore Historic District (National)." *Miami Beach Historic Districts.* n.d. https://www.ruskinarc.com/mdpl/NorthShore.
- Office of the Property Appraiser, Miami-Dade County. "Photographs of 7510 Harding Avenue, Miami Beach." various dates.
- Parry, Megan. "What Is 'Miami Modern' Architecture and Why is it Worth Saving?" *1st Dibs*. May 17, 2018. https://www.1stdibs.com/blogs/the-study/miami-modern-mimo-architecture/.

"Permit Card, Sorrento Villas." 1952.

"Private Postcard Collection of Deborah Griffin." n.d.

Real Estate Plat Book of the City of Miami Beach, Florida. G. M. Hopkins Co., 1935.

- "Sorrento Villas, Inc." *Florida Department of State, Division of Corporations.* 1950. http://search.sunbiz.org/Inquiry/CorporationSearch/ByName.
- "Tatum's Ocean Park Company." *Florida Department of State, Division of Corporations.* 1917. http://search.sunbiz.org/Inquiry/CorporationSearch/ByName.
- "United States Federal Census Miami Shores, Dade Co., Florida." *Ancestry.com.* 1940. https://www.ancestry.com/search/collections/2442/.
- "United States Federal Census Newark, Essex Co., New Jersey." *Ancestry.com.* 1910. https://www.ancestry.com/search/collections/7884/.
- "United States Federal Census Raritan, Somerset Co., New Jersey." *Ancestry.com.* 1920. https://www.ancestry.com/search/collections/6061/.
- "United States Federal Census Verona, Essex Co., New Jersey." *Ancestry.com.* 1930. https://www.ancestry.com/search/collections/6224/.
- University of Florida. "Florida's Single Family Housing at Mid-Twentieth Century (1945-1975)." *issuu.* 2019. https://issuu.com/uflhpp/docs/florida_s_single_family_housing.
- "World War I Draft Registration Cards." *Ancestry.com.* 1917-1918. https://www.ancestry.com/search/collections/6482/.

APPENDIX A

PERMIT CARDS SORRENTO VILLAS, MIAMI BEACH

Owner SORRENTO VILLAS, INC.		Permit No. 37854	Cost \$91,000
Lot 4 & 5 Block 12 Subdivision	onaltos del mar #3	Address 7510 Hardi	ng Avenue
General Contractor Louis J. Biaggi	27223	Bond No. 5255	
Architect M. M. Ungaro	ler I beer beer	Engineer Riley & Ros	S
Zoning Regulations: Use RE	Area 17	Lot Size 100 X 11216	(half of building buil at this time 10-3-52)
Building Size: Front 81*	Depth 971	Height 231	8 Stories 2 SEE OVER for
- Certificate of Occupancy No. 1876 (10-3-5	2) As per Zoning Variance_grant	ed Use APARTMENT - 16 Uni	Té one bedrm & 2 baths e
Type of Construction #3 CBS	Oct 2,1952 Foundation Spread F	ooting 12x30 Roof	Tile Date Jan. 16,1952
PLUMBING Contractor #33149 Miami P:	lumbing Co: OK 3/2		
	_	Temporary Water Closet	1
Water Closets 17	Swimming Pool Traps		Down Spouts
Lavatories 17.	Steam or Hot Water B	oilers	Wells
Bath Tubs 17 Showers	ROUGH APPROVAL	LR 4/4/52	
Urinals	FINAL APPROVAL		/22/52 LR
Sinks 8 & 1 slop sink			
Dish Washing Machine	GAS Contractor Gas Ranges	یہ Gas Fi	Date ylators
Laundry Trays Laundry Washing Machines	Gas Water Heaters	Gas Pr	essing Machine
Drinking Fountains	Gas Space Heaters Gas Refrigerators	Gas V	ents for Stove
Floor Drains	Gas Steam Tables	•	T -
Grease Traps Safe Wastes	Gas Broilers	GAS Rough APPROVAL GAS FINAL APPROVAL	and the second se
AIR CONDITIONING Contractor		OAS FINAL AFFROVAL	
SEPTIC TANK Contractor			Ň
OIL BURNER Contractor SPRINKLER Contractor			X
ELECTRICAL Contractor# 36368 Tri City	Elec. ^C o. Date	pril 14, 1952	and the second secon
	a	9	ri-City Electric: 4-1-1952
	^	prary Service #36295 Transformers	TT-OTO' HTOCOTCO H-T-T/DC
Receptacles 108 Refrigerators		Dutlets 1	
Fans		Change	APPROVAL "egimis: -18-52
Motors HEATERS Water Appliances	8	rs of Distributions 8	
Space 17(bath)	Violat	e -Equipment 1	FINAL APPROVAL By P. ^M eginniss Date 8-18-52
FIXTURES 102	ractor	Date	By P J
			By Dat
2M 11/48 M. B. T.		A	Itonations on Donaine Our

and the second

10/2/52-ZBA granted variance so as to permit extension of 2 portions of the N.balcony on the 2nd story of the existing apt.bldg.as shown on plans filed with Bd4, a distance of approx.l'beyond the limit prescribed by ordinance.

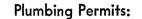
Building Permits: #1,9036	
- ····································	Claude Southern Corp: One Pole Sign \$475.00 Oct. 31, 1955
a state was the	ADDITION OF FOUR UNIT APARTMENTS consisting of Four - one bedroom, one bath
Bond #6196	apartments: 33' x 30' x 24' - two story: #3 CBS construction, spread footing
	Gand tile roof: M. M. Ungaro, architect: Riley, engineer: County Coxnstructi
C. Q. #3134 Sept.17,195 OK, Cox 8/30/1956 50856	Company, contractor § 22 000 June 20, 1956
	New 8" block wall, five feet high; Enclose stairwell and keystmone patio County Construction Co., contractor \$ 1 000 June 27, 1956
51279	REMODELING OFFICE - Enclose concrete stairs: County Construction Co., contracto
🛱 #58222 Aaron Goldman: 50' masc	mry fence 5' high at north property line- \$150- 1/6/59 6 450 Aug. 21, 1956
OK, Plaag 10/5/56 51551	INSTALL 4 - 15 ton Units and 2 - 1 ton Units Watson Tanner 3 1 600 9/18/36
Plumbing Permits: #381892	Paul Rhyne: 4 xwater closets, 4 lavatories, 4 bath tubs, 4 sinks, 1 laundry Cox tray June 21, 1956 OK -Final - 8/17/56 COX
Rougn UN = 0/29/50	Cox tray June 21, 1956 OK -Final - 8/17/56 COX
/	
Electrical Permits: #46037	Claude Southern Corp: four neon transformers October 31, 1955
Electrical Permits: #46037 OK, Meginniss 2/20/966665	Claude Southern Corp: four neon transformers October 31, 1955 Astor Electric: one switch outlet, 1 center of distribution, 1 sign outlet January 26, 1956
0K, Meginniss 2/20/9¢6665	Astor Electric: one switch outlet, 1 center of distribution, 1 sign outlet January 26, 1956 Jones Electric Service: connect one telephone booth June 4, 1956 Veterans Electric: 32 switch outlets, 25 receptacles, 32 light outlets,
OK, Meginniss 2/20/566665 OK, Meginniss 6/7/5647645 47901 OK, Meginniss 9/10/1956	 Astor Electric: one switch outlet, 1 center of distribution, 1 sign outlet January 26, 1956 Jones Electric Service: connect one telephone booth June 4, 1956 Veterans Electric: 32 switch outlets, 25 receptacles, 32 light outlets, 32 fixtures, 4 iron outlets, 4 space heaters, 4 space heaters (other), 4 range outlets, 4 centers of distribution, 1 service-equipment, 2 sign outlets
OK, Meginniss 2/20/9¢6665 OK, Meginniss 6/7/5647645 47901	Astor Electric: one switch outlet, 1 center of distribution, 1 sign outlet January 26, 1956 Jones Electric Service: connect one telephone booth June 4, 1956 Veterans Electric: 32 switch outlets, 25 receptacles, 32 light outlets,

Subdivision

ALTERATIONS & ADDITIONS

Building Permits: #11285-Owner-Minor repairs and painting-\$300-5-9-77

Block

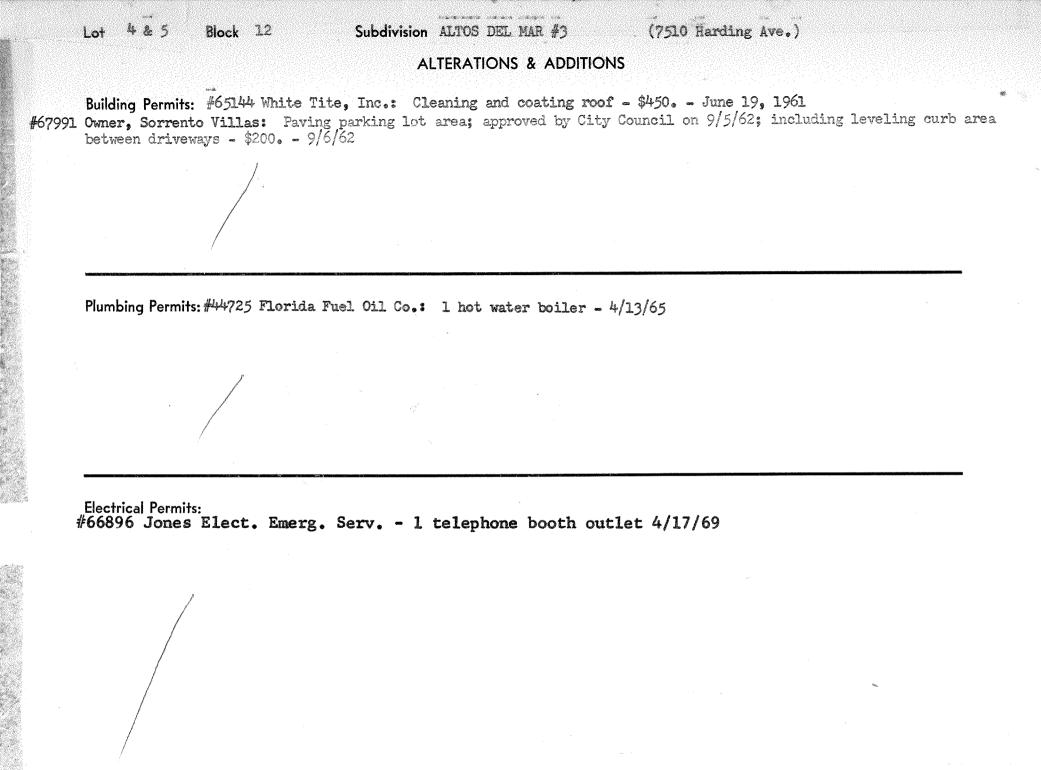


#61925 1/9/85 Factory Service - gas piping to water heater at 20 ft 3/4' also installing large meter and conversion burner in oil water tank

Electrical Permits:

#73493-County Wide Eectric- 1 telephone booth-9-27-76

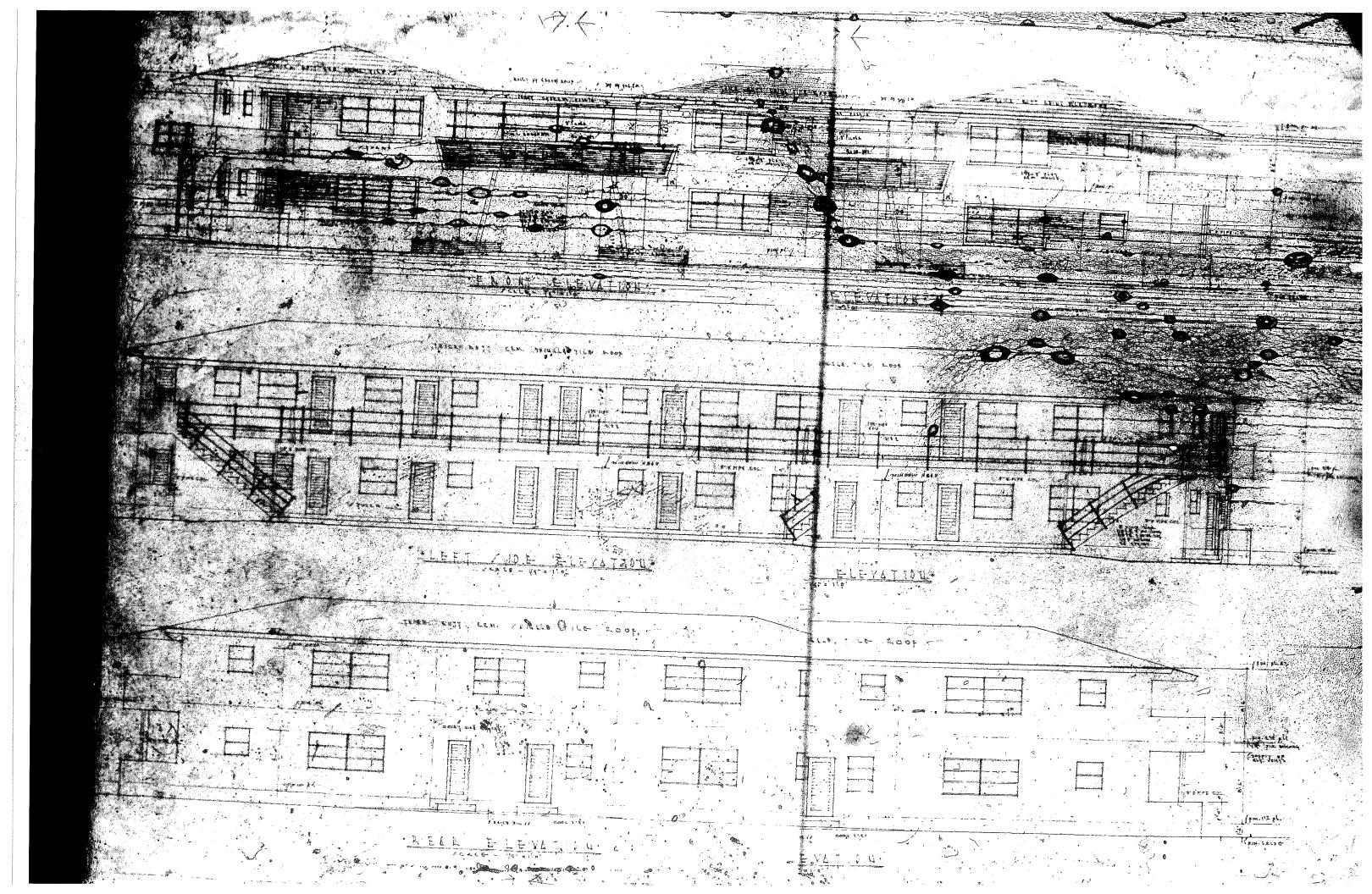
#74139-County Wide Electric- telephone booth-6-14-77

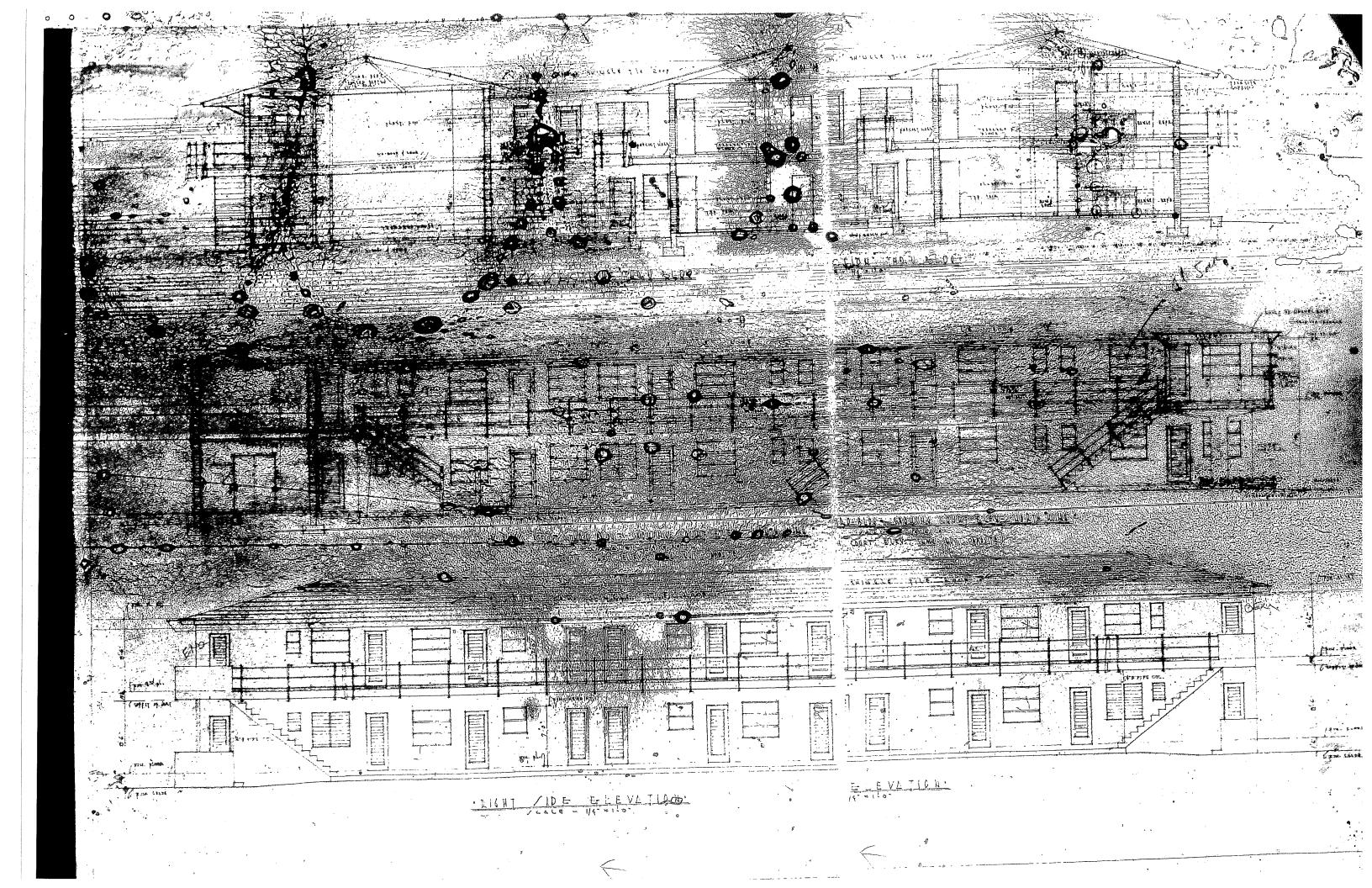



ELECTRICAL PERMITS: #BE891149 - R Lorenzo Electric - Fire alarm and smoke detectors - 6-7-89

APPENDIX B

MICROFILMED ORIGINAL DRAWINGS SORRENTO VILLAS, MIAMI BEACH





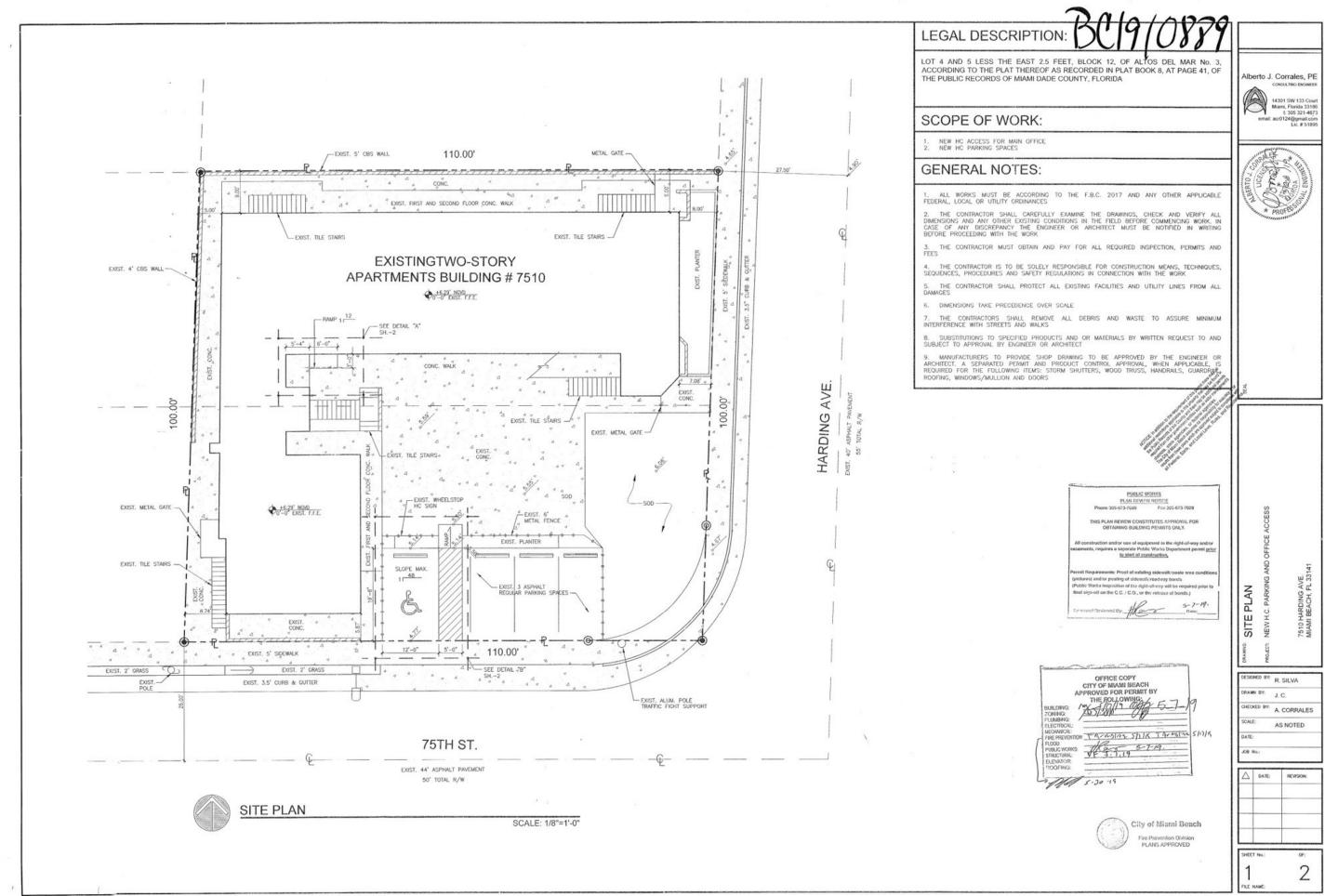


and the second second



APPENDIX C

SITE SURVEY REPORT SORRENTO VILLAS, MIAMI BEACH



APPENDIX D

FLORIDA MASTER SITE FILE SORRENTO VILLAS, MIAMI BEACH

Page 1 □ Original ⊠ Update	HISTORICAL STR FLORIDA MAST Version 4. Shaded Fields represent the minimum Consult the <i>Guide to Historical Structu</i>	TER SITE FILE 0 1/07 acceptable level of documentation.	Site #8 Field Date May 17 2018 Form Date 3-26-2021 Recorder #
Site Name(s) (address if none) 7510 Hardin Survey Project Name North Shore His National Register Category (please check one) Ownership: private-profit private-nonprofit	xbuilding ☐structure ☐dis	strict site object	
	USGS In City Limits? □ ye on ¼ section: □NW sting 5 8 7 9 3 6 Northing 2 Y: Coord	Street Type Suff Avenue Avenue Date Plat or Other Mag s □ no □ unknown County _ SW □SE □NE Irregular Block 2 8 6 0 5 7 3 3	-name:
	HISTOR	RY	
Moves: ⊡yes ⊠no ⊡unknown Dat Alterations: ⊡yes ⊠no ⊡unknown Dat	From (From (From (From (e: Original addre e: Nature roo Nature roo Buil es, profession, etc.) ; JUAN C CABF	year): To (year year): To (year year): To (year ss f altered, originally ti lder (last name first): Louis J. 1 RERA LE C/O JUAN C & DIA UNKNOWN Describe	r): r): le Biaggi NA A CABRERA DIANA A
Style Other Exterior Fabric(s) 1. Stucco Roof Type(s) 1. Hip on hip Roof Material(s) 1. Unspecified Roof secondary strucs. (dormers etc.) 1. Windows (types, materials, etc.)	Exterior Plan ⊥- 2 2 2 2	shaped 3.	Number of Stories
Distinguishing Architectural Features (exterior Veneer	r or interior ornaments)Open_walkv	ways with decorative rai	lings. Painted Stone
Ancillary Features / Outbuildings (record outb	uildings, major landscape features; use cor	ntinuation sheet if needed.)	

DHR U	JSE ONLY	OFFICIAL E	VALUATION	DHR l	JSE ONLY
NR List Date	SHPO – Appears to meet criteria fo			Date	Init
Owner Objection	KEEPER – Determined eligible: NR Criteria for Evaluation: 🔲 a		s	Date <i>15</i> , p. 2)	

HISTORICAL STRUCTURE FORM

Site #8

DESCRIPTION (continued)			
Chimney: No Chimney Material(s): 1 Structural System(s): 1 Foundation Type(s): 1 Foundation Material(s): 1 Main Entrance (stylistic details)	2 2		
Porch Descriptions (types, locations, roof types, etc.	.)		
Condition (overall resource condition):		teriorated Iruinous	
Archaeological Remains			_ Check if Archaeological Form Completed
RI	ESEARCH METHO	DDS (check all that apply)	
□FMSF record search (sites/surveys) □FL State Archives/photo collection □property appraiser / tax records □cultural resource survey (CRAS) □other methods (describe) Bibliographic References (give FMSF manuscript records; Miami-Dade County Propert Preservation League records			
OP	INION OF RESOU	RCE SIGNIFICANCE	
Appears to meet the criteria for National Regi Appears to meet the criteria for National Regi Explanation of Evaluation (required, whether sign	ister listing individually? ister listing as part of a distric	⊠yes □no □insuffici ict? □yes □no □insuffici	ient information ient information
Area(s) of Historical Significance (see National P			ommunity planning & development", etc.)
2	_ 4	6	
	DOCUME	NTATION	
Accessible Documentation Not Filed with the 1) Document type Document description	Ma	aintaining organization	
2) Document type Document description		laintaining organization File or accession #'s	
	RECORDER IN	FORMATION	
Recorder Name <u>Kaitie Fuson</u> Recorder Contact Information <u>Kaitlyn Fu</u> (address / phone / fax / e-mail)	uson	_ Affiliation	
Deguined		ICTURE LOCATION PINPOIN AT OR PARCEL MAP (available	

Attachments

PHOTO OF MAIN FACADE, ARCHIVAL B&W PRINT OR DIGITAL IMAGE FILE

If submitting an image file, it must be included on disk or CD <u>AND</u> in hard copy format (plain paper is acceptable). Digital image must be at least 1600 x 1200 pixels, 24-bit color, jpeg or tiff.

Page 2