
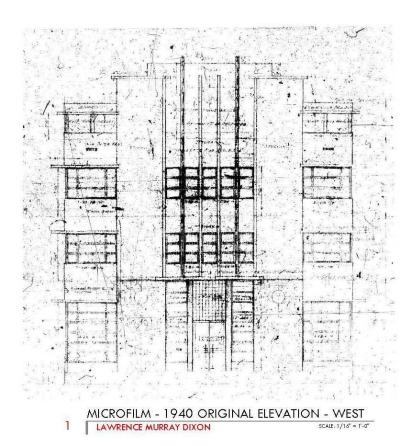



EXISTING ELEVATION - PREVIOUSLY APPROVED - EAST 2 HPB FILE # 7367 & PERMIT# BC1703576 SCALE: 1/32" = 1'-0"




PROPOSED ELEVATION - EAST 3 SCALE: 1/32" = 1'-0"








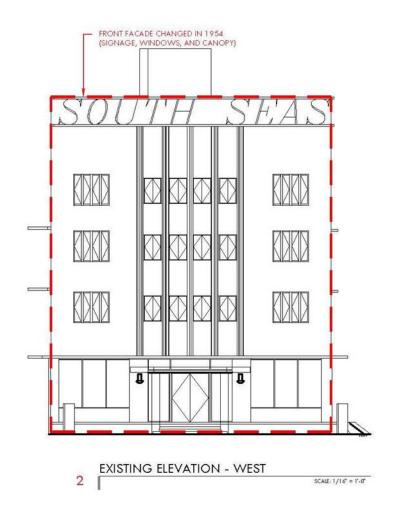


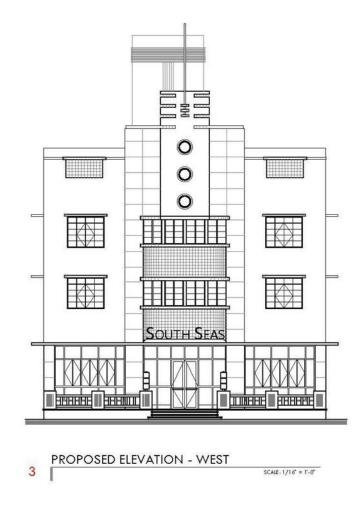
EXISTING ELEVATION - WEST

SCALE: 1/16" = 1'-0"

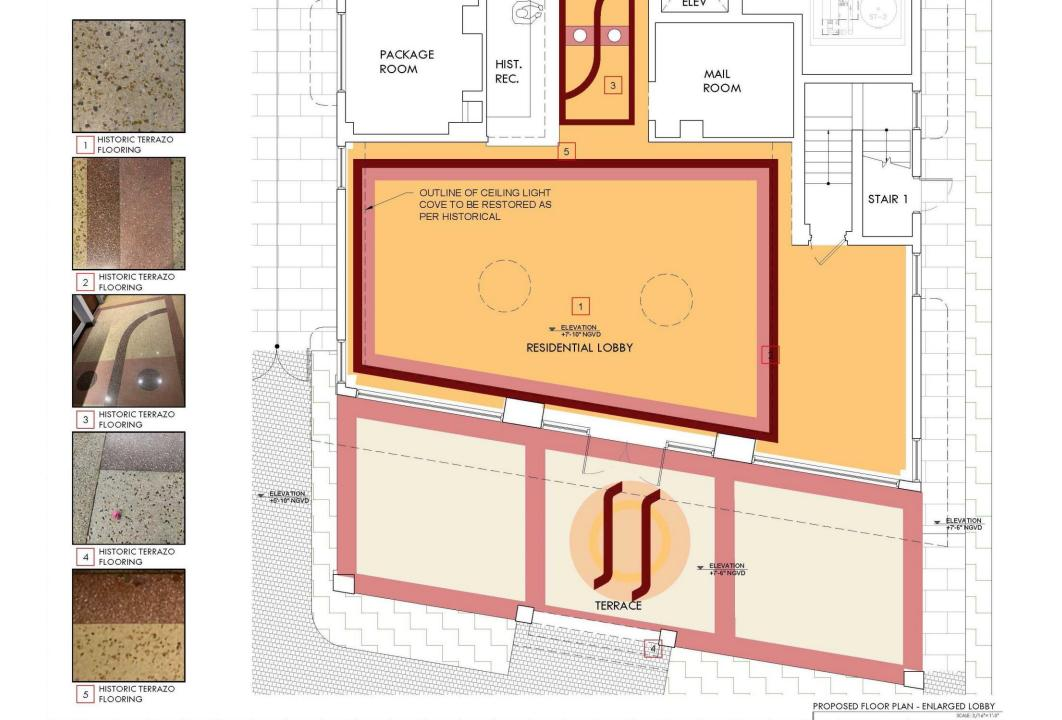
PROPOSED ELEVATION - WEST

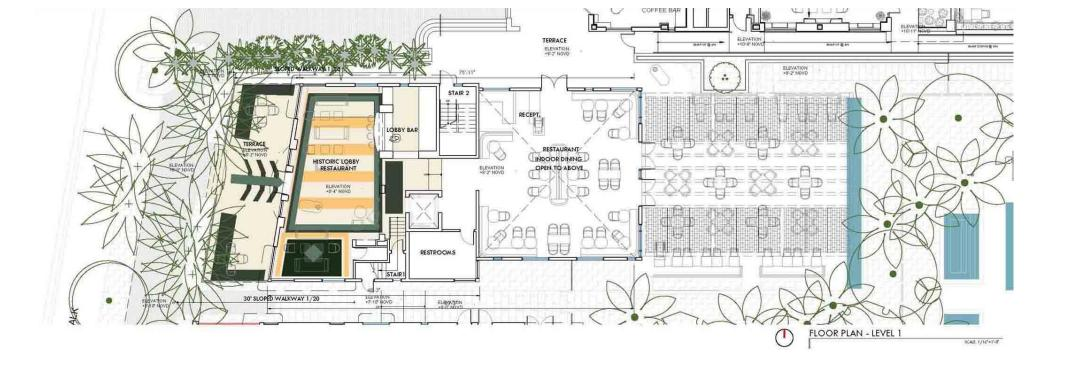


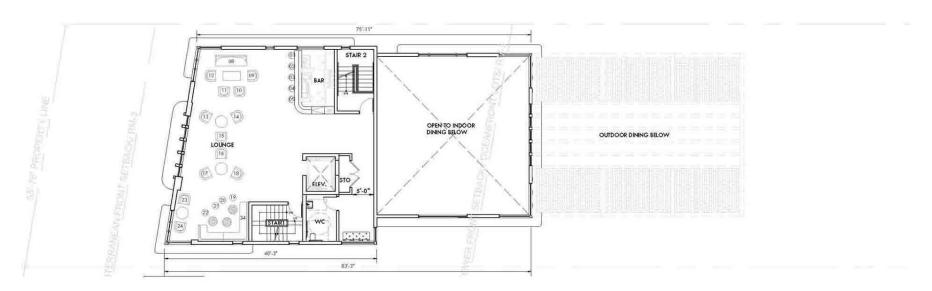


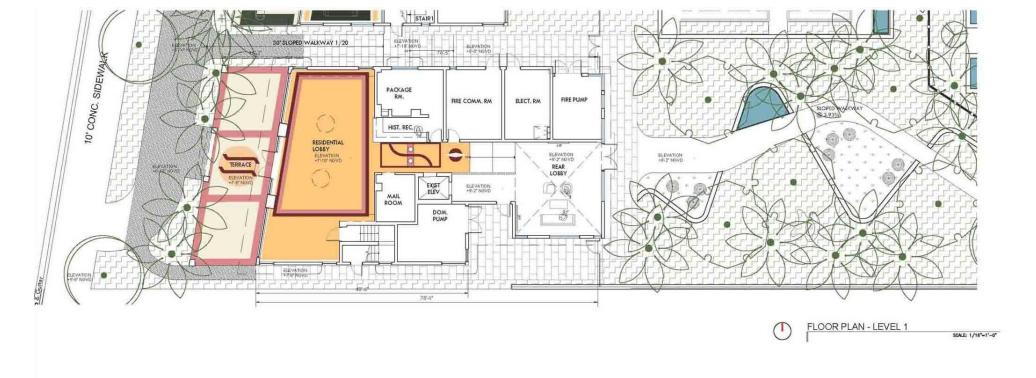


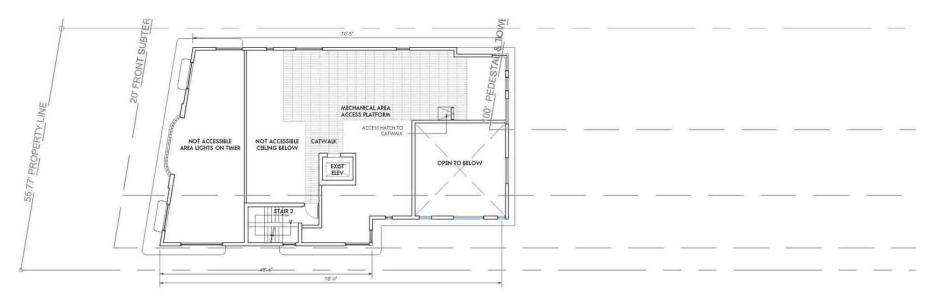

























Postcard - postmarled 1945 Larry Wiggins collection




















PROPOSED PAVILION 27

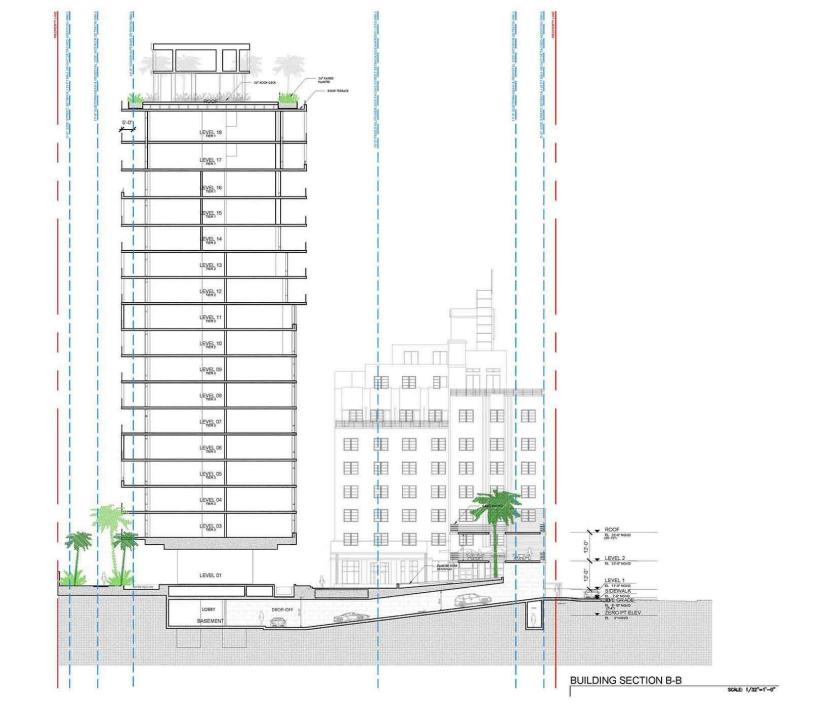


PROPOSED OCEAN SIDE VIEW 28

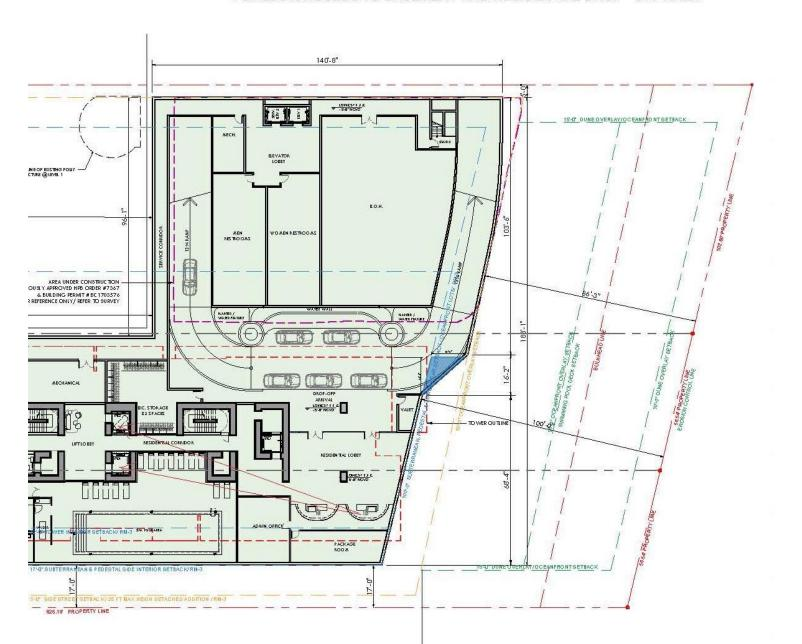


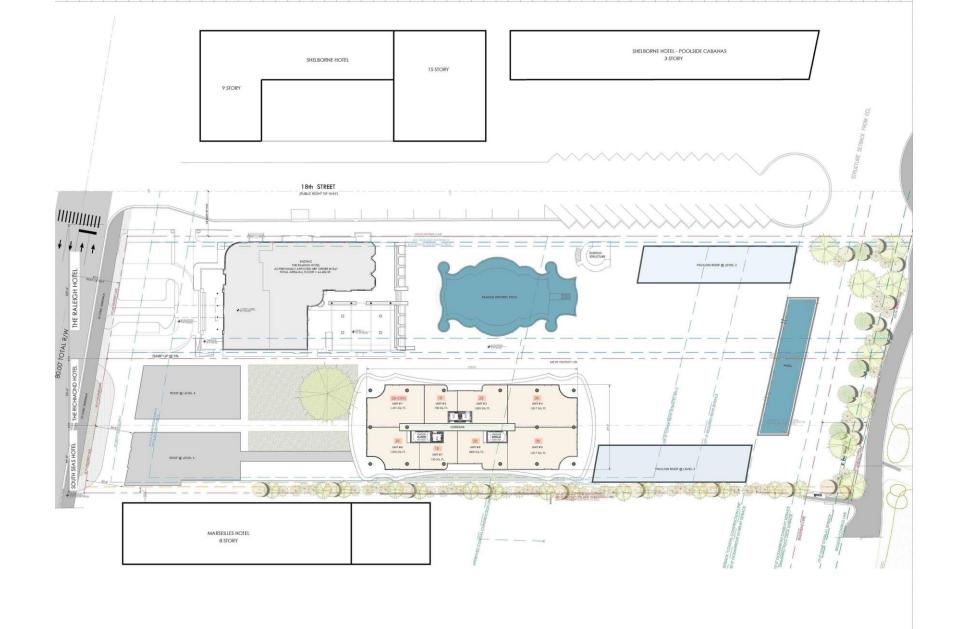






PROPOSED DRIVEWAY / 104 SF PROJECTING BEYOND SUBTERRANEAN SETBACK TO ALLOW ACCESS TO BASEMENT AND RESIDENTIAL DROP - OFF AREA







PROPOSED OCEAN SIDE VIEW 34