

Revocable Permit Application

The BLVD at Lenox

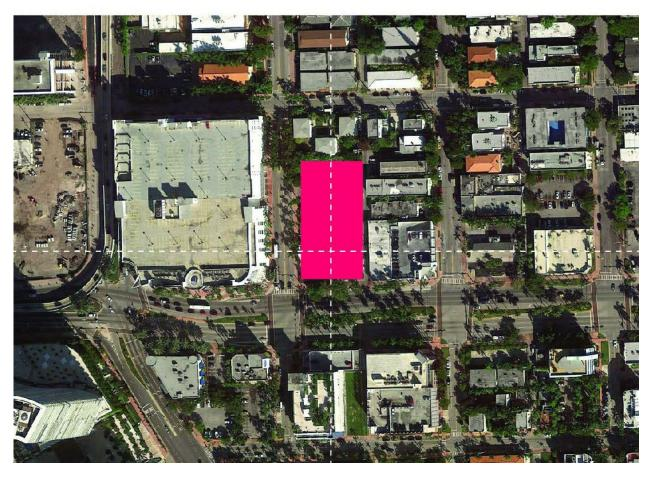
1045 5th Street Miami Beach, Florida

COVER

## **Drawing Index**

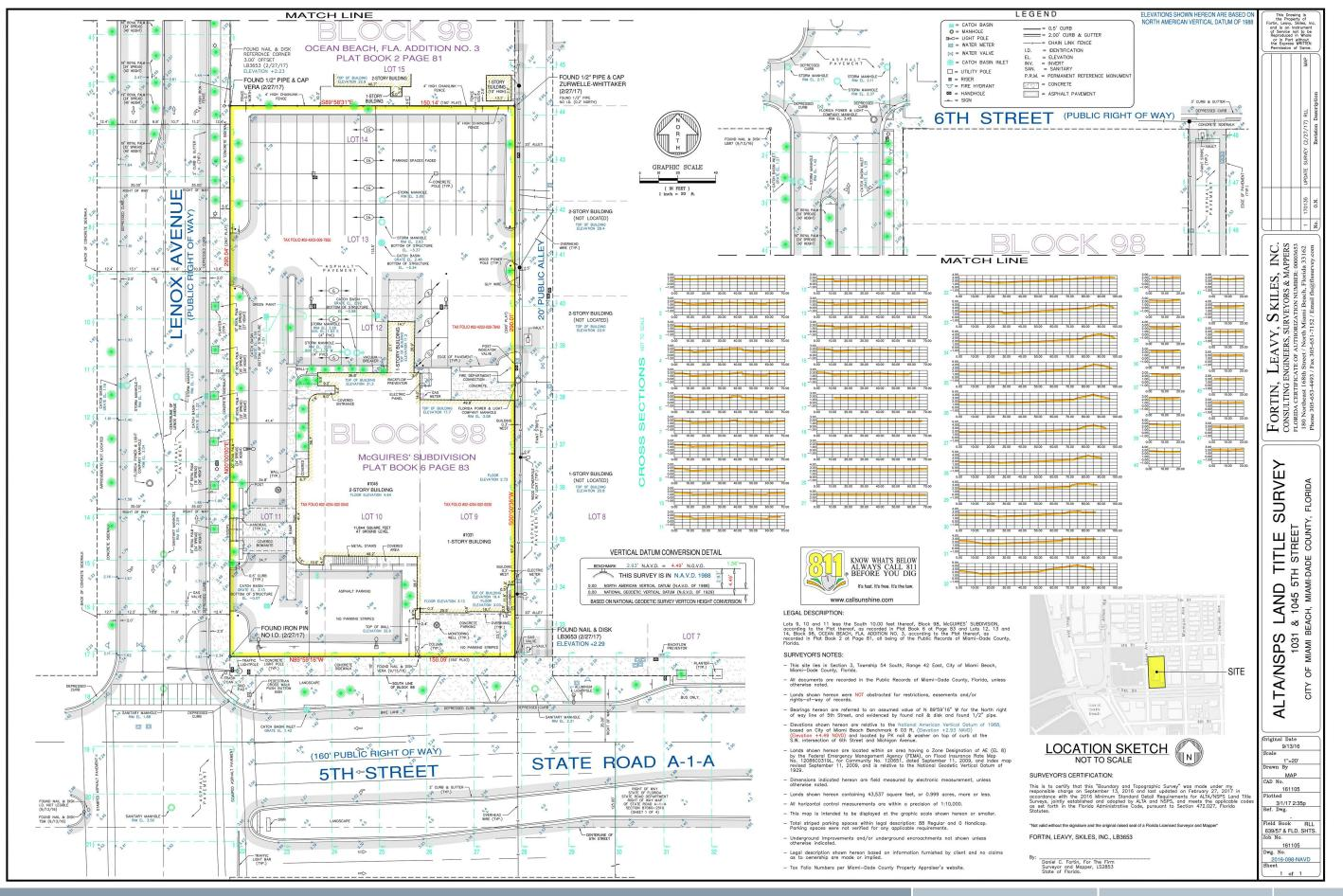
RP-01	Location Map
RP-02	Survey
RP-03	1st Floor Plan Encroachments
RP-04	2nd Floor Plan Encroachments
RP-05	3rd Floor Plan Encroachments
RP-06	4th Floor Plan Encroachments
RP-07	5th Floor Plan Encroachments
RP-08	Overall Encroachments
RP-09	South Elevation
RP-10	West Elevation
RP-11	East Elevation
RP-12	Enlarged Elevations
RP-13	View






LOCATION MAP

The BLVD at Lenox November 1, 2018 1045 5th Street Miami Beach, Florida Location Map



1045 5th Street Miami Beach, Florida

Survey

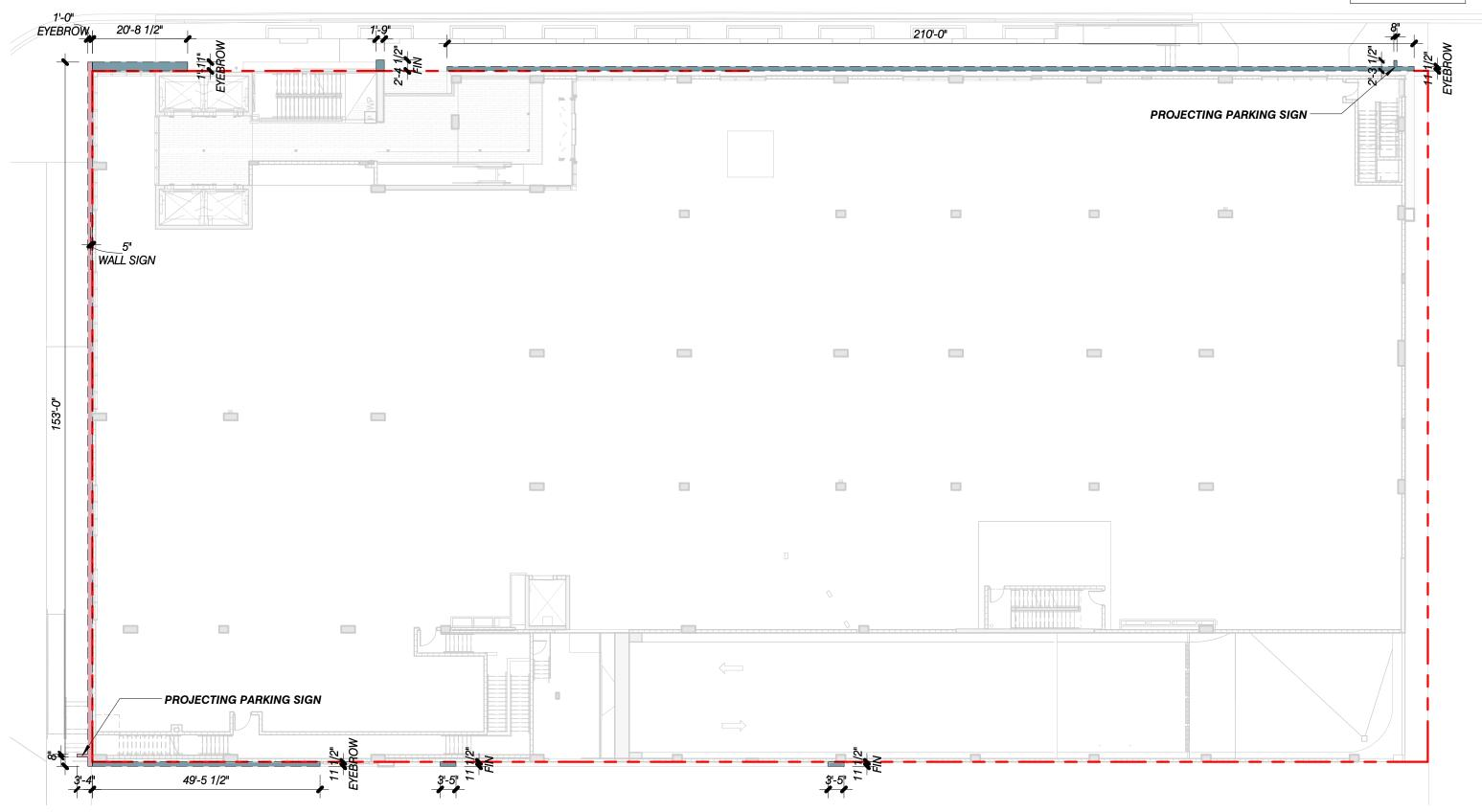


1045 5th Street Miami Beach, Florida

1st Floor Plan Encroachments

Scale: 1"=20'



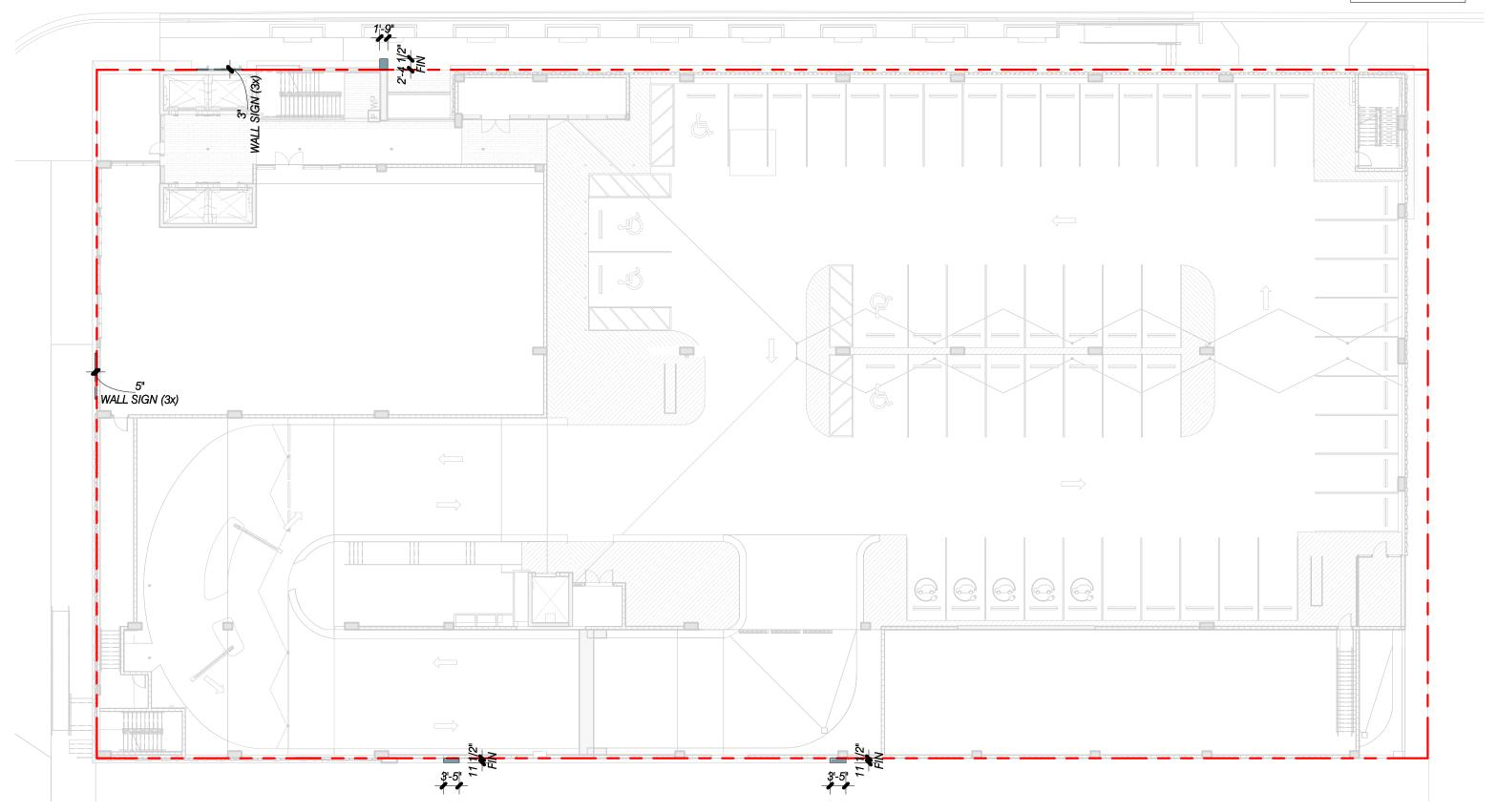


1045 5th Street Miami Beach, Florida

2nd Floor Plan Encroachments

Scale: 1"=20'





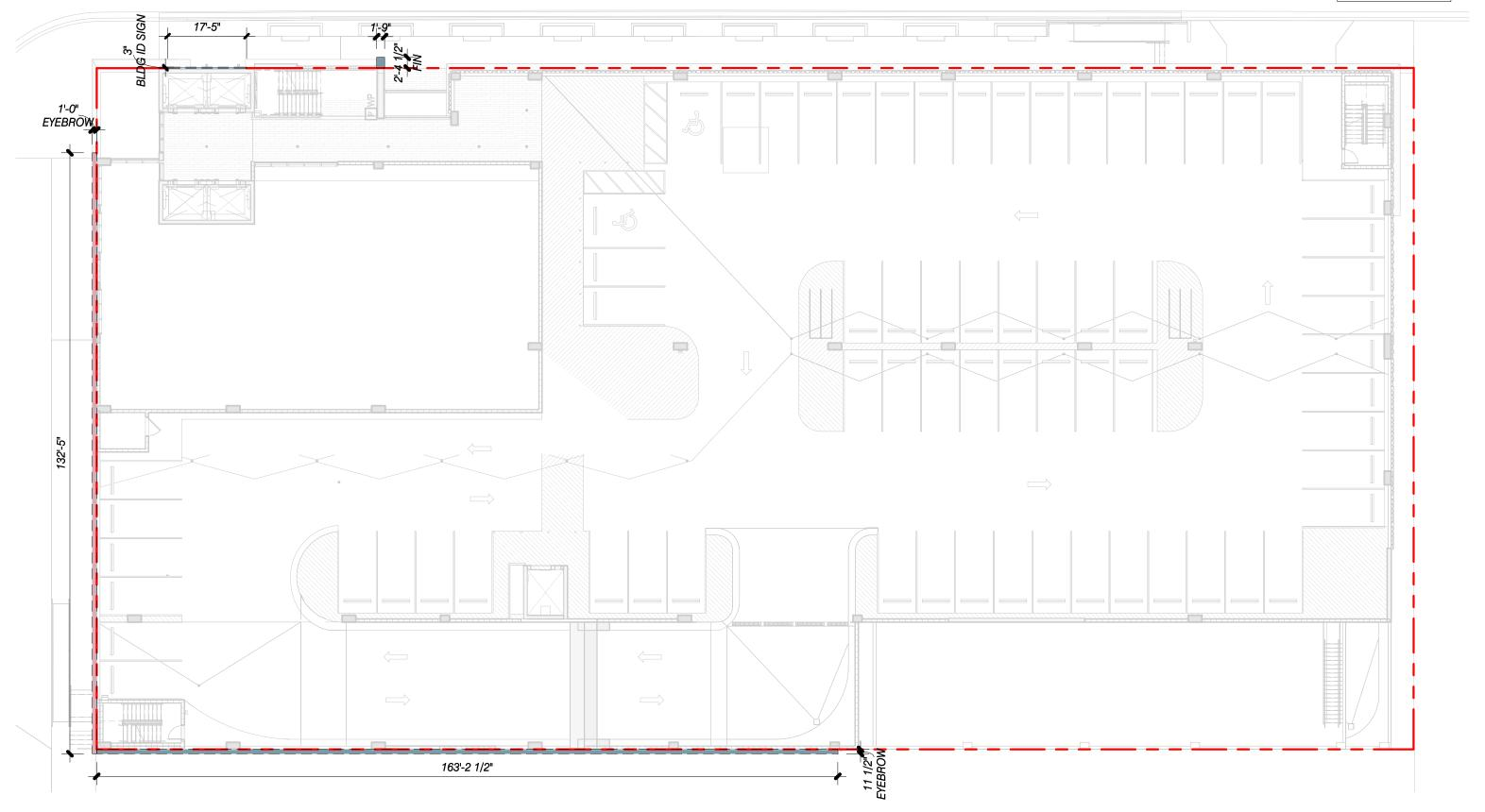
1045 5th Street Miami Beach, Florida

3rd Floor Plan Encroachments

Scale: 1"=20'

November 1, 2018

ZYSCOVICH ARCHITECTS

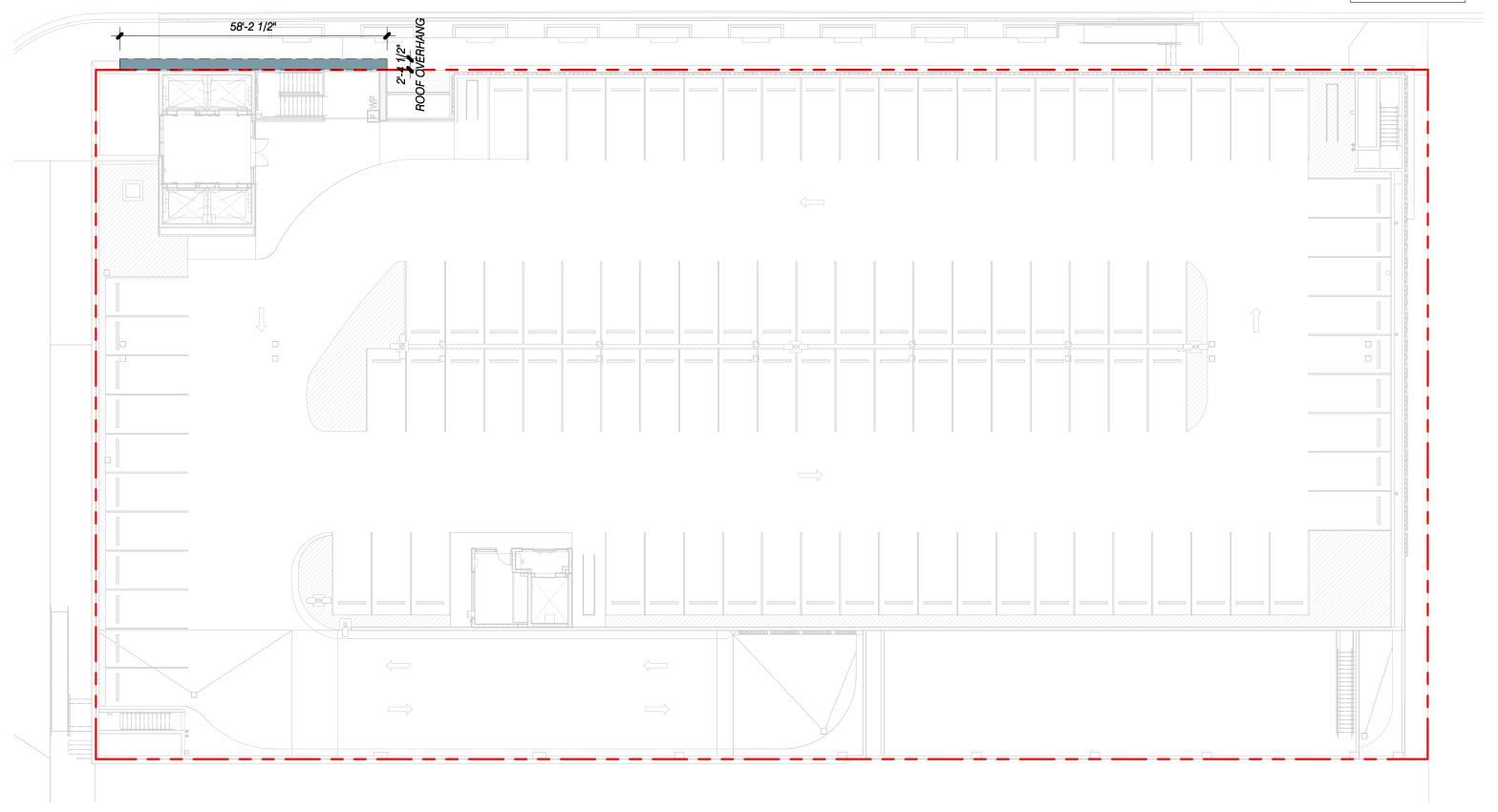


1045 5th Street Miami Beach, Florida

4th Floor Plan Encroachments

Scale: 1"=20'

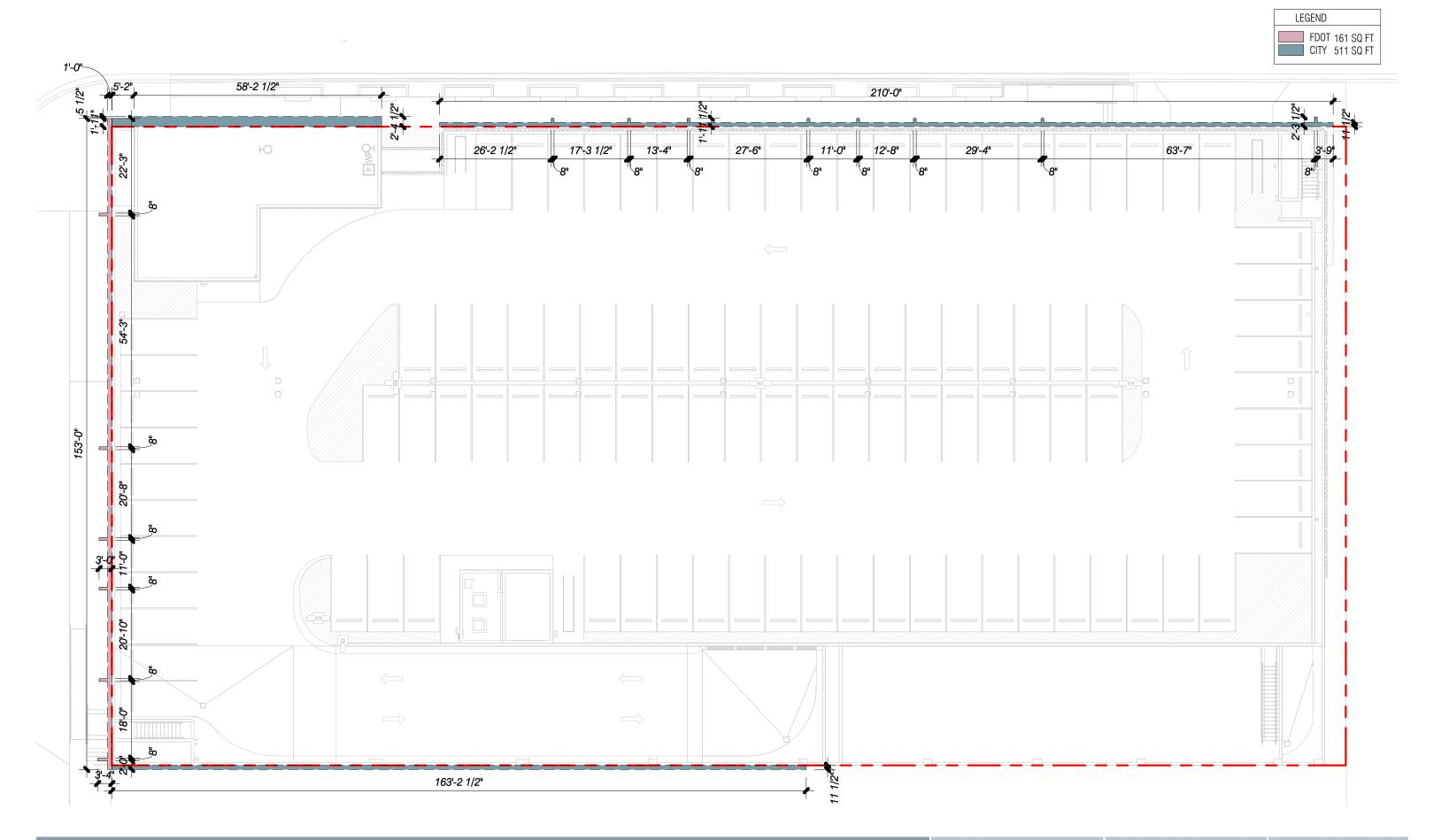




1045 5th Street Miami Beach, Florida

5th Floor Plan Encroachments

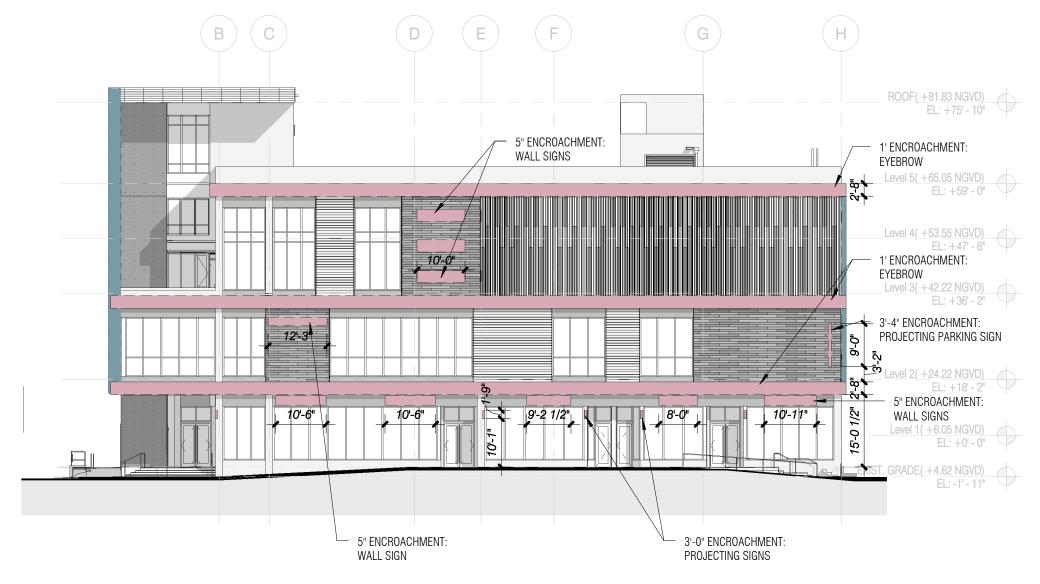
Scale: 1"=20'



1045 5th Street Miami Beach, Florida

Overall Encroachments

Scale: 1"=20'



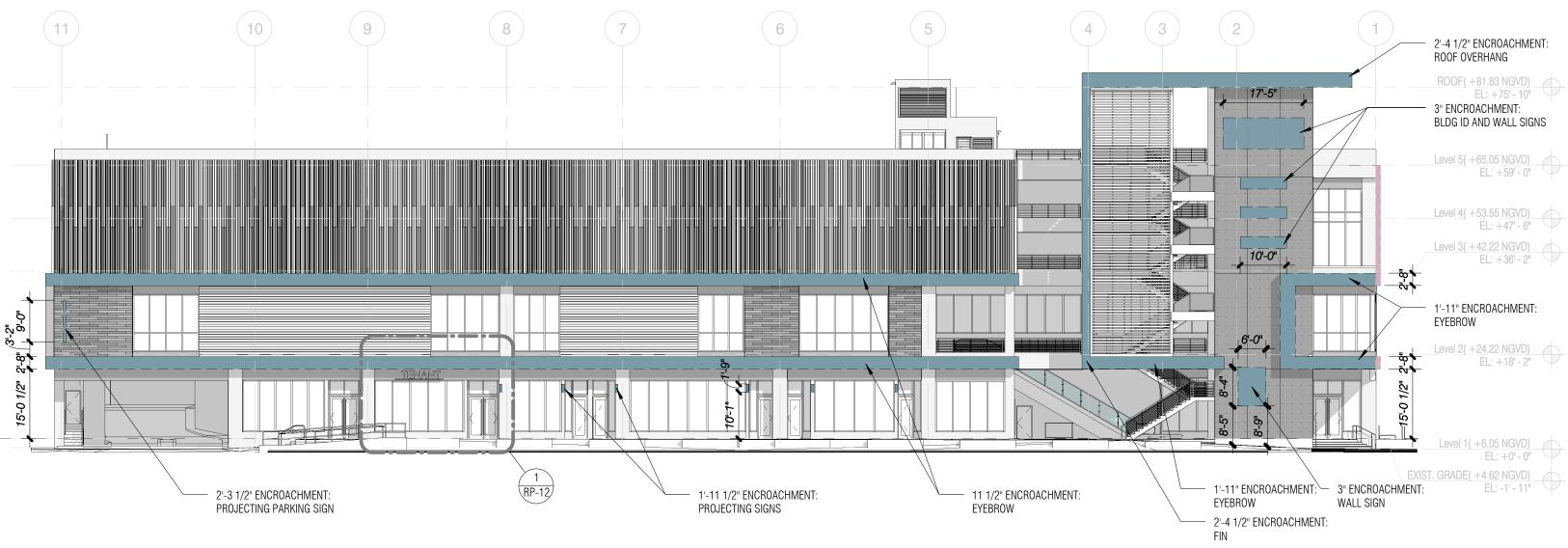
## SOUTH ELEVATION

Scale: 1" = 20'-0"

The BLVD at Lenox 1045 5th Street Miami Beach, Florida South Elevation Scale: 1"=20'

*November 1, 2018* 

RP-09



**WEST ELEVATION** 

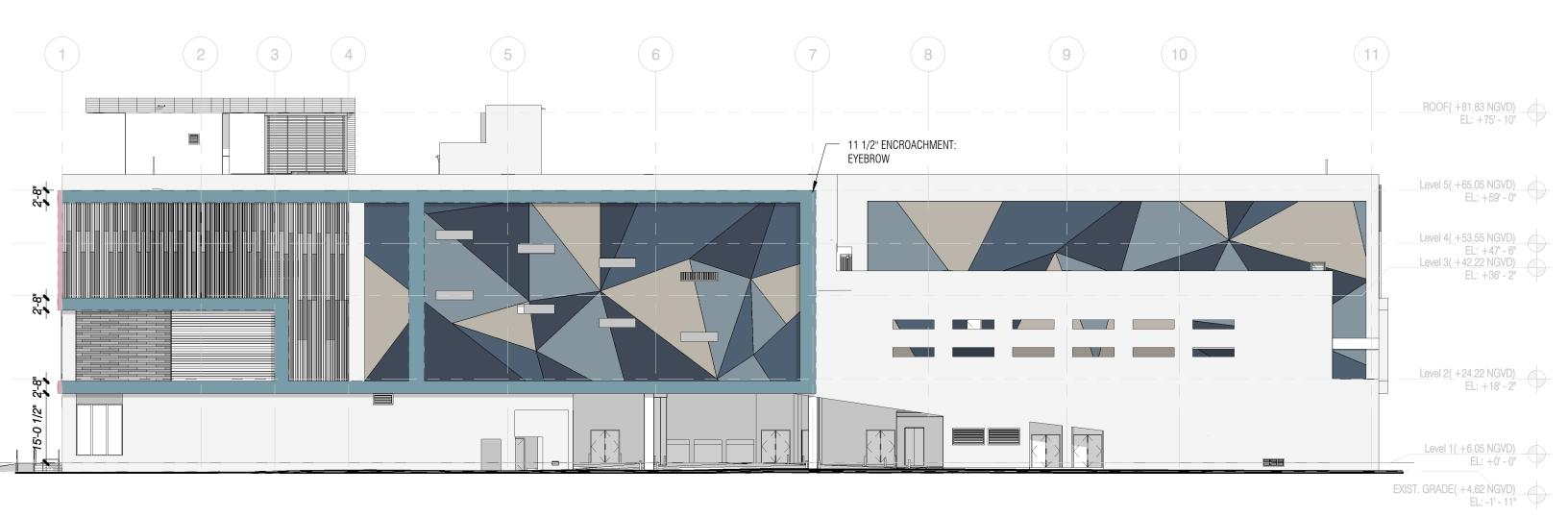
Scale: 1" = 20'-0"

The BLVD at Lenox

1045 5th Street Miami Beach, Florida

West Elevation

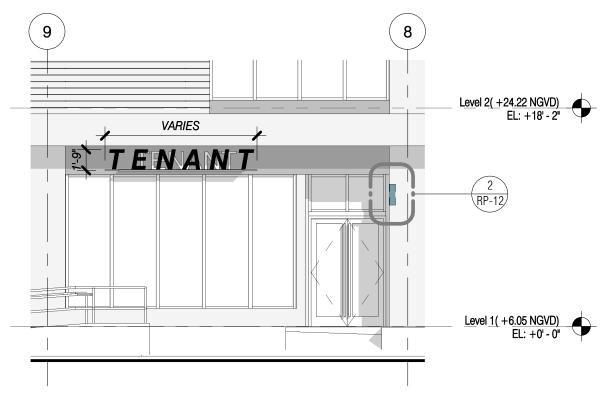
Scale: 1"=20'

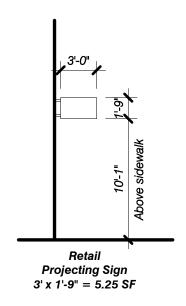


EAST ELEVATION

Scale: 1" = 20'-0"

RP-11





TYP. STOREFRONT WALL SIGNAGE

Scale: 1/8" = 1'-0"

TYP. STOREFRONT PROJECTING SIGNAGE

Scale: 1/8" = 1'-0"



The BLVD at Lenox 1045 5th Street Miami Beach, Florida

November 1, 2018

View