CITY OF MIAMI BEACH

PLANNING DEPARTMENT

CERTIFICATE OF APPROPRIATENESS APPLICATION

CAP Final Submittal – July 06, 2018

CROWN CASTLE SMALL WIRELESS FACILITIES SFL10290

1649 Meridian Ave., Miami Beach, FL 33139

TABLE OF CONTENTS

Crown Castle Small Wireless Facilities

- Letter of Intent
 Certificate of Appropriateness Application
 Exhibit "A" Legal Description
- 2. Survey
- 3. Proposed Site Plan
- 4. Aerial Location Photo Location Map
- 5. Contextual Photo Image
- 6. Co-location Restrictions Letter
- 7. Existing Site Photos
- 8. 12" round Small Wireless Facilities with 25'-0" High Street Light Specification Sheet
- 9. 12" Active RAN Equipment Specification Sheet
- 10. Color Chart for 12" Ion Utility Pole with Street Light
- 11. Standard Arm and Cobra Head Light Specification Sheets provided by City of Miami Beach Public Works Department



June 11, 2018

Via Hand Delivery

Ms. Deborah Tackett Miami Beach Planning Department Miami Beach City Hall 1700 Convention Center Dr. Miami Beach, FL 33139

Dear Ms. Tackett:

Re: Crown Castle Letter of Intent for the Installation of Small Wireless Facilities within the Historic Districts in the City of Miami Beach

Crown Castle NG East LLC ("Crown Castle") seeks to place a small wireless facilities network in the City of Miami Beach (the "City"), which will consist of placing fiber optic cable (underground) and nodes (utility poles containing telecommunications equipment) within the right of way. In order to meet the network coverage objectives of our customer, Crown Castle must place a portion of this network within the Historic Districts in the City. This letter will serve as support for each of those applications.

Description of the Project

As stated above, Crown Castle seeks to place a small wireless facilities network in Miami Beach in order to enhance the network capacity of its customer, which is a wireless carrier. The carrier has significant capacity issues in Miami Beach. In order to solve these capacity issues, small wireless facility nodes must be placed in the Historic Districts within the City.

Below is a brief description of the locations:

SFL10203 - 110 5th Street, Miami Beach, FL 33139 SFL10206 – 4200 Collins Ave., Miami Beach, FL 33140 SFL10222 – 1141 17TH Street, Miami Beach, FL 33139 SFL10223 - 1650 Lenox Ave., Miami Beach, FL 33139 SFL10225 – 1655 Pennsylvania Ave., Miami Beach, FL 33139 SFL10226 – 700 Lincoln Rd. Mall, Miami Beach, FL 33139 SFL10289 – 1660 Michigan Ave., Miami Beach, FL 33139 SFL10290 – 1649 Meridian Ave., Miami Beach, FL 33139 SFL10291 – 1650 Drexel Ave., Miami Beach, FL 33139 SFL10292 – 211 Lincoln Rd., Miami Beach, FL 33139

Description of the Equipment

Crown Castle has worked with the staff of Miami Beach Planning Department for two years to find a design for small wireless facility nodes, which would both meet the network objectives of its client and meet the city's aesthetic and safety concerns about placing small wireless facility nodes in the Historic Districts. After much discussion and the recent passage of a new telecommunications ordinance by the City Commission addressing the installation of such technology in the City, Crown Castle has developed a stealth node which will function as both a street light pole and a telecommunications pole. An existing street light will be removed and replaced with a functioning small wireless facility stealth street light pole, which will not require additional ground equipment installed in the right of way.

Conclusion

Crown Castle has worked diligently with City staff to meet all of their concerns about placing small wireless facilities within the city, including the Historic Districts. Crown Castle believes it has satisfied all of the City's concerns and accordingly requests that the Historic Preservation Board approve its applications for the installation of small wireless facilities within certain Historic Districts in the City.

Sincerely,

Wanda Meltan Wanda Melton

Government Relations Manager

MIAMIBEACH

PLANNING DEPARTMENT

1700 Convention Center Drive, Miami Beach, Florida 33139; Tel: 305.673.7550; Web: www.miamibeachfl.gov/planning

LAND USE BOARD HEARING APPLICATION

The following application is submitted for review and consideration of the project described herein by the land use board selected below. A separate application must be completed for each board reviewing the proposed project.

Application Information	n				
FILE NUMBER					
Boar	d of Adjustment		Design	n Review Boo	ard
☐ Variance from a provisio	<u>-</u>	ment Regulations	☐ Design review app		
☐ Appeal of an administrative decision		□ Variance			
Planning Board		Historic Preservation Board			
□ Conditional use permit		☐ Certificate of Appropriateness for design			
□ Lot split approval		☐ Certificate of Appropriateness for demolition			
☐ Amendment to the Land [☐ Historic district/site designation		
☐ Amendment to the Comp	rehensive Plan or futur	e land use map	☐ Variance		
☐ Other:					
Property Information -	Please attach Lego	al Description as	"Exhibit A"		
ADDRESS OF PROPERTY					
FOLIO NUMBER(S)					
(4)					
D . O . I (.•				
Property Owner Inform					
PROPERTY OWNER NAME					
ADDRESS		CITY		STATE	ZIPCODE
BUSINESS PHONE CELL PHONE EMAIL AI		EMAIL AD	DRESS		
BOOM YESO THOUSE	CLLETTIONE	E/VV (IE / (D	DREGO		
- 10 - 1					
Applicant Information	(it ditterent than ov	wner)			
APPLICANT NAME					
ADDRESS		CITY		STATE	ZIPCODE
BUSINESS PHONE	CELL PHONE	EMAIL AD	NDDECC		
BOSINESS FHOINE	CELL PHONE	EMAIL AL	DKLSS		
Summary of Request					
PROVIDE A BRIEF SCOPE C	OF REQUEST				
1					

Project Information					
Is there an existing building(s) on the site?			☐ Yes	□ No	
Does the project include interior or exterior demolition?			☐ Yes	□ No	
Provide the total floor area of the new construction.					SQ. FT.
Provide the gross floor area	of the new construction (include	ding required p	parking and all u	isable area).	SQ. FT.
Party responsible for p	roject design				
NAME		☐ Architect	\square Contractor	□ Landscape Arch	itect
		☐ Engineer	□ Tenant	☐ Other	
ADDRESS		CITY		STATE	ZIPCODE
BUSINESS PHONE	CELL PHONE	EMAIL ADDR	ESS		
Authorized Representa	tive(s) Information (if app	olicable)			
NAME		☐ Attorney	\square Contact		
		☐ Agent	☐ Other		
ADDRESS		CITY		STATE	ZIPCODE
BUSINESS PHONE	CELL PHONE	EMAIL ADDR	ESS		
NAME		☐ Attorney	□ Contact		
		☐ Agent	□ Other		
ADDRESS		CITY		STATE	ZIPCODE
BUSINESS PHONE	CELL PHONE	EMAIL ADDR	ESS		
NAME		☐ Attorney	☐ Contact		
		☐ Agent	□ Other		
ADDRESS		CITY		STATE	ZIPCODE
BUSINESS PHONE	CELL PHONE	EMAIL ADDR	ESS		1

Please note the following information:

- A separate disclosure of interest form must be submitted with this application if the applicant or owner is a corporation, partnership, limited partnership or trustee.
- All applicable affidavits must be completed and the property owner must complete and sign the "Power of Attorney" portion of the affidavit if they will not be present at the hearing, or if other persons are speaking on their behalf.
- To request this material in alternate format, sign language interpreter (five-day notice is required), information on access for persons with disabilities, and accommodation to review any document or participate in any City sponsored proceedings, call 305.604.2489 and select (1) for English or (2) for Spanish, then option 6; TTY users may call via 711 (Florida Relay Service).

Please read the following and acknowledge below:

- Applications for any board hearing(s) will not be accepted without payment of the required fees. All checks are to be
 made payable to the "City of Miami Beach".
- Public records notice All documentation submitted for this application is considered a public record subject to Chapter
 119 of the Florida Statutes and shall be disclosed upon request.
- In accordance with the requirements of Section 2-482 of the code of the City of Miami Beach, any individual or group that will be compensated to speak or refrain from speaking in favor or against an application being presented before any of the City's land use boards, shall fully disclose, prior to the public hearing, that they have been, or will be compensated. Such parties include: architects, engineers, landscape architects, contractors, or other persons responsible for project design, as well as authorized representatives attorneys or agents and contact persons who are representing or appearing on behalf of a third party; such individuals must register with the City Clerk prior to the hearing.
- In accordance with Section 118-31. Disclosure Requirement. Each person or entity requesting approval, relief or other action from the Planning Board, Design Review Board, Historic Preservation Board or the Board of Adjustment shall disclose, at the commencement (or continuance) of the public hearing(s), any consideration provided or committed, directly or on its behalf, for an agreement to support or withhold objection to the requested approval, relief or action, excluding from this requirement consideration for legal or design professional service rendered or to be rendered. The disclosure shall: (I) be in writing, (II) indicate to whom the consideration has been provided or committed, (III) generally describe the nature of the consideration, and (IV) be read into the record by the requesting person or entity prior to submission to the secretary/clerk of the respective board. Upon determination by the applicable board that the forgoing disclosure requirement was not timely satisfied by the person or entity requesting approval, relief or other action as provided above, then (I) the application or order, as applicable, shall immediately be deemed null and void without further force or effect, and (II) no application form said person or entity for the subject property shall be reviewed or considered by the applicable board(s) until expiration of a period of one year after the nullification of the application or order. It shall be unlawful to employ any device, scheme or artifice to circumvent the disclosure requirements of this section.
- When the applicable board reaches a decision a final order will be issued stating the board's decision and any conditions imposed therein. The final order will be recorded with the Miami-Dade Clerk of Courts. The original board order shall remain on file with the City of Miami Beach Planning Department. Under no circumstances will a building permit be issued by the City of Miami Beach without a copy of the recorded final order being included and made a part of the plans submitted for a building permit.

The aforementioned is acknowledged by:	☐ Owner of the subject property	☐ Authorized representative
	Wanda	Melton SIGNATURE
	Wanda Melton	ſ
		PRINT NAME
	7 -	5-18
	***************************************	DATE SIGNED

OWNER AFFIDAVIT FOR INDIVIDUAL OWNER

STATE OF	
COUNTY OF	
I,	and all information submitted in support of this are true and correct to the best of my knowledge may be publicly noticed and heard by a land ubmitted in support thereof must be accurate. (4) the sole purpose of posting a Notice of Public
Sworn to and subscribed before me this day of acknowledged before me by , identification and/or is personally known to me and who did/did not take a	signature, 20 The foregoing instrument was who has produced as an oath.
NOTARY SEAL OR STAMP	NOTARY PUBLIC
My Commission Expires:	PRINT NAME
STATE OF Florida COUNTY OF Broward I, Wanda Melton , being first duly sworn, or	lepose and certify as follows: (1) I am the
Government Relations Manager (print title) of Crown Castle authorized to file this application on behalf of such entity. (3) This applicatio application, including sketches, data, and other supplementary materials, a and belief. (4) The corporate entity named herein is the owner of the prop acknowledge and agree that, before this application may be publicly notice application must be complete and all information submitted in support there the City of Miami Beach to enter my property for the sole purpose of posting required by law. (7) I am responsible for remove this notice after the date of	n and all information submitted in support of this re true and correct to the best of my knowledge erty that is the subject of this application. (5) I add and heard by a land development board, the of must be accurate. (6) I also hereby authorize a Notice of Public Hearing on my property, as
	Wanda Melton
Sworn to and subscribed before me this aday of acknowledged before me by warda we took, identification and/or is personally known to me and who did/did not take a	yho has produced as
NOTARY SEAL OR STAMP	NOTARY PUBLIC
My Commission Expires: GALE LOGAN MY COMMISSION # GG 12102 EXPIRES: July 4, 2021 Bonded Thru Notary Public Underwrit	DDINIT NIA MAE

POWER OF ATTORNEY AFFIDAVIT

STATE OF Florida	
COUNTY OF Broward	
representative of the owner of the real property that is the subject of	Board. (3) I also hereby of posting a Notice of Public Hearing on my
Wanda Melton, GR Manager	Wanda Melton
PRINT NAME (and Title, if applicable)	SIGNATURE
Sworn to and subscribed before me this day of, with acknowledged before me by, with an analysis of, with a constitution and/or is personally known to me and who did/did not take an or of the constitution and or is personally known to me and who did/did not take an or of the constitution and or is personally known to me and who did/did not take an or of the constitution and or is personally known to me and who did/did not take an or of the constitution and or is personally known to me and who did/did not take an or of the constitution and or is personally known to me and who did/did not take an or of the constitution and or is personally known to me and who did/did not take an or of the constitution and or is personally known to me and who did/did not take an or of the constitution and or is personally known to me and who did/did not take an or of the constitution and or is personally known to me and who did/did not take an or of the constitution and or is personally known to me and who did/did not take an or of the constitution and	_ , 20 The foregoing instrument was no has produced as ath.
NOTARY SEAL OR STAMP	Call Josan
My Commission Expires: GALE LOGAN MY COMMISSION # GG 12102* EXPIRES: July 4, 2021 Bonded Thru Notary Public Underwrite	PRINT NAME
CONTRACT FOR PURCHASE	
If the applicant is not the owner of the property, but the applicant is a party to or not such contract is contingent on this application, the applicant shall list to the contract is contingent on the applicant shall list to the contract is contingent on the applicant shall list to the contract is contingent on the applicant shall list to the contract is contingent on the applicant is a party to or not such contract is contingent on the applicant is a party to or not such contract is contingent on the applicant is a party to or not such contract is contingent on the applicant is a party to or not such contract is contingent on the applicant is a party to or not such contract is contingent on this application, the applicant shall list to the applicant is a party to or not such contract is contingent on this application.	he names of the contract purchasers below, ners. If any of the contact purchasers are
including any and all principal officers, stockholders, beneficiaries or part corporations, partnerships, limited liability companies, trusts, or other corporat the identity of the individuals(s) (natural persons) having the ultimate owners clause or contract terms involve additional individuals, corporations, partnership corporate entities, list all individuals and/or corporate entities.	nip interest in the entity. If any contingency
corporations, partnerships, limited liability companies, trusts, or other corporate the identity of the individuals(s) (natural persons) having the ultimate owners clause or contract terms involve additional individuals, corporations, partnerships.	nip interest in the entity. If any contingency
corporations, partnerships, limited liability companies, trusts, or other corporate the identity of the individuals(s) (natural persons) having the ultimate owners clause or contract terms involve additional individuals, corporations, partnership corporate entities, list all individuals and/or corporate entities.	nip interest in the entity. If any contingency os, limited liability companies, trusts, or other
corporations, partnerships, limited liability companies, trusts, or other corporate the identity of the individuals(s) (natural persons) having the ultimate owners clause or contract terms involve additional individuals, corporations, partnership corporate entities, list all individuals and/or corporate entities. NAME	DATE OF CONTRACT
corporations, partnerships, limited liability companies, trusts, or other corporate the identity of the individuals(s) (natural persons) having the ultimate owners clause or contract terms involve additional individuals, corporations, partnership corporate entities, list all individuals and/or corporate entities. NAME	DATE OF CONTRACT

In the event of any changes of ownership or changes in contracts for purchase, subsequent to the date that this application if filed, but prior to the date of a final public hearing, the applicant shall file a supplemental disclosure of interest.

DISCLOSURE OF INTEREST CORPORATION, PARTNERSHIP OR LIMITED LIABILITY COMPANY

If the property that is the subject of the application is owned or leased by a corporation, partnership or limited liability company, list ALL of the owners, shareholders, partners, managers and/or members, and the percentage of ownership held by each. If the owners consist of one or more corporations, partnerships, trusts, partnerships or other corporate entities, the applicant shall further disclose the identity of the individual(s) (natural persons) having the ultimate ownership interest in the entity.

	_	
NAME OF CORPORATE ENTITY		
NAME AND ADDRESS		% OF OWNERSHIP
	-	
	=	
	-	
	_	
	-	
	-	
	-	
NAME OF CORPORATE ENTITY		
NAME AND ADDRESS		% OF OWNERSHIP
	-	
	-	
	-	
	-	
	-	
	-	
	<u>-</u> .	

If there are additional corporate owners, list such owners, including corporate name and the name, address and percentage of ownership of each additional owner, on a separate page.

COMPENSATED LOBBYIST

Pursuant to Section 2-482 of the Miami Beach City Code, all lobbyists shall, before engaging in any lobbying activities, register with the City Clerk. Please list below any and all persons or entities retained by the applicant to lobby City staff or any of the City's land development boards in support of this application.

NAME	ADDRESS'	PHONE
Richard Heisenbottle	2199 Ponce de Leon blvd., suite 400, Coral Gables,	FL 33134 (305) 446-7799
Additional names can be pla	ced on a separate page attached to this application.	
DEVELOPMENT BOARD (SUCH BOARD AND BY	(NOWLEDGES AND AGREES THAT (1) AN APPRO OF THE CITY SHALL BE SUBJECT TO ANY AND AL ANY OTHER BOARD HAVING JURISDICTION, ANI E CODE OF THE CITY OF MIAMI BEACH AND ALL OT	L CONDITIONS IMPOSED BY D (2) APPLICANT'S PROJECT
	APPLICANT AFFIDAVIT	*
STATE OF Florida		
COUNTY OF Broward		
	, being first duly sworn, depose and certify cant. (2) This application and all information submitted in supplementary materials, are true and correct to the best of my k	pport of this application, including
	War	de Melton SIGNATURE
acknowledged before me b	day of, 20 y y y y y own to me and who did/did not take an oath.	5. The foregoing instrument was oduced as
NOTARY SEAL OR STAMP	00	LL JOSOM
My Commission Expires:	16-4-0	NOTARY PUBLIC
		PRINT NAME
	GALE LOGAN MY COMMISSION # GG 121026 EXPIRES: July 4, 2021	

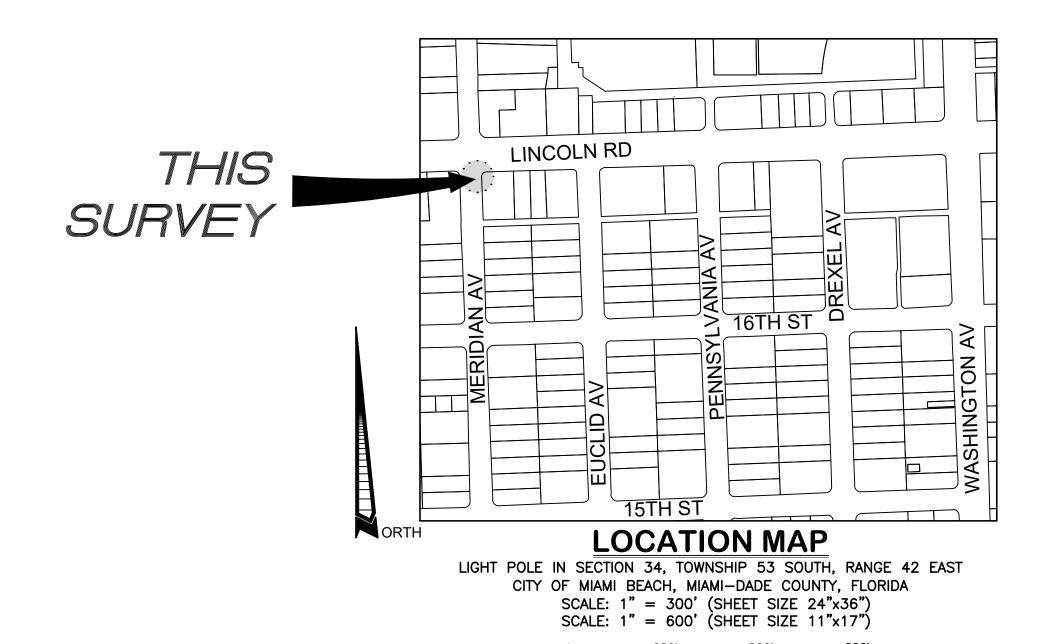
Bonded Thru Notary Public Underwriters

EXHIBIT A

LEGAL DESCRIPTION

PROPOSED CROWN CASTLE SMALL WIRELESS FACILITIES WITH INTEGRATED STREET LIGHT LOCATED AT LATITUDE: NORTH 25°47'25.3", LONGITUDE: WEST 80°07'49.3"; X = 940311.473, Y=530446.148





- 1. This is a Specific Purpose Survey for the stated purpose of locating improvements within a 50' wide radius of the existing light pole to be used for proposed elecommunications equipment. Client provided the location of the subject light pole.
- 2. BEARINGS shown hereon are based upon the centerline of LINCOLN ROAD as shown in Plat Book 6 Page 33 with an assumed bearing of N88°01'42"E.
- 3. Right-of-way widths determined from said Plat Book 6 Page 33.
- 4. Geodetic and Florida State Plane coordinates shown hereon are based on G.P.S. observation using the Florida Permanent Reference Network (FRPN) base station "FLMB". Accuracy within tolerances as set forth by the F.A.A. Referenced to North American Datum 1983, 1990 Adjustment.
- 5. 2016 Aerial Photograph shown hereon obtained from Florida Department of Transportation.
- 6. All dimensions are shown in feet and decimal feet.
- 7. No attempt was made by this firm to determine the nature, size, and location of underground utilities. Underground paint mark locations were located at the time of this survey and plotted hereon. Contractor should notify "Sunshine No-Cuts" prior to ANY excavation work. This is not a comprehensive Utility Survey.
- 8. All documents are recorded in the Public Records of Miami-Dade County, Florida. unless otherwise noted.
- 9. The lands shown hereon have not been abstracted by this firm regarding matters of interest to other parties, such as easements, rights-of-ways, reservations, etc. A Title Commitment review has not been performed.
- 10. Roof overhangs, if any, not shown unless otherwise noted.
- 11. The subject light pole lies in Section 34-53S-42E in the City of Miami Beach, Miami-Dade County, Florida. 12. Right-Of-Way lines do not represent an opinion of ownership by this Firm.
- 13. Fence and wall ownership is not determined. This survey does not reflect or
- determine ownership. 14. In some instances graphic representation have been exaggerated to more clearly illustrate the relationship between physical improvements and/or lot lines.
- Dimensions shall control the location of the improvements over scaled positions. 15. THIS IS NOT A BOUNDARY SURVEY.

LEGEND:

- CONCRETE BR - BIKE RACK
 - C&G CURB AND GUTTER
 - D DIAMETER DCR - MIAMI-DADE COUNTY RECORDS
 - DMH DRAINAGE MANHOLE EHH - ELECTRIC HANDHOLE
 - EMH ELECTRIC MANHOLE
 - FH FIRE HYDRANT
 - GL GROUND LIGHT
 - H HEIGHT HHTR - TRAFFIC HANDHOLE
 - ICV IRRIGATION CONTROL VALVE
 - ID. IDENTIFICATION LB - LICENSED BUSINESS
 - MLP METAL LIGHT POLE
 - NO. NUMBER PEDS - PEDESTRIAN SIGNAL POLE
 - PKD PARKER-KALON NAIL AND DISC PM - PARKING METER
 - S CANOPY SPREAD
 - TRH TRAFFIC HANDHOLE TSP - TRAFFIC SIGNAL POLE

FEMA FLOOD ZONE

Community Name: 0317 Suffix: L Panel No: Map Number:

12086C0317L Flood Zone: Base Flood Elevation: 8.0' NGVD 1929

Community No.: CITY OF MIAMI BEACH

Date of Map Panel: 9/11/2009 Date of Firm Index: 9/11/2009



MORRISON HERSHFIELD CORP. LAND DEVELOPMENT CONSULTANTS CIVIL ENGINEERS - LAND SURVEYORS LAND PLANNERS - ENVIRONMENTAL 520 N.W. 165TH STREET ROAD, SUITE 209, MIAMI, FLORIDA 33169 MIAMI-DADE (305) 652-5133 BROWARD (954)524-2202 FAX: (305) 652-041

PE OF SURVEY: SPECIFIC PURPOSE RADIAL SURVEY

5-21-2018 18-154 ARCHITECT REVIEW FILE NO.: **B-2448** FILE NAME: 18-154SFL10290 F.B. 345 PG. 32

REVISIONS:

DATE: JOB ORDER: DESCRIPTION:

ELEVATIONS WHEN SHOWN REFER TO THE NATIONAL GEODETIC VERTICAL DATUM (NGVD) 1929. THIS FIRM HAS MADE NO ATTEMPT TO LOCATE FOOTINGS AND/OR FOUNDATIONS (UNLESS OTHERWISE NOTED). AND/OR FOUNDATIONS (UNLESS OTHERWISE NOTED).

THE LANDS SHOWN HEREON HAVE NOT BEEN ABSTRACTED BY
THIS FIRM REGARDING MATTERS OF INTEREST, OTHER

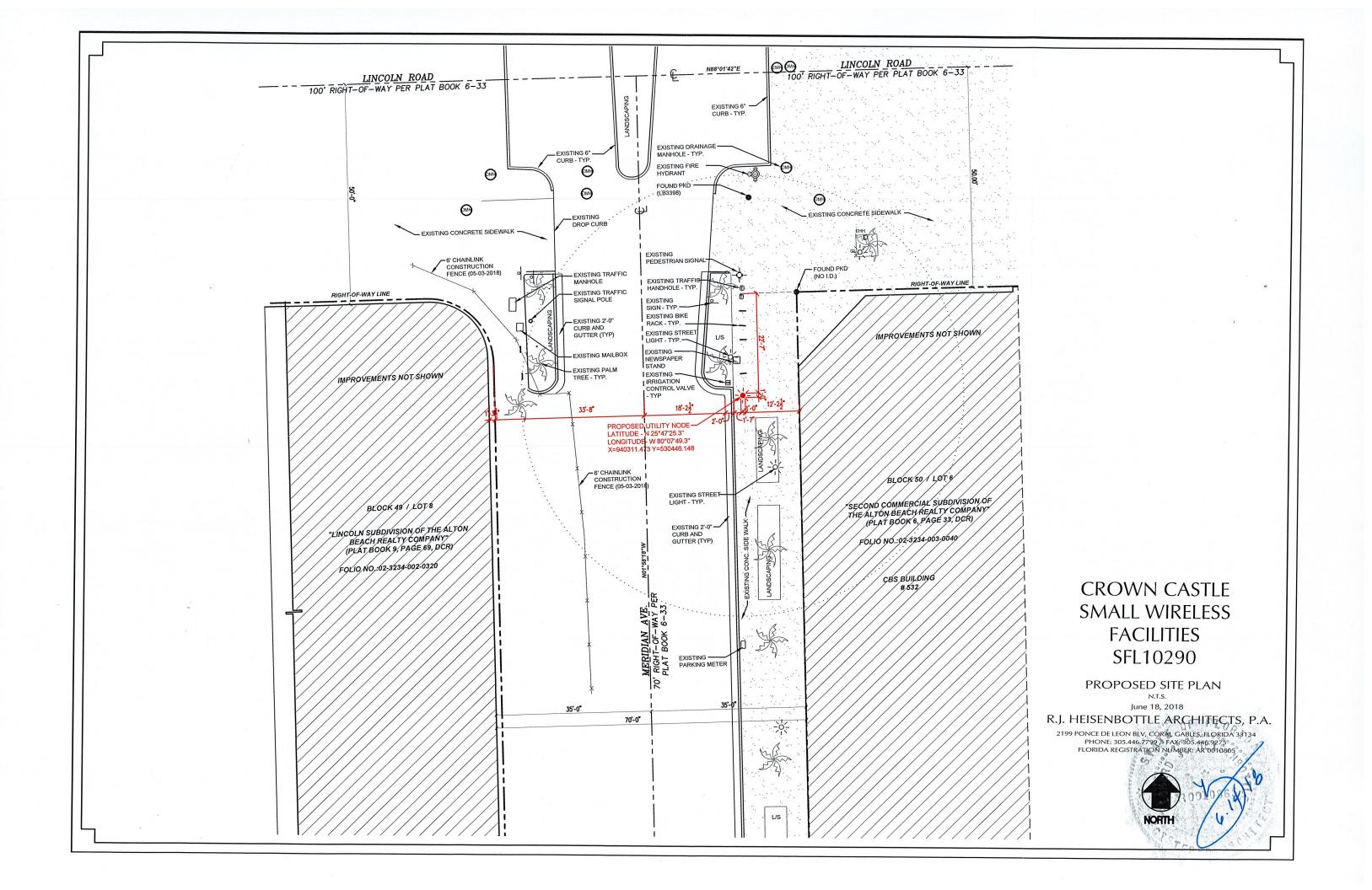
AS SET FORTH BY THE FLORIDA STATUTES.

AND MAPPERS IN CHAPTER 5J-17 FLORIDA STATUTES. PARTIES, SUCH AS EASEMENTS, RIGHTS-OF-WAY, ETC THIS SURVEY WAS PREPARED FOR AND CERTIFIED TO THE PARTY AND/OR PARTIES INDICATED HEREON AND IS NOT TRANSFERABLE OR ASSIGNABLE.
ALL IRON PIPES & NAILS AND DISCS SET BY THIS FIRM, SET WITH CAP OR DISC WITH LB# 6787.

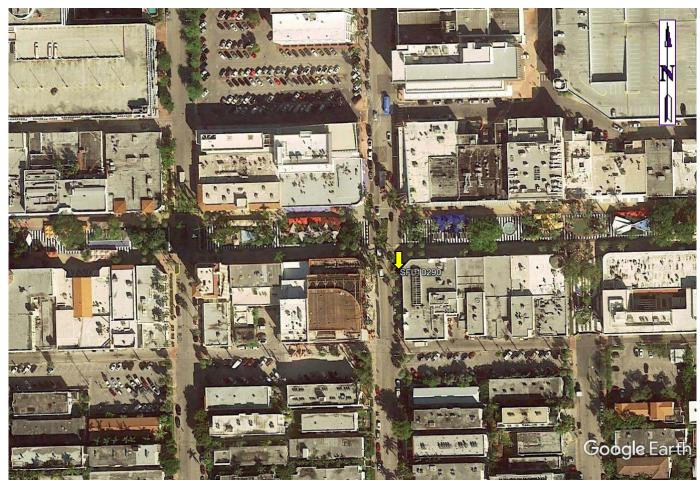
SURVEYOR'S CERTIFICATE: WE HEREBY CERTIFY: THAT THIS SURVEY IS TRUE AND CORRECT TO THE BEST OF OUR KNOWLEDGE AND BELIEF AS RECENTLY SURVEYED AND DRAWN UNDER OUR DIRECTION, AND THAT THIS SURVEY MEETS THE "STANDARDS OF PRACTICE" AS SET FORTH BY THE FLORIDA STATE BOARD OF PROFESSIONAL SURVEYORS AND MAPPERS IN CHAPTER 5J-17 FLORIDA ADMINISTRATIVE CODE, PURSUANT TO LEITER. PEREZ & ASSOCIATES. INC

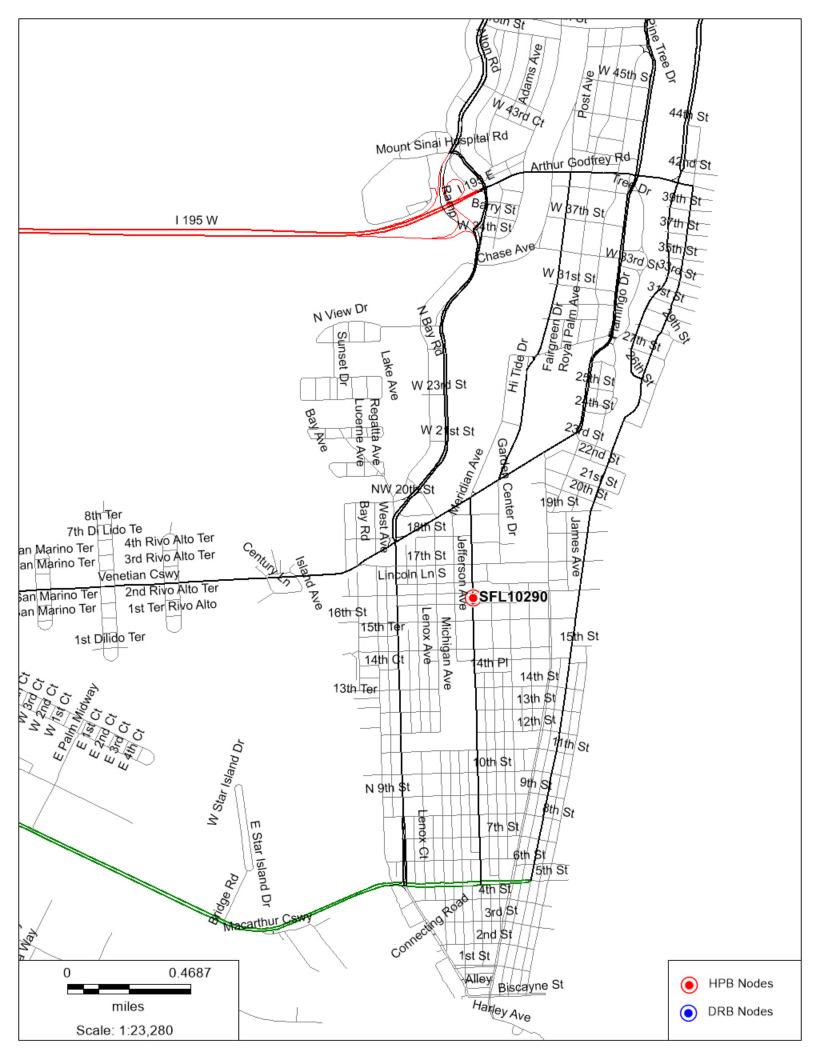
GEÔFFREY LEITER, PROFESSIONAL SURVEYOR & MAPPER #6395





1649 Meridian Ave. Lincoln Road Mall, Miami Beach, FL 33139 **Aerial View**





1649 Meridian Ave., Miami Beach, FL 33139 Photosim - Proposed Small Wireless Facilities with 25' Cobra





1649 Meridian Ave., Miami Beach, FL 33139 Photosim - Proposed Small Wireless Facilities with 25' Cobra







Crown Castle 1601 NW 136th Avenue Suite A-200, Building A Sunrise, FL 33323

June 11, 2018

Deborah Tackett, Senior Planner Planning and Zoning Department 1700 Convention Center Dr. Miami Beach, FL 33139

Re:

Historic Review Board Application for the installation of Small Wireless Facilities - Crown Castle Node SFL10290 – 1649 Meridian Ave., Miami Beach, FL 33139

Dear Ms. Tackett:

Crown Castle NG East LLC ("Crown Castle") respectfully submits this letter to the City of Miami Beach (the "City") regarding an application seeking Historic Preservation Board (the "Board") review and approval of small wireless facilities within the City. As part of the application package, the Board requires an explanation whenever a proposed utility pole cannot be collocated. This letter explains why the application package referred to above is for a "stand-alone" utility pole node rather than a node collocated on a pole or other infrastructure already existing in the right of way.

As you know, Florida Statutes Section 337.401 allows Crown Castle, a communications services provider, to place its communications facilities within the right of way. Although Crown Castle collocates its small wireless facilities whenever possible on poles and other infrastructure already existing in the right of way, in this case Crown Castle engineers examined each potential collocation site and determined that there was not a suitable collocation site which would have provided the wireless coverage for the intended target. In other words, the possible sites upon which Crown Castle might collocate the particular small wireless were too far away, were not in a location which would be able to provide the additional wireless capacity each small wireless facility was intended to provide, or were not sites for which Crown Castle had rights to attach.

Therefore, in each of these instances, Crown Castle is proposing a stand-alone stealth pole. The particular location referenced above was determined by Crown Castle engineers to be the preferred location as it provides additional capacity to both the intended target while taking into account aesthetic and traffic safety criteria.

Please do not hesitate to call or contact me with any further questions or to discuss this matter.

Sincerely,

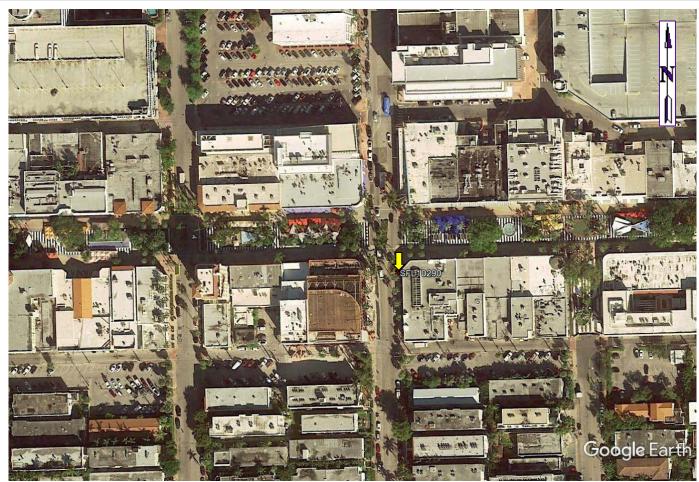
Wanda Melton

Government Relations Manager

Wanda Melton

Southeast Region

1649 Meridian Ave., Miami Beach, FL 33139 **Aerial View**



1649 Meridian Ave., Miami Beach, FL 33139

East



1649 Meridian Ave., Miami Beach, FL 33139 South



1649 Meridian Ave., Miami Beach, FL 33139 West



1649 Meridian Ave., Miami Beach, FL 33139 North

