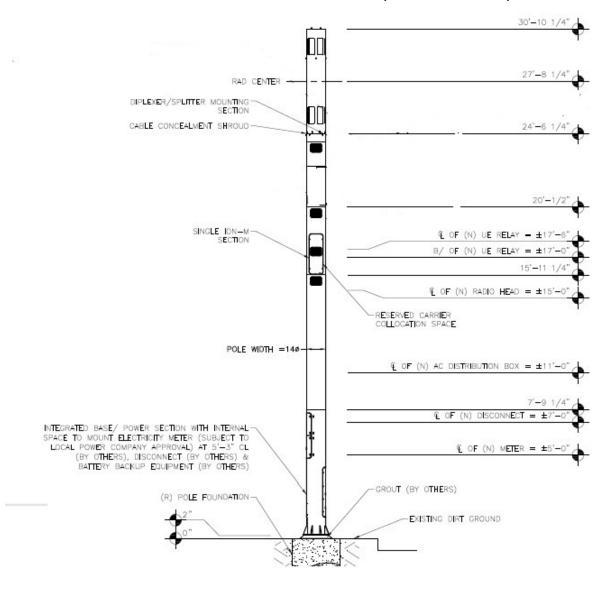


SMALL-CELL LIGHT POLE PROJECTS City of Miami Beach - Board Applications

MOBILITIE CANDIDATE # 9FLB003808E/MI90XSK83E

Approximate Address: 132 75th St, Miami Beach, Fl 33141

CAP Address: 7449 Collins Av, Miami Beach, Fl 33141





intelligent infrastructure
ITEM # 2—COPY OF SIGNED AND DATED CHECKLIST



Planning Department, 1700 Convention Center Drive 2nd Floor Miami Beach, Florida 33139, www.miamibeachfl.gov 305.673.7550

Property address:	Das Nodes	Board: HPB	~	Date: 01/31/2018
-------------------	-----------	------------	----------	------------------

BOARD APPLICATION CHECK LIST

A Pre-Application meeting must be scheduled via CAP to obtain a plan case number and for board staff review of all submittals.

Pre-Application meetings for applications that do not require a traffic study are scheduled on a first come-first served basis and must occur no later that five(5) business days prior to CAP First submittal.

Applications requiring a traffic study must meet with Planning, Transportation, and peer reviewer sixty (60) days* prior to First submittal deadline to determine the methodology for the traffic impact study. This meeting is considered the "Pre-Application meeting" and must be scheduled via CAP to obtain a plan case number for review and payment of fees. Thirty (30) days before First submittal, applicant must provide the traffic study via CAP (see Transportation Department's requirements check list). The Transportation Department/Peer Reviewer will submit first round of comments 15 days prior to First submittal. Applicant must address comments and submit revised traffic study/plans for CAP First submittal deadline.

Incomplete, or submittals found to be insufficient will not be placed on a Board agenda.

ITEM #	FIRST SUBMITTAL (VIA CAP) ** To be uploaded online (CAP) by the applicant before 5:00 pm by First submittal deadline.	Required
	ALL PLANS MUST BE DIMENSIONED AND LEGIBLE. INCLUDE A GRAPHIC SCALE.	
1	Application Fee and Peer review fees shall be paid after Pre-Application meeting and before the First submittal. It is the applicant's responsibility to make this payment, if an invoice is not generated by the CAP system, the applicant should contact staff prior to first submittal to be invoiced and make payment.	•
2	Copy of signed and dated check list issued at Pre-Application meeting.	'
3	Completed Board Application, Affidavits & Disclosures of Interest (original signatures).	~
4	Signed and dated Letter of Intent. Letter must outline application details and identify hardships if Variances are requested. (see also Items # 42,43 and 44).	~
5	Mailing Labels: Upload property owner's list and copy of original certified letter from provider. See #52 for submittal of Hard copy / originals of these items.	~
6	Copies of all current or previously active Business Tax Receipts.	
7	School Concurrency Application for projects with a net increase in residential units (no SFH). Provide Planning Department - Miami Dade - School Concurrency Application for Transmittal	
8	Survey: Electronic version of original signed & sealed, dated no more than six months from date of application. Survey must provide: lot area, grade per Section 114-1 of the City Code. (If no sidewalk exists, provide the elevation of the crown of the road) and spot elevations.	~
9	Architectural Plans and Exhibits (must be 11"x 17")	~
а	Cover Sheet with bullet point scope of work, clearly labeled "First Submittal" and dated with First Submittal deadline date. Include copies of previous recorded board orders, if applicable.	~
b	Copy of the original survey included in plan package. See No. 8 above for survey requirements	/
С	All Applicable Zoning Information (Use Planning Department zoning data sheet format).	
d	Context Location Plan, Min 8.5"X11" Color Aerial 1/2 mile radius, identifying project and showing name of streets. (no Google images)	~
е	Full legal description of the property if not included in survey (for lengthy legal descriptions, attach as a separate document - label clearly).	~
f	Existing FAR Shaded Diagrams (Single Family Districts: Unit Size and Lot Coverage Shaded Diagrams), if applicable	
g	Proposed FAR Shaded Diagrams(Single Family Districts: Unit Size and Lot Coverage Shaded Diagrams), if applicable.	
h	Site Plan (fully dimensioned with setbacks, existing and proposed, including adjacent right-of-way widths).	'

^{* 60} day lead time for projects including traffic studies is necessary to ensure completion of review and required corrections by Final submittal deadline. Applications cannot be scheduled without evaluated and corrected traffic studies.

Initials:



Planning Department, 1700 Convention Center Drive 2nd Floor Miami Beach, Florida 33139, www.miamibeachfl.gov 305.673.7550

Property address: Das Nodes

Prop	erty address:	
i	Current color photographs, dated, Min 4"x 6" of project site and existing structures (no Google images)	/
j	Current, color photographs, dated, Min 4"x6" of interior space (no Google images)	
l _z	Current color photographs, dated, Min 4"x 6" of context, corner to corner, across the street and surrounding properties	
k	with a key directional plan (no Google images)	'
- 1	Existing Conditions Drawings (Floor Plans & Elevations with dimensions). Number of seats, furniture layout if applicable	/
m	Demolition Plans (Floor Plans & Elevations with dimensions)	
n	Proposed Floor Plans and Roof Plan, including mechanical equipment plan and section marks.	•
n	Plans shall indicate location of all property lines and setbacks.	>
0	Proposed Elevations, materials & finishes noted (showing grade, base flood elevation, heights in NGVD values and free	/
	board if applicable)	•
р	Proposed Section Drawings	
q	Color Renderings (elevations and three dimensional perspective drawings).	>
10	Landscape Plans and Exhibits (must be 11"x 17")	
	Landscape Plan - street and onsite - identifying existing, proposed landscape material, lighting, irrigation, raised curbs,	
a	tree survey and tree disposition plan, as well as underground and overhead utilities when street trees are required.	
b	Hardscape Plan, i.e. paving materials, pattern, etc.	
11	Copy of original Building Permit Card, & Microfilm, if available.	
12	Copy of previously approved building permits. (provide building permit number).	
13	Existing and Proposed detailed topographic survey depicting existing spot grades (NAVD) as well as all	
	underground/overhead utilities and easements/agreements with recording data. See Part 1 / Section 1 / A. Surveying &	
	Mapping	
	Standards and submittal Requirements of the Public Works Manual.	
	http://www.miamibeachfl.gov/publicworks/engineering/engineeringmanual.aspx?id=12920	
14	Vacant/Unoccupied structures or sites shall provide recent photographic evidence that the site and structure are secured	
	and maintained. The applicant shall obtain and post a No Trespassing Sign from the City's Police Dept.	
15	Historic Resources Report (This report shall include, but not be limited to, copy of the original Building Permit Card and	
13	subsequent modifications, Microfilm records, existing condition analysis, photographic and written description of the	
	history and evolution of the original building on the site, all available historic data including original plans, historic	
	photographs and permit history of the structure and any other related information on the property.	
	photographs and permit history of the structure and any other related information on the property.	
16	Contextual Elevation Line Drawings, corner to corner, across the street and surrounding properties (dated).	
17	Line of Sight studies.	
18	Structural Analysis of existing building including methodology for shoring and bracing.	
19	Proposed exterior and interior lighting plan, including photometric calculations.	
20	Exploded Axonometric Diagram (showing second floor in relationship to first floor).	
21	Neighborhood Context Study. (Planning will provide guidance if necessary for application.)	
22	Required yards open space calculations and shaded diagrams.	
23	Required yards section drawings.	
23 24	Variance and/or Waiver Diagram	
24 25		
	Schematic signage program	
26	Detailed sign(s) with dimensions and elevation drawings showing exact location.	
27	Elevation drawings showing area of building façade for sign calculation (Building ID signs).	
28	Daytime and nighttime renderings for illuminated signs.	



Planning Department, 1700 Convention Center Drive 2nd Floor Miami Beach, Florida 33139, www.miamibeachfl.gov 305.673.7550

Property address: _____ Das Nodes

Prop	erty address:	
29	Floor Plan Indicating area where alcoholic beverages will be displayed.	
30	Survey showing width of the canal (Dimension shall be certified by a surveyor)	
31	Site Plan showing total projection of structures from seawall, location and dimension of all structures inclusive of dock, mooring piles, boat lift, etc.	
32	DERM recommendation/preliminary approval. Docks or any structures shall have approval stamp from DERM or other	
3 2	regulatory agency before submitting for a variance. A letter from DERM or other agency, explaining specific requirements for the project is recommended.	
33	Technical specifications of the boat lift and/ or boat, ship of vessel to be docked or moored.	
34	Survey shall include spot elevations in rear yard and elevation points on the dune adjacent to the property. Provide	
	highest elevation point on the due within the property. Erosion control line and Bulkhead line shall be indicated if present.	
35	Scaled, signed, sealed and dated specific purpose survey (Alcohol License/Distance Separation) distance shown on survey with a straight line.	
36	Proposed Operational Plan: Include deliveries and trash pickup times, hours of operations, number of employees,	
	security and restaurant menu (if applicable).	
37	Maneuvering plan for loading within the existing/proposed conditions, delivery and garbage trucks size (length and width).	
38	Traffic Study, Site plan(s): Revised version addressing first round of comments from Transportation Department and peer	
	review. (See Transportation Department check list for requirements.)	
39	Sound Study report (Hard copy) with 1 CD.	
40	Site Plan (Identify streets and alleys)	
а	Identify: setbacksHeightDrive aisle widthsStreets and sidewalks widths	
b	# parking spaces & dimensions Loading spaces locations & dimensions	
С	# of bicycle parking spaces	
d	Interior and loading area location & dimensions	
е	Street level trash room location and dimensions	
f	Delivery routeSanitation operation Valet drop-off & pick-upValet route in and out	
gg	Valet route to and fromauto-turn analysis for delivery and sanitation vehicles	
h	Indicate any backflow preventer and FPL vault if applicable	
i	Indicate location of the area included in the application if applicable	
j	Preliminary on-street loading plan	
41	Floor Plan (dimensioned)	
а	Total floor area	
b	Identify # seats indoors outdoors seating in public right of way Total	
С	Occupancy load indoors and outdoors per venue Total when applicable	
42	The letter of Intent shall include and respond to all sea level rise and resiliency review criteria per section 133-50 of the City Code.	~
43	The Letter of Intent for Variances shall include and respond to all review guidelines in the code as follows:	
а	Section 118-53 (d) of the City Code for each Variance.	
44	The Letter of Intent for Planning Board shall include and respond to all review guidelines in the code as follows:	
а	For Conditional Use -Section 118-192 (a)(1)-(7)	
b	CU -Entertainment Establishments - Section 142-1362 (a)(1)-(9)	
С	CU - Mechanical Parking - Section 130-38 (3)(c)(i)(1)-(2) & (4)(a)-(k)	
d	CU - Structures over 50,000 SQ.FT Section 118-192 (b) (1)-(11)	
е	CU - Religious Institutions - Section 118-192 (c) (1)-(11)	

nitials:



Planning Department, 1700 Convention Center Drive 2nd Floor Miami Beach, Florida 33139, www.miamibeachfl.gov 305.673.7550

Property Address: _____ Das Nodes

	, / (4.1.000)	
f	For Lot Splits - Section 118-321 (B) (1)-(6). Also see application instructions	
	Notes: The applicant is responsible for checking above referenced sections of the Code. If not applicable write N/A	

^{**}ADDITIONAL INFORMATION AS MAY BE REQUIRED AT THE PRE-APPLICATION MEETING

ITEM #	FINAL SUBMITTAL (via CAP) Revised and/or supplemented documents and drawings to address staff comments. Plans should be clearly labeled "Fin Submittal" and dated with Final Submittal deadline date. Upload documents online (via CAP) before 5:00 pm on final submittal deadline. Staff will review and issue a notice to propage Final submittal or to continue submittal to a future meeting if the application is found incomplete.	
45	Traffic Study, Site plan(s): This is the final traffic study including any modifications required to address comments from the City's Transportation Department. City's required permit by FDOT should be obtained prior to Final submittal (via CAP).	

ITEM #	PAPER FINAL SUBMITTAL:	Required
46	Original application with all signed and notarized applicable affidavits and disclosures.	~
47	Original of all applicable items.	~
48	One (1) signed and sealed 11"X17" bound, collated set of all the required documents.	~
49	14 collated copies of all required documents	~
50	One (1) CD/DVD with electronic copy of entire final application package (plans, application, Letter of Intent, traffic/sound study, etc.) see CD/DVD formatting attached, for instructions.	~
51	Traffic Study (Hard copy)	
52	Mailing Labels -2 sets of gummed labels and a CD including: Property owner's list and Original certified letter from provider.	~

ADDITIONAL INFORMATION AND ACKNOWLEDGEMENTS

- A. Other information/documentation required for First submittal will be identified during Pre-Application meeting but may be modified based on further analysis.
- B. It is the responsibility of the applicant to confirm that documents submitted via CAP, Paper Submittal sets (14 copies), and electronic version on CD are consistent with each other and legible.
- C. Plan revisions and supplemental documentation will not be accepted after the Final Submittal deadline
- D. All documents required for Board applications must be submitted in an electronic format (PDF) via CD in the manner prescribed herein. The CD is considered the "Formal Submission", and must include the electronic version of all hard copy documents associated with the application. A new Updated CD will be required if any modifications are made before or after hearing. Failure to comply with the aforementioned may result in a rehearing before the applicable board at the applicant's expense.
- E. Please note that the applicant will be required to submit revised plans pursuant to applicable Board Conditions no later than 60 days after Board Approval. (If applicable)

01/31/2018

Date

Annlicant's or designed's sign

nitials:__



ITEM #3—BOARD APPLICATION

MIAMI BEACH

PLANNING DEPARTMENT, 1700 CONVENTION CENTER DRIVE, 2ND FLOOR MIAMI BEACH, FLORIDA 33139, WWW.MIAMIBEACHFL.GOV 305-673-7550

LAND USE BOARD HEARING APPLICATION

THE FOLLOWING APPLICATION IS SUBMITTED FOR REVIEW AND CONSIDERATION OF THE PROJECT DESCRIBED HEREIN BY THE LAND USE BOARD SELECTED BELOW. A SEPARATE APPLICATION MUST BE COMPLETED FOR EACH BOARD REVIEWING THE PROPOSED PROJECT.

☐ BOARD OF ADJUSTMENT
☐ VARIANCE FROM A PROVISION OF THE LAND DEVELOPMENT REGULATIONS
☐ APPEAL OF AN ADMINISTRATIVE DECISION
☐ DESIGN REVIEW BOARD
☐ DESIGN REVIEW APPROVAL
☐ VARIANCE RELATED TO PROJECT BEING CONSIDERED OR APPROVED BY DRB.
X HISTORIC PRESERVATION BOARD
EX CERTIFICATE OF APPROPRIATENESS FOR DESIGN
☐ CERTIFICATE OF APPROPRIATENESS TO DEMOLISH A STRUCTURE
☐ HISTORIC DISTRICT / SITE DESIGNATION
□ VARIANCE RELATED TO PROJECT BEING CONSIDERED OR APPROVED BY HPB.
☐ PLANNING BOARD
☐ CONDITIONAL USE PERMIT
☐ LOT SPLIT APPROVAL
☐ AMENDMENT TO THE LAND DEVELOPMENT REGULATIONS OR ZONING MAP
☐ AMENDMENT TO THE COMPREHENSIVE PLAN OR FUTURE LAND USE MAP
☐ FLOOD PLAIN MANAGEMENT BOARD
☐ FLOOD PLAIN WAIVER
□ OTHER
SUBJECT PROPERTY ADDRESS: Proposed wireless small cell infrastructure on the public right of way.
Latitude: 25.860655 Longitude: -80.120643, X:985363.118066 Y: 5657911.06958
Approximate address: 132 75th St, Miami Beach, Fl 33141
Nearest Intersection: 75th Street & Collins Ave
EGAL DESCRIPTION: PLEASE ATTACH LEGAL DESCRIPTION AS "EXHIBIT A"
FOLIO NUMBER (S)Public Right of Way

1. APPLICANT: ☐ OWNER OF THE SUBJECT PROPERTY ☐ TENANT ☐ ARCHITECT ☐ LANDSCAPE ARCHITECT				
☐ ENGINEER ☐ CONTRACTOR ☑ OTHER(ir				
NAME_MOBILITIE, LLC				
ADDRESS 3475 Piedmont Rd NE, Suite 1000, Atlanta, GA, 30305	5			
BUSINESS PHONE (786) 910-4309	CELL PHONE_ (786) 910-4309			
E-MAIL ADDRESS Oraez@mobilitie.com				
OWNER IF DIFFERENT THAN APPLICANT:				
NAME Same as applicant				
ADDRESS	CELL DUONE			
BUSINESS PHONE				
E-MAIL ADDRESS				
2. AUTHORIZED REPRESENTATIVE(S): N/A				
☐ ATTORNEY:				
NAME				
ADDRESS				
BUSINESS PHONE	CELL PHONE			
E-MAIL ADDRESS				
☑ AGENT:				
NAMEOrlando Raez				
ADDRESS 3450 Lakeside Drive, Suite 301, Miramar, FL 3				
BUSINESS PHONE (786) 910-4309	CELL PHONE (786) 910-4309			
E-MAIL ADDRESS oraez@mobilite.com				
_				
CONTACT:				
NAME				
ADDRESS				
BUSINESS PHONE				
E-MAIL ADDRESS				
3. PARTY RESPONSIBLE FOR PROJECT DESIGN:				
☐ ARCHITECT ☐ LANDSCAPE ARCHITECT ☑ ENGINE	EER CONTRACTOR OTHER:			
NAME Stephen Bray	LETT LI CONTRACTOR LI CITIEN			
ADDRESS 1800 Route 34 Wall NJ 07719				
(722) 200 EC22	CELL PHONE			
E-MAIL ADDRESS sbray@kmbcompanies.com	OLLE FRIONE			
	FIIF NO			

a streetlight in the public rights of way in the City of Miami Beach in order to improve the capacity and coverage of cellular dev					
rithin the City,					
4A. IS THERE AN EXISTING BUILDING(S) ON THE SITE	□ YES	⊠ NO			
4B. DOES THE PROJECT INCLUDE INTERIOR OR EXTERIOR DEMOLITION	☐ YES	⊠ NO			
4C. PROVIDE THE TOTAL FLOOR AREA OF THE NEW BUILDING (IF APPLICABL	E) n/a	SQ. FT.			
4D. PROVIDE THE TOTAL GROSS FLOOR AREA OF THE NEW BUILDING (INCLU	DING REQUIRED P	ARKING AND ALL			
USEABLE FLOOR SPACE)		SQ. FT.			

- A SEPARATE DISCLOSURE OF INTEREST FORM MUST BE SUBMITTED WITH THIS APPLICATION IF THE APPLICANT OR OWNER IS A CORPORATION, PARTNERSHIP, LIMITED PARTNERSHIP OR TRUSTEE.
- ALL APPLICABLE AFFIDAVITS MUST BE COMPLETED AND THE PROPERTY OWNER MUST COMPLETE AND SIGN
 THE "POWER OF ATTORNEY" PORTION OF THE AFFIDAVIT IF THEY WILL NOT BE PRESENT AT THE HEARING,
 OR IF OTHER PERSONS ARE SPEAKING ON THEIR BEHALF.
- TO REQUEST THIS MATERIAL IN ALTERNATE FORMAT, SIGN LANGUAGE INTERPRETER (FIVE-DAY NOTICE IS REQUIRED), INFORMATION ON ACCESS FOR PERSONS WITH DISABILITIES, AND ACCOMMODATION TO REVIEW ANY DOCUMENT OR PARTICIPATE IN ANY CITY-SPONSORED PROCEEDINGS, CALL 305.604.2489 AND SELECT (1) FOR ENGLISH OR (2) FOR SPANISH, THEN OPTION 6; TTY USERS MAY CALL VIA 711 (FLORIDA RELAY SERVICE).

PLEASE READ THE FOLLOWING AND ACKNOWLEDGE BELOW:

- APPLICATIONS FOR ANY BOARD HEARING(S) WILL NOT BE ACCEPTED WITHOUT PAYMENT OF THE REQUIRED FEE. ALL CHECKS ARE TO BE MADE PAYABLE TO THE "CITY OF MIAMI BEACH".
- PUBLIC RECORDS NOTICE ALL DOCUMENTATION, SUBMITTED FOR THIS APPLICATION IS CONSIDERED A
 PUBLIC RECORD SUBJECT TO CHAPTER 119 OF THE FLORIDA STATUTES AND SHALL BE DISCLOSED UPON
 REQUEST.
- IN ACCORDANCE WITH THE REQUIREMENTS OF SECTION 2-482 OF THE CODE OF THE CITY OF MIAMI BEACH, ANY INDIVIDUAL OR GROUP THAT WILL BE COMPENSATED TO SPEAK OR REFRAIN FROM SPEAKING IN FAVOR OR AGAINST A PROJECT BEING PRESENTED BEFORE ANY OF THE CITY'S LAND USE BOARDS, SHALL FULLY DISCLOSE, PRIOR TO THE PUBLIC HEARING, THAT THEY HAVE BEEN, OR WILL BE COMPENSATED. SUCH PARTIES INCLUDE: ARCHITECTS, LANDSCAPE ARCHITECTS, ENGINEERS, CONTRACTORS, OR OTHER PERSONS RESPONSIBLE FOR PROJECT DESIGN, AS WELL AS AUTHORIZED REPRESENTATIVES ATTORNEYS OR AGENTS AND CONTACT PERSONS WHO ARE REPRESENTING OR APPEARING ON BEHALF OF A THIRD PARTY; SUCH INDIVIDUALS MUST REGISTER WITH THE CITY CLERK PRIOR TO THE HEARING.

FILE NO	
---------	--

- IN ACCORDANCE WITH SEC. 118-31. DISCLOSURE REQUIREMENT. EACH PERSON OR ENTITY REQUESTING APPROVAL, RELIEF OR OTHER ACTION FROM THE PLANNING BOARD, DESIGN REVIEW BOARD, HISTORIC PRESERVATION BOARD (INCLUDING THE JOINT DESIGN REVIEW BOARD/HISTORIC PRESERVATION BOARD), OR THE BOARD OF ADJUSTMENT SHALL DISCLOSE, AT THE COMMENCEMENT (OR CONTINUANCE) OF THE PUBLIC HEARING(S), ANY CONSIDERATION PROVIDED OR COMMITTED, DIRECTLY OR ON ITS BEHALF, FOR AN AGREEMENT TO SUPPORT OR WITHHOLD OBJECTION TO THE REQUESTED APPROVAL, RELIEF OR ACTION, EXCLUDING FROM THIS REQUIREMENT CONSIDERATION FOR LEGAL OR DESIGN PROFESSIONAL SERVICES RENDERED OR TO BE RENDERED. THE DISCLOSURE SHALL; (I) BE IN WRITING, (II) INDICATE TO WHOM THE CONSIDERATION HAS BEEN PROVIDED OR COMMITTED, (III) GENERALLY DESCRIBE THE NATURE OF THE CONSIDERATION, AND (IV) BE READ INTO THE RECORD BY THE REQUESTING PERSON OR ENTITY PRIOR TO SUBMISSION TO THE SECRETARY/CLERK OF THE RESPECTIVE BOARD. UPON DETERMINATION BY THE APPLICABLE BOARD THAT THE FOREGOING DISCLOSURE REQUIREMENT WAS NOT TIMELY SATISFIED BY THE PERSON OR ENTITY REQUESTING APPROVAL, RELIEF OR OTHER ACTION AS PROVIDED ABOVE, THEN (I) THE APPLICATION OR ORDER, AS APPLICABLE, SHALL IMMEDIATELY BE DEEMED NULL AND VOID WITHOUT FURTHER FORCE OR EFFECT, AND (II) NO APPLICATION FROM SAID PERSON OR ENTITY FOR THE SUBJECT PROPERTY SHALL BE REVIEWED OR CONSIDERED BY THE APPLICABLE BOARD(S) UNTIL EXPIRATION OF A PERIOD OF ONE YEAR AFTER THE NULLIFICATION OF THE APPLICATION OR ORDER. IT SHALL BE UNLAWFUL TO EMPLOY ANY DEVICE, SCHEME OR ARTIFICE TO CIRCUMVENT THE DISCLOSURE REQUIREMENTS OF THIS SECTION AND SUCH CIRCUMVENTION SHALL BE DEEMED A VIOLATION OF THE DISCLOSURE REQUIREMENTS OF THIS SECTION.
- WHEN THE APPLICABLE BOARD REACHES A DECISION A FINAL ORDER WILL BE ISSUED STATING THE BOARD'S DECISION AND ANY CONDITIONS IMPOSED THEREIN. THE FINAL ORDER WILL BE RECORDED WITH THE MIAMI-DADE CLERK OF COURTS. THE ORIGINAL BOARD ORDER SHALL REMAIN ON FILE WITH THE CITY OF MIAMI BEACH PLANNING DEPARTMENT. UNDER NO CIRCUMSTANCES WILL A BUILDING PERMIT BE ISSUED BY THE CITY OF MIAMI BEACH WITHOUT A COPY OF THE RECORDED FINAL ORDER BEING INCLUDED AND MADE A PART OF THE PLANS SUBMITTED FOR A BUILDING PERMIT.

FILE NO.

THE AFOREMENTIONED IS ACKNOWLEDGED BY: OWNER OF THE SUBJECT PROPERTY
AUTHORIZED REPRESENTATIVE
SIGNATURE:
PRINT NAME: O-lando Raez

 $NOT_{APPLICABLE}$

OWNER AFFIDAVIT FOR INDIVIDUAL OWNER

STATE OF.	
COUNTY OF	
property that is the subject of this application. (2) This a	st be complete and all information submitted in support e City of Miami Beach to enter my property for the sole
	SIGNATURE
Sworn to and subscribed before me thisday of acknowledged before me by, personally known to me and who did/did not take an o	who has produced as identification and/or is
NOTARY SEAL OR STAMP	NOTARY PUBLIC
My Commission Expires:	PRINT NAME
COUNTY OF Fulton I. Gadiel Rosario-Rivera being duly sworn, depose and certitle) of MOBILITIE, LLC (print name application on behalf of such entity. (3) This application, including sketches, data, and other supplermy knowledge and belief. (4) The corporate entity name is the subject of this application. (5) I acknowledge anoticed and heard by a land development board, the submitted in support thereof must be accurate. (6) I also the subject property for the sole purpose of posting a by law. (7) I am responsible for removing this notice and	ne of corporate entity). (2) I am authorized to file this ation and all information submitted in support of this mentary materials, are true and correct to the best of ned herein is the owner or tenant of the property that and agree that, before this application may be publicly e application must be complete and all information so hereby authorize the City of Miami Beach to enter Notice of Public Hearing on the property, as required
	SIGNATURE
	, 20 18 The foregoing instrument was acknowledged before me by on behalf of such entity, who has produced
as identification and/or is personally known to me and who did/did not ta	ke an oath.
My Commission Expires: EXPIRES GEORGIA MAY 12, 2018	Erin Esch NOTARY PUBLIC Gadiel Resario-Rivera, NRE Manager PRINT NAME
ALB COUNTY	FILE NO
. All Marie	

FILE NO._____

POWER OF ATTORNEY AFFIDAVIT

	OWEN OF ATTOMICE ATTION	<u>/11</u>
STATE OF Georgia		
COUNTY OF Fulton		
representative of the owner of the authorize Orlando Raez authorize the City of Miami Beach to	ereal property that is the s to be my representative befo enter the subject property for	certify as follows: (1) I am the owner or subject of this application.(2) I hereby the Board. (3) I also hereby the sole purpose of posting a Notice of e for removing this notice after the date of
Sworn to and subscribed before me this 18th by Gadiel Rosario-Rivera, NRE Manager	of MOBILITIE, LLC	e foregoing instrument was acknowledged before me who has produced as
identification and/or is personally known to me ar	id who did/did not take an oath.	O DAM
NOTARY SEAL OR STAMP	William E South	7
	HOTAR	NOTARY PUBLIC
My Commission Expires	EXPIRES GEORGIA MAY 12, 2018	Erin E. Scott PRINT NAME
λεο	WILL COUNTY	
^{AOT}APD	CONTRACT FOR BURGHASE	
$FLIC_{ARI}$	CONTINUE TO OTT OTTO MASE	
contract purchasers below, including ar of the contract purchasers are corpora entities, the applicant shall further disc ownership interest in the entity. If an	by and all principal officers, stock tions, partnerships, limited liabili lose the identity of the individual y contingency clause or contra	s a party to a contract to purchase the the applicant shall list the names of the cholders, beneficiaries, or partners. If any ity companies, trusts, or other corporate (s) (natural persons) having the ultimate act terms involve additional individuals, or porate entities, list all individuals and/or
NAME	-	DATE OF CONTRACT
NAME, ADDRESS, AND OFFIC	re -	10/ OF STOOK
NAME, ADDITESS, AND OF IC	,_	% OF STOCK
57		
In the event of any changes of owners this application is filed, but prior to the	hip or changes in contracts for a date of a final public hearing,	purchase, subsequent to the date that the applicant shall file a supplemental

disclosure of interest.

 $NO_{TAPPLICABLE}$

CITY OF MIAMI BEACH DEVELOPMENT REVIEW BOARD APPLICATION

DISCLOSURE OF INTEREST

1.	CORPORATION,	PARTNERSHIP	OR LIMITED	LIABILITY	COMPANY

If the property that is the subject of the application is owned or leased by a corporation, partnership, or limited liability company, list ALL of the owners, shareholders, partners, managers, and/or members, and the percentage of ownership held by each. If the owners consist of one or more corporations, partnerships, trusts, partnerships, or other corporate entities, the applicant shall further disclose the identity of the individual(s) (natural persons) having the ultimate ownership interest in the entity.*

% OF OWNERSHIP
2
5
=======================================
% OF OWNERSHIP

IF THERE ARE ADDITIONAL CORPORATE OWNERS, LIST ALL SUCH OWNERS, INCLUNG CORPORATE NAMES AND THE NAME, ADDRESS, AND PERCENTAGE OF OWNERSHIP OF EACH ADDITIONAL OWNER, ON A SEPARATE PAGE.

NOTE: Notarized signature required on page 9

FILE	NO.		
1 1144	110.		



CITY OF MIAMI BEACH DEVELOPMENT REVIEW BOARD APPLICATION DISCLOSURE OF INTEREST

2.	TRUS	TEE
4.	Inuo	

If the property that is the subject of this application is owned or leased by a trust, list any and all trustees and beneficiaries of the trust, and the percentage of interest held by each. If the owners consist of one or more corporations, partnerships, trusts, partnerships, or other corporate entities, the applicant shall further disclose the identity of the individual(s) (natural persons) having the ultimate ownership interest in the entity.*

TRUST NAME	
NAME AND ADDRESS	% INTEREST

NOTE: Notarized signature required on page 9

FILE NO._____

623	14-14-51-51-51-51-51-51-51-51-51-51-51-51-51-	WEST SHEET WAS IN			
2	CON	ADENIC	CATED	LOBBY	MOT-
U.	CON		ハーニレ	LUDDI	101.

Pursuant to Section 2-482 of the Miami Beach City Code, all lobbyists shall, before engaging in any lobbying activities, register with the City Clerk. Please list below any and all persons or entities retained by the applicant to lobby City staff or any of the City's land development boards in support of this application.

NAME		ADDRESS	PHONE #
a. NONE			
b c			
Additional names can be place	ed on a separate page a	ttached to this form.	:
securities market in the United	d States or other country, entity, consisting of mo	or of any entity, the ownershipe than 5,000 separate inter	ularly traded on an established p interests of which are held in ests, where no one person or
BOARD AND BY ANY OTHER	THE CITY SHALL BE SUE R BOARD HAVING JURISI	ES THAT (1) ANY APPROV BJECT TO ANY AND ALL CON DICTION, AND (2) APPLICANT ND ALL OTHER APPLICABLE	IDITIONS IMPOSED BY SUCH 'S PROJECT SHALL COMPLY
	APPLICA	NT AFFIDAVIT	
STATE OF Georgia			
COUNTY OF Fulton			
I, Gadiel Rosario-Rivera, be representative of the applicar including disclosures, sketches knowledge and belief.	ii. (2) This application a	all information submitted	in support of this application
Sworn to and subscribed befo acknowledged before me by, did/did not take an oath.	re me this 18th day of who has produced as	January , 2018 . identification and/or is person	The foregoing instrument was onally known to me and who
NOTARY SEAL OR STAMP	EXPIR HOTA		NOTARY PUBLIC
My Commission Expires:	EXPIR GEOR MAY 12,	GIA : Erin E. Scott	PRINT NAME

FILE NO._____



ITEM #4—LETTER OF INTENT



February 09, 2018

City of Miami Beach 1700 Convention Center Drive Miami Beach, FL 33139

RE: Board Applications for Light Pole replacements with Small-Cell Stealth Poles on the public right-of-way

Dear Board Members and City Staff:

This letter intends to serve as Mobilitie, LLC's "Letter of Intent" in regards to our proposed small-cells infrastructure on the public rights-of-way within the City of Miami Beach, FL. Mobilitie is a wireless infrastructure company that develops intelligent infrastructure solutions to densify and optimize wireless carriers services and geographic reach. Mobilitie LLC possesses a Certificate to provide Alternative Access Vendor services from the Florida Public Service Commission. Mobilitie LLC is also registered with the City of Miami Beach, pursuant to City Code Section 104-4, as a communications services provider.

Mobilitie LLC works with all wireless carriers to enhance services throughout the country. Our design optimizes the performance of wireless networks by taking into consideration customer usage behaviors, terrain, obstructions, points-of-interest, and local guidance and ordinances. Mobilitie LLC's small-cell network within the City of Miami Beach will be utilized by Sprint, a wireless carrier, to fill in network deficiencies as a result of high demand for high-speed wireless service in the City.

During pre-application meetings with the City of Miami Beach Planning Department staff, it was expressed that the City of Miami Beach had spent two years developing an acceptable stealth design with a competitor. Although there are additional costs associated with the stealth design for our company, Mobilitie, LLC decided to work cooperatively with the City of Miami Beach and integrated the stealth design for our small-cell equipment installations. Our competitor has already pulled and replaced dozens of street light poles with stealth telecommunication light poles after getting permits from the City. Mobilitie LLC is effectively proposing to do the same. As required during our meetings with Planning Department staff, we have also reserved an area inside each pole should another wireless carrier which to utilize our poles for their equipment (reserved area is marked on plans).

REQUEST FOR APPROVAL

Mobilitie respectfully requests that the City review and approve the attached applications supplemented with the enclosed information. Mobilitie values the City's input on our proposal, and will work closely with the City to address any other concerns with our proposal, such as location, height, and pole color. Mobilitie looks forward to working with the City of Miami Beach and values its partnership in order to provide your constituents and visitors with high-speed connectivity. Thank you for your attention to this matter.

Respectfully submitted,

Orlando Raez | Permitting ivianager

oraez@mobilitie.com 786 910 4309 mobile www.mobilitie.com



ITEM #5—MAILING LABELS



January 25th, 2018

City of Miami Beach 1700 Convention Center Drive Miami Beach, FL 33139

RE: Property Owners list within 375 feet of:

Subject: 132 75th Street, Miami Beach, Fl 33141

Legal Description: Public Right of Way

This is to certify that the attached ownership list, map and mailing labels are a complete and accurate representation of the real estate property and property owners within 375 feet radius of the external boundaries of the subject property listed above. This reflects the most current records on the file in Miami-Dade County Property Appraisers' Office.

Total number of property owners without repetition: 165, including 6 international

Respectfully submitted,

Orlando Raez | Permitting Manager

oraez@mobilitie.com 786 910 4309 mobile www.mobilitie.com

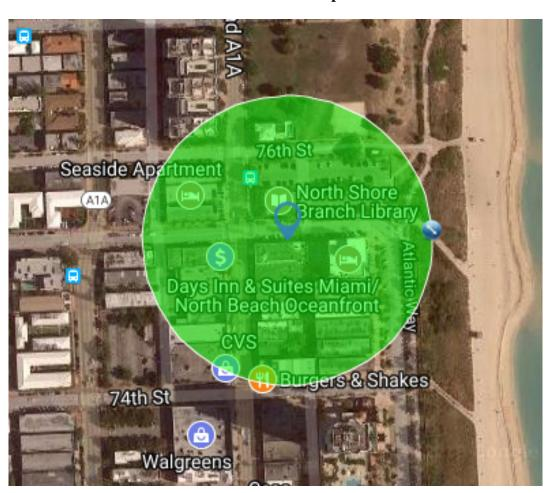


January 25th, 2018

City of Miami Beach 1700 Convention Center Drive Miami Beach, FL 33139

Subject: 132 75th St, Miami Beach, Fl 33141 Legal Description: Public Right of Way

375-Foot Radius Map



Folio	Property Owner	Address	City	State	Zip Code	Country
02-3202-035-0140	ROY PYPER	621 W 57 AVE APT#1104	VANCOUVER BC V6N 3B5		-	CANADA
02-3202-117-0200	FARHAD AMIRKHANI JTRS	1829 PADDOCK CRESENT	MISSISSAUGA ONTARIO L5L 3J5		-	CANADA
02-3202-117-0220	KEITH EXTANCE	3282 BLOOMFIELD DR	MISSISSAUGA ON L5N 6X8		_	CANADA
02-3202-117-0340	ANGELO FAZARI	123 KOOTENAY RIDGE	VAUGHAN ON L6A 2V9		_	CANADA
02-3202-117-0540	SHERIF EL MAADAWY	128 WINDERMERE	EDMONTON	AB	T6W 0S3	CANADA
		CRESCENT		Ab	1600 053	
02-3202-117-0920	STEVEN LAWLESS	1055 AVE LOUIS ST LAURENT	QUEBEC QUEBEC CANADA G1R2W8		-	CANADA
02-3202-003-0010	7450 OCEAN TERRACE LLC	1035 NORTH MIAMI AVE #201	MIAMI	FL	33136	USA
02-3202-003-0020	7436 OCEAN TERRACE LLC	1035 N MIAMI AVE STE 201	MIAMI	FL	33136	USA
02-3202-003-0040	7420 OCEAN TERRACE INVESTMENT LLC	1035 N MIAMI AVE 210	MIAMI	FL	33136	USA
02-3202-003-0050	7410 OCEAN TERRACE LLC	1035 N MIAMI AVE STE 201	MIAMI	FL	33136	USA
02-3202-003-0060	7400 OCEAN TERRACE LLC	1031 N MIAMI AVE 201	MIAMI	FL	33136	USA
02-3202-003-0070	7441 COLLINS AVE	1035 N MIAMI AVE 201	MIAMI	FL	33136	USA
02-3202-003-0090	7439 COLLINS AVE	19 NW SOUTH RIVER DR	MIAMI	FL	33128	USA
02-3202-003-0100	7433 COLLINS AVE	19 NW SOUTH RIVER DRIVE	MIAMI	FL	33128	USA
02-3202-003-0110	INVESTMENT LLC 7421 COLLINS AVE	1035 N MIAMI AVE 210	MIAMI	FL	33136	USA
02-3202-003-0120	INVESTMENT LLC 7409 COLLINS AVE	19 NW SOUTH RIVER DR	MIAMI	FL	33128	USA
02-3202-003-0130	INVESTMENT LLC	17100 COLLINS AVE STE 225		FL	33160-3675	
	GRACE FEE					
02-3202-003-0140	BANK OF AMERICA	101 N TRYON ST	CHARLOTTE	NC	28255	USA
02-3202-003-0150	KAPLAN-COLLINS INC	PO BOX 560189	MIAMI	FL	33256	USA
02-3202-003-0160	AJS COLLINS LLC	299 BROADWAY SUITE 1504	NEW YORK	NY	10007	USA
02-3202-003-0170	R K ASSOCIATES #3 INCCORP	17100 COLLINS AVE SUITE 225	SUNNY ISLES BEACH	FL	33160-3675	USA
02-3202-003-0180	C CALVIN GAETA &W DOLORES	13055 POND APPLE DR E	NAPLES	FL	34119	USA
02-3202-003-0190	GESCH INC	8777 COLLINS AVE #912	MIAMI BEACH	FL	33154	USA
02-3202-003-1250	CITY OF MIAMI BEACH	1700 CONVENTION CENTER DR	MIAMI BEACH	FL	33139-1819	USA
02-3202-004-0450	RUDY PEREZ	7605 COLLINS AVE	MIAMI BEACH	FL	33141-2122	USA
02-3202-004-1160	MUSEUM WALK APARTMENTS LLC	1680 MERIDIAN AVE # 102	MIAMI BEACH	FL	33139	USA
02-3202-007-0020	BANK OF AMERICA N.A.	101 N TRYON ST	CHARLOTTE	NC	28255	USA
02-3202-007-0020		200 76 ST UNIT 41	MIAMI BEACH		33141-2187	
	FRANK LOBRITTO			FL		
02-3202-035-0020	CARLOS PATRICIO THOMAS	411 CLEVELAND ST APT 112		FL	33755	USA
02-3202-035-0030	ELAINE & RICHARD JOHNSTON	200 76 ST #43	MIAMI BEACH	FL	33141-2187	
02-3202-035-0040	ANNE M INDRESANO	11 ROCKRIDGE RD	NATICK	MA	01760	USA
02-3202-035-0050	MAYRA GUERRA TRS	200 76 ST 45	MIAMI BEACH	FL	33141	USA
02-3202-035-0060	LILYAN L WILLIG	200 76 ST #46	MIAMI BEACH	FL	33141-5918	USA
02-3202-035-0070	NICHOLAS OBEA	200 76 ST #47	MIAMI BEACH	FL	33141	USA
02-3202-035-0080	HELEN PACHOWSKI	200 76 ST 48	MIAMI	FL	33141	USA
02-3202-035-0100	MARIA EVA SANTISI	200 76 ST UNIT 50	MIAMI BEACH	FL	33141	USA
02-3202-035-0120	ROBERT B GRAHAM TRS		MIAMI BEACH	FL	33141	USA
02-3202-035-0130	CHRISTINE SPEZZI &W	20 RAPPLEYA ST	SAYREVILLE	NJ	08872	USA
02-3202-035-0160	WENDY CICCHETTI	44 OAK ST	NEWTON UPPER FALLS	MA	02464	USA
02-3202-035-0170	ELEONORA BELLINI	200 76 ST #57	MIAMI BEACH	FL	33141	USA
02-3202-035-0180	CORRENA HOLUNGA	200 76 ST #58	MIAMI BEACH	FL	33141	USA
02-3202-035-0190	MARCEL E GUERRA	200 76 ST #59	MIAMI BEACH	FL	33141	USA
02-3202-033-0130	HELEN LEVENTIS	7600 COLLINS AVE #101	MIAMI BEACH	FL	33141-2936	
02-3202-117-0010	DANIELLE MARIE COFFEY		MONROE	NJ	08831	USA
02-3202-117-0030	ISSAM RAMES KAHHAT	7600 COLLINS AVE #103	MIAMI BEACH	FL	33141	USA
02-3202-117-0040	TUMA ASHOK K RAM	76 RUSHFIELD LANE	VALLEY STREAM	NY	11501	USA
					11581	
02-3202-117-0050	HEATHER SENDON	2 PASHA CT	NEWFOUNDLAND	NJ	07435	USA
02-3202-117-0060		48 50 WHITE ST 5FLR	NEW YORK	NY	10013	USA
02-3202-117-0070	DRCY PERAZA VENTURES LLC	719 W 51 ST	MIAMI BEACH	FL	33140	USA
02-3202-117-0080	REMO MAUTE	917 SE 6 ST	FORT LAUDERDALE	FL	33301	USA

02-3202-117-0090	KENNETH BERKLEE &W	11922 ROYCE WATERFORD CR.	TAMPA	FL	33626	USA
02-3202-117-0100	EDWIN LESCHHORN	7600 COLLINS AVE #405	MIAMI BEACH	FL	33141	USA
02-3202-117-0110	ARTUR BENCHIMOL JTRS		MIAMI BEACH	FL	33141	USA
)2-3202-117-0120	MARIA DEL CONSUELO	7855 BOULEVARD EAST APT	NORTH BERGEN	NJ	07047	USA
	ALONSO	14H				
2-3202-117-0130	DANA KRAML	820 HUDSON ST #2-5	HOBOKEN	NJ	07030	USA
2-3202-117-0140	THE BERKLEE GROUP	11922 ROYCE WATERFORD	TAMPA	FL	33626	USA
0.0000.447.0450	LLC	CIR	OD ANDUDY	NI I	00540	110 4
2-3202-117-0150	SUKHBIR S CHRAI	16 BODINE DR	CRANBURY	NJ	08512	USA
2-3202-117-0160	ARJANG MOAZZEZ NORTH BEACH CONDO	7600 COLLINS AVE #411	MIAMI BEACH	FL	33141-2936	
2-3202-117-0170	MANAGEMENT LLC	7501 IROQUOIS AVE	BALTIMORE	MD	21219	USA
2-3202-117-0180	MARIANA VITERITTE	7600 COLLINS AVE #413	MIAMI BEACH	FL	33141	USA
2-3202-117-0190	THOMAS F KNAPP	7600 COLLINS AVE 414	MIAMI BEACH	FL	33141	USA
2-3202-117-0210	ALVARO FAGGIANI	7600 COLLINS AVE 416	MIAMI BEACH	FL	33141	USA
2-3202-117-0230	KEITH THORNTON	7600 COLLINS AVE #600	MIAMI BEACH	FL	33141-2936	USA
2-3202-117-0240	GABRIEL GIORDANO &W	1456 MARSEILLE DR	MIAMI	FL	33141-	USA
2-3202-117-0250	CARLOS ADOLFO BOTERO PARIS	1701 NE 174 ST	NORTH MIAMI BEACH	FL	33162	USA
2-3202-117-0260	OCEAN BLUE UNIT 603	4250 BISCAYNE BLVD #719	MIAMI	FL	33137	USA
2 J2U2-111-U2UU	LLC	TEOU DIOUNTINE DEVD #1 19	IVII/AIVII		55151	JUA
2-3202-117-0270	DORIS VETENCOURT	2061 NW 112 AVE #133	MIAMI	FL	33172	USA
2-3202-117-0280	JOHN M RANEY	7600 COLLINS AVE #605	MIAMI BEACH	FL	33141-2939	
2-3202-117-0290	OCEAN BLUE	7600 COLLINS AVE 606	MIAMI BEACH	FL	33141	USA
	INVESTMENTS GROUP					
)2-3202-117-0300	BERNARDINO	7600 COLLINS AVE # 607	MIAMI BEACH	FL	33141-2939	USA
	MOSQUERA		.5	-	2000	
2-3202-117-0310	SUSHMA NAKRA	7600 COLLINS AVE 608	MIAMI BEACH	FL	33141	USA
2-3202-117-0320	BLUE REY LLC	6039 COLLINS AVE UNIT 937	MIAMI BEACH	FL	33140	USA
2-3202-117-0330	ZDENEK PFEFFER	7330 OCEAN TER #701	MIAMI BEACH	FL	33141	USA
2-3202-117-0350	MOHAMED NASEER	7600 COLLINS AVE #612	MIAMI BEACH	FL	33141-2939	
2-3202-117-0360	EDNA R VEGA	7600 COLLINS AVE #613	MIAMI BEACH	FL	33141	USA
2-3202-117-0370	MICHELE HASLE	171 PIER AVE #117	SANTA MONICA	CA	90405	USA
2-3202-117-0380	ELIZABETH COSTA &H	11325 NW 52 LN	DORAL	FL	33178-3508	
2-3202-117-0390	STEVEN AXELRAD	7600 COLLINS 616	MIAMI	FL	33141	USA
2-3202-117-0400 2-3202-117-0410	JEFFERY KISHEL ANTONIO R LOPEZ	2100 PARK AVE 309 PO BOX 194	MIAMI BEACH FAIRVIEW	FL NJ	33139 07022	USA
12-3202-117-0410	NAVIDICK LLC	2525 SW 3 AVE # 1504	MIAMI	FL	33129	USA
02-3202-117-0420	BRUCE GETZ &W	319 VINE ST #410	PHILADELPHIA	PA	19106	USA
2-3202-117-0430	KATHRYN	013 VIIVE 01 #410	THEADELITIA		13100	OOA
2-3202-117-0440	JEROEN BOCK	7600 COLLINS AVE 700	MIAMI BEACH	FL	33141	USA
2-3202-117-0450	AUSTRAL INTEGRAL LLC	PO BOX 266221	WESTON	FL	33326	USA
2-3202-117-0460	NOLIS ESTATES LLC	19493 40 AVE	SUNNY ISLES BEACH	FL	33160	USA
2-3202-117-0470	ISAAC J RONDON TRS	647 GRAND VIEW AVE 2	SAN FRANCISCO	CA	94114	USA
2-3202-117-0480	PATRICIA ANN HENRICH	7600 COLLINS AVE #704	MIAMI BEACH	FL	33141	USA
2-3202-117-0490	MARIA LUISA ROUCO	7600 COLLINS AVE APT 705	MIAMI	FL	33141	USA
2-3202-117-0500	LUIS E PAEZ &W	951 BRICKELL AVE # 2011	MIAMI	FL	33131	USA
2-3202-117-0510	ARMANDO O ARIAS &W	7600 COLLINS AVE #707	MIAMI BEACH	FL	33141-2939	
2-3202-117-0530	LEGON LLC	16375 NE 18 AVENUE #225	NORTH MIAMI BEACH	FL	33162	USA
2-3202-117-0540	G 2 INVESTMENT &	11200 NW 107TH ST STE 6	MIAMI	FL	33178-3298	
	MANAGEMENT INC					
2-3202-117-0550	BASIL ZOFAKIS &W	3414 WINCHESTER LN	GLENVIEW	IL	60026	USA
2-3202-117-0560	SANDRA V PAZ	7600 COLLINS AVE 712	MIAMI BEACH	FL	33141-2940	USA
2-3202-117-0570	JAMES IVO ALMULI	7600 COLLINS AVE 713	MIAMI BEACH	FL	33141	USA
2-3202-117-0580	MARIELZA LLC	7600 COLLINS AVE 714	MIAMI BEACH	FL	33141	USA
2-3202-117-0590	ROSSANA MAROLDA	7600 COLLINS AVE #715	MIAMI BEACH	FL	33141	USA
2-3202-117-0600	COMPANIA DE	7600 COLLINS AVE UNIT 716	MIAMI BEACH	FL	33141	USA
	INVERSIONES LLC					
2-3202-117-0610	MARCELA ORREGO	7600 COLLINS AVE #717	MIAMI BEACH	FL	33141-2940	
2-3202-117-0620	JONAS BUZAS	7600 COLLINS AVE # 718	MIAMI BEACH	FL -	33141	USA
2-3202-117-0630	HELEN BRUNNER DECASTRIS	725 NE 113 ST	MIAMI	FL	33161	USA
2-3202-117-0640	LOUIS SPENTZOS	34 WESCOTT DR	SOUTH BARRINGTON	IL	60010	USA
02-3202-117-0650	STAVRO PAPADATO	7600 COLLINS AVE #901	MIAMI BEACH	FL	33141	USA
	PAPADATO			-		
2-3202-117-0660	LOURDES ALFONSO	7600 COLLINS AVE 902	MIAMI BEACH	FL	33141	USA
2-3202-117-0670	DAVID BORKOWSKI &	7600 COLLINS AVE # 903	MIAMI BEACH	FL	33141-2940	
2-3202-117-0680	BRENDAN P BONNER	7600 COLLINS AVE #904	MIAMI BEACH	FL	33141-2940	
2-3202-117-0690	STEVEN M FLYNN	PO BOX 658	ORLEANS	MA	02653	USA
2-3202-117-0700	TIMOTHY J O BRIEN	7330 OCEAN TER # 2101	MIAMI BEACH	FL	33141	USA

02-3202-117-0720	SONIA MONIQUE ROZNOWICZ DIDIER	7600 COLLINS AVE 908	MIAMI	FL	33141	USA
00 0000 447 0700		7000 COLLING AVE #000	MIAMIDEACH		33141-2940	LICA
02-3202-117-0730	ROBERT PARIENTE	7600 COLLINS AVE #909	MIAMI BEACH	FL		_
)2-3202-117-0740	FLORIDA INVESTMENT PROPERTIES LLC	1111 SW 1 AVE # 2517	MIAMI	FL	33130	USA
)2-3202-117-0750	JOHNEL MECIAS	15757 PINES BLVD #196	PEMBROKE PINES	FL	33027	USA
2-3202-117-0760	ROCIO GORIS	1260 NE 96 ST	MIAMI SHORES	FL	33138	USA
2-3202-117-0770	BOTTIROLI INC	130 NE 202 TER # S-22	MIAMI	FL	33179	USA
2-3202-117-0780	RAUL RUBIO	7600 COLLINS AVE #915	MIAMI BEACH	FL	33141	USA
02-3202-117-0790	GENE GUTMAN &W LOREN	1228 BURNETT RD	HUNTINGDON VALLEY	PA	19006	USA
22 2202 447 0000		7000 COLLING AVE 4000	MIAMIDEACH		224.44	LICA
02-3202-117-0800	RAFAELA DULANTO	7600 COLLINS AVE 1000	MIAMI BEACH	FL	33141	USA
02-3202-117-0810	GUY MINEAU JTRS	7600 COLLINS AVE #1001	MIAMI BEACH	FL	33141	USA
)2-3202-117-0820	JOHN E MERCADO	2017 CARTER MILL WAY	BROOKEVILLE	MD	20833	USA
)2-3202-117-0830	EDWARD M MILLER	7600 COLLINS AVE UNIT #1003	MIAMI BEACH	FL	33141	USA
)2-3202-117-0840	RANDALL ROBERTS &W LILLIE	7600 COLLINS AVE 1004	MIAMI	FL	33141-2937	USA
02-3202-117-0850	ANALYS MARQUEZ	7600 COLLINS AVE # 1005	MIAMI BEACH	FL	33141	USA
						_
02-3202-117-0860	MARIO PELOSI	7600 COLLINS AVE #1006	MIAMI BEACH	FL	33141-2937	
02-3202-117-0870	WENDY CRESSEY JTRS	519 HARRISON AVE #D312	BOSTON	MA	02118	USA
02-3202-117-0880	ABDULLAH AL HADDAD	4281 SW 15th St	Miami	FL	33134-3805	
)2-3202-117-0890	JOSE LUIZ VONZUBEN	7600 COLLINS AVE UNIT 1009	MIAMI BEACH	FL	33141	USA
02-3202-117-0900	ELIZABETH GARCIA	7600 COLLINS AVE #1010	MIAMI BEACH	FL	33141-2937	USA
02-3202-117-0910	CHARLES HOLLEY	9230 WATERFOWL FLYWAY	CHESTERFIELD	VA	23838	USA
02-3202-117-0930	CHARLES E FORSDAHL JR	73 DOGWOOD DR	OAKLAND	NJ	07436	USA
02-3202-117-0940	TYLER MITCHELLE	7600 COLLINS AVE # 1200	MIAMI BEACH	FL	33141	USA
02-3202-117-0950	JONES MARIA R URQUIAGA JTRS	7531 SW 89 AVE	MIAMI	FL	33173	USA
02-3202-117-0960	GARY LEBOWITZ	7600 COLLINS AVE # 1202	MIAMI BEACH	FL	33141	USA
02-3202-117-0970	VICTOR ALTOMARE JTRS	7600 COLLINS AVE UNIT 1203	MIAMI BEACH	FL	33141	USA
02-3202-117-0980	GG207 LLC	19300 NE 22 AVE	MIAMI	FL	33180	USA
02-3202-117-0990		104 PONTIAC LN	SAN ANTONIO	TX	78232	USA
02-3202-117-0990	AMBER EICHNER	7600 COLLINS AVE #1206	MIAMI	FL	33141-2938	_
						_
02-3202-117-1010	THOMAS A ROLSTON JR	7600 COLLINS AVE 1207	MIAMI BEACH	FL	33141	USA
02-3202-117-1020	RITA T HERNANDEZ TRS	7600 COLLINS AVE #1208	MIAMI	FL	33141	USA
02-3202-117-1030	PABLO F YANEZ &W	7600 COLLINS AVE #1209	MIAMI BEACH	FL	33141-2937	
02-3202-117-1040	LINDOMAR RIBEIRO DA SILVA	406 FOX HILL DR	CALVERTON	NY	11933-9507	USA
02-3202-130-0010	GISELA VANNAY	1643 BRICKELL AVE # 2805	MIAMI	FL	33131	USA
02-3202-130-0020	CHARLES CISNEROS	7792 NW 54 ST	DORAL	FL	33166	USA
02-3202-130-0030	MIRNA G ESCALONA	7330 BYRON AVE #1	MIAMI	FL	33141-2746	
02-3202-130-0040	ALLAN YEAMAN	1610 LENOX AVE	MIAMI	FL	33131	USA
02-3202-130-0040	BORN PROPERTIES LLC	90 LACKAWANNA TRAIL	SUFFERN	NY	10901	USA
02-3202-130-0050	TAL SIMHONI	7435 HARDING AVE #203	MIAMI BEACH	FL	33141	USA
02-3202-130-0070	HUGO A SILVESTRI	5030 SW 10 ST	FT LAUDERDALE	FL	33317	USA
02-3202-130-0090	CRANEADOS LLC	1940 NW 93 AVE	DORAL	FL	33172	USA
02-3202-130-0100	ALEJANDRO MOLINA &W	7435 HARDING AVE #205	MIAMI	FL	33141-2747	USA
02-3202-130-0110	ADRIEL CACERES	7540 BOUNTY AVE	NORTH BAY VILLAGE	FL	33141	USA
02-3202-130-0120	SOLFLOR HARDING LLC	9820 SW 123 ST	MIAMI	FL	33176	USA
02-3202-130-0140	MIMO 207 LLC	7792 NW 54 ST	DORAL	FL	33166	USA
02-3202-130-0150	JENNIFER A CORDO	8943 SW 178 TER	PALMETTO BAY	FL	33157	USA
02-3202-130-0160	MIMO208 LLC	7792 NW 54 ST	DORAL	FL	33166	USA
02-3202-130-0100	ORIT SIMHONI	11370 KING GEORGE DR	SILVER SPRING	MD	20902	USA
02-3202-130-0180	HUGO H SIFUENTES	7445 HARDING AVE #209	MIAMI BEACH	FL	33141	USA
02-3202-130-0190	PAUL REYNOLDS	3155 RAMON RD 404	PALM SPRINGS	CA	92264	USA
02-3202-130-0200	ERIK D GOLDMAN	7445 HARDING AVE #210	MIAMI	FL	33151	USA
02-3202-130-0210	HENA AGUIRRE & MAX A VARGAS	1221 VENETIA AVE	CORAL GABLES	FL	33134-2333	USA
02-3202-130-0220	MARIELA SIMEONOVA	1324 NE 181 ST	NORTH MIAMI BEACH	FL	33162-1328	USA
02-3202-130-0230	HOSSNI LLC	7135 COLLINS AVE # 1806	MIAMI BEACH	FL	33141	USA
02-3202-130-0250	RAUL CONCEPCION	18809 SW 80 CT	CUTLER BAY	FL	33157	USA
						USA
JZ-JZUZ-1JU - UZ <i>1</i> U	LILIAN VIDELA PEREZ	8420 BYRON AVE #11	MIAMI BEACH	FL	33141	USA
02-3202-130-0270	MARISEL SANTANA	1510 91 ST	NORTH BERGEN	NJ 	07047	



Item #9—Architectural Plans and Exhibits

9a: Cover Sheet with bullet point scope of work, clearly labeled "First Submittal" and dated with First Submittal deadline date.

9d: Location Plan, Min 4"x6" Color Aerial 1/2 mile radius, showing name of streets and project site identified.

9h: Site Plan (fully dimensioned with setbacks, existing and proposed, including adjacent right-of-way widths).

9i: Current color photographs, dated, Min 4"x 6" of project site and existing structures (no Google images)

9n: Specifications of pole and equipment

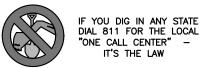
90: Proposed elevations, materials, and finishes noted

SITE ID-CANDIDATE LETTER/CASCADE ID-CANDIDATE LETTER: 9FLB003808E/MI90XSK83E

LATITUDE/LONGITUDE: 25.860655/-80.120643

CROSS STREET:

75TH ST & COLLINS AVE/FLORIDA A1A



THE UTILITIES SHOWN HEREIN ARE FOR THE CONTRACTORS CONVENIENCE ONLY. THERE MAY BE OTHER UTILITIES NOT SHOWN ON THESE PLANS. THE ENGINEER/SURVEYOR ASSUMES NO RESPONSIBILITY FOR THE LO-CATIONS SHOWN AND IT SHALL BE THE CONTRACTOR'S RESPONSIBILITY TO VERIFY ALL THE UTILITIES WITHIN THE LIMITS OF THE WORK. ALL DAMAGE MADE TO THE (E) UTILITIES BY THE CONTRACTOR'S NALL BE THE SOLE RESPONSIBILITY OF THE CONTRACTOR.

CITY, STATE, ZIP: MIAMI BEACH, FL 33141

GENERAL CONTRACTOR IS REQUIRED TO CROSS CHECK COORDINATES. EXHIBIT PHOTO, AERIAL PHOTO AND SITE PLAN TO ENSURE PROPER POLE LOCATION PRIOR TO BREAKING GROUND. CONCERNS OR QUESTIONS SHOULD BE IMMEDIATELY DIRECTED TO ASSIGNED MOBILITIE CM.

GENERAL NOTES

THE FACILITY IS UNMANNED AND NOT FOR HUMAN HABITATION. A TECHNICIAN WILL VISIT THE SITE AS REQUIRED FOR ROUTINE MAINTENANCE. THE PROJECT WILL NOT RESULT IN ANY SIGNIFICANT DISTURBANCE OF EFFECT ON DRAINAGE; NO SANITARY SEWER SERVICE, POTABLE WATER OR TRASH DISPOSAL IS REQUIRED AND NO COMMERCIAL SIGNAGE IS (N).

SITE INFORMATION			
SITE ID:	9FLB003808E		
CASCADE ID:	MI90XSK83E		
LATITUDE:	25.860657		
LONGITUDE:	-80.120651		
CROSS STREET:	75TH ST & COLLINS AVE/FLORIDA A1A		
CITY, STATE, ZIP:	MIAMI BEACH, FL 33141		
COUNTY:	MIAMI-DADE COUNTY		
JURISDICTION:	MIAMI BEACH CITY		
PROPERTY OWNER:	PUBLIC RIGHT-OF-WAY		
APPLICANT:	MOBILITIE, LLC 3475 PIEDMONT ROAD NE, SUITE 1000 ATLANTA, GEORGIA 30305 PHONE: (312) 638-5400		

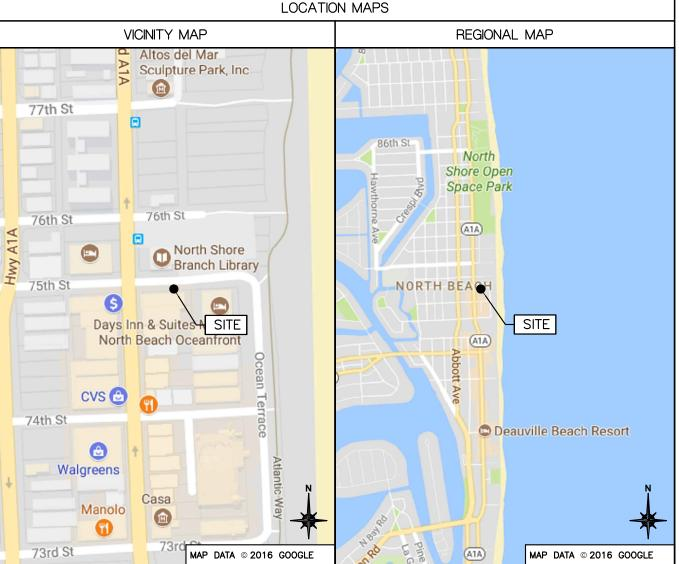
ENGINEER

KMB DESIGN GROUP, LLC 1800 ROUTE 34, SUITE 209

FOR QUESTIONS EMAIL: DESIGNTEAM@KMBDG.COM TEL: (732) 280-5623 FAX: (732) 280-3980 www.KMBDG.com

DO NOT SCALE DRAWINGS

CONTRACTORS SHALL VERIFY ALL PLANS, (E) DIMENSIONS & FIELD CONDITIONS ON THE JOB SITE & SHALL IMMEDIATELY NOTIFY THE ARCHITECT/ENGINEER IN WRITING OF ANY DISCREPANCIES BEFORE PROCEEDING WITH THE WORK OR BE RESPONSIBLE FOR SAME.



PROJECT DESCRIPTION

END USER PROPOSES TO REPLACE EXISTING STEEL POLE AND INSTALL EQUIPMENT ON A NEW STEEL POLE WITHIN AN EXISTING RIGHT-OF-WAY.
THE SCOPE WILL CONSIST OF THE FOLLOWING:

HE SCOPE WILL CONSIST OF THE FOLLOWING:

REMOVE EXISTING STEEL LIGHT POLE
 INSTALL A NEW GALVANIZED STEEL STEALTH LIGHT POLE
 WITH PROPOSED BACKHAUL TRANSPORT EQUIPMENT

CODES

2017 FLORIDA BUILDING CODE, 6TH EDITION NATIONAL ELECTRICAL SAFETY CODE TIA/EIA-222-G-2 OR LATEST EDITION LOCAL BUILDING/PLANNING CODE

DRAWING INDEX			
SHEET NO:	SHEET TITLE		
T-1	TITLE SHEET		
SP-1	EXHIBIT PHOTO & SITE PLAN		
SP-2	UTILITY SITE PLAN		
SP-3	ENLARGED SITE PLAN		
EV-1	ELEVATIONS		
EV-2	ELEVATIONS		
PL-1	PLUMBING & RISER DIAGRAM		
EQ-1	EQUIPMENT DETAILS		
EQ-2	EQUIPMENT DETAILS		
EX-1	EXCAVATION DETAILS		
E-1	ELECTRICAL DETAILS		
G-1	GROUNDING DETAILS		
S-1	FOUNDATION DETAILS		
TC-1	VEHICULAR TRAFFIC CONTROL PLAN		
TC-2	PEDESTRIAN TRAFFIC CONTROL PLAN		
GN-1	GENERAL NOTES		
GN-2	GENERAL NOTES		
GN-3	GENERAL NOTES		
ATTACHED	SITE SURVEY		


mobilitie

FINAL SUBMITTAL 3/2/2018

FIRST SUBMITTAL 2/12/2018

PROJECT NO:	9FLB003808E
DRAWN BY:	RC
CHECKED BY:	SJB

H	О	01-09-18	REVISION
П	C	11-28-17	REVISION
П	В	10-15-17	REVISION
н	A	09-03-17	FOR CLIENT REVIEW



PERSON, UNLESS THEY ARE ACTING UNDER THE DIRECTION OF A LICENSED PROFESSIONAL ENGINEER, TO ALTER THIS DOCUMENT

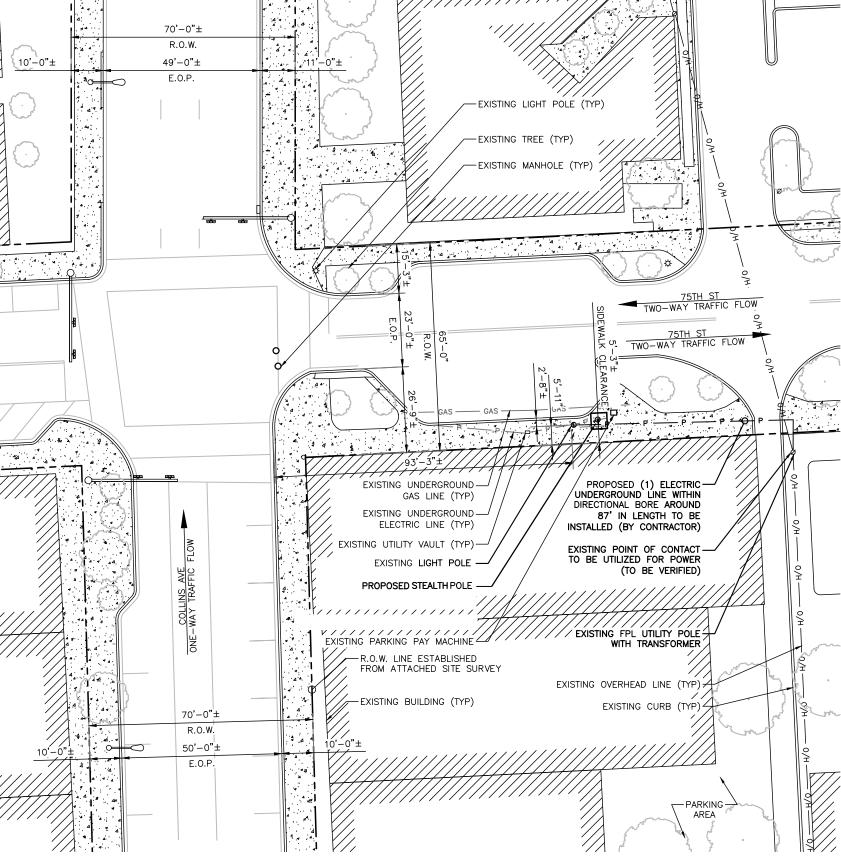
MI90XSK83E MIAMI BEACH, FL 33141 REPLACEMENT 24'-6" STEEL POLE

TITLE SHEET

SHEET NUMBER







N. N.

NOTE:

1. ALL DAMAGED AREAS SHALL BE RESTORED TO EQUAL OR BETTER CONDITION.

2. ALL ITEMS AND DIMENSIONS SHOULD BE VERIFIED IN THE FIELD.

3. GENERAL CONTRACTORS ARE REQUIRED TO CROSS CHECK COORDINATES,
AERIAL PHOTO AND SITE PLAN TO ENSURE PROPER POLE LOCATION PRIOR TO
BREAKING GROUND. CONCERNS OR QUESTIONS SHOULD BE IMMEDIATELY
DIRECTED TO THE ASSIGNED MOBILITIE CM.

SITE PLAN

SCALE: 1" = 30'-0" (1" = 15'-0" ON 24"x36" SHEET)


mobilitie

 PROJECT NO:
 9FLB003808E

 DRAWN BY:
 RC

 CHECKED BY:
 SJB

lí	6	01-09-18	REVISION
П	С	11-28-17	REVISION
П	В	10-15-17	REVISION
ı	٨	09-03-17	FOR CLIENT REVIEW



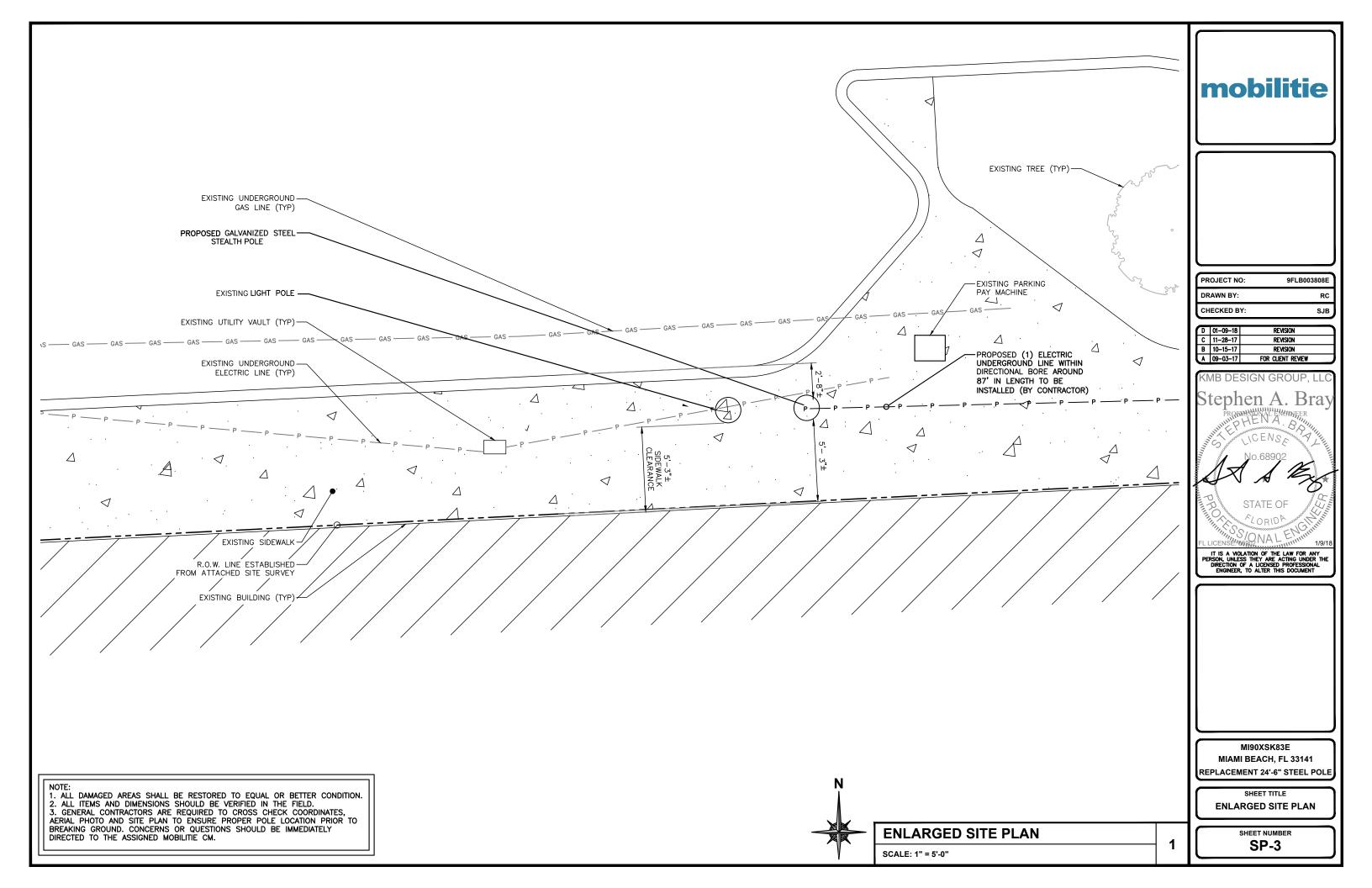
IT IS A VIOLATION OF THE LAW FOR ANY PERSON, UNLESS THEY ARE ACTING UNDER THE DIRECTION OF A LICENSED PROFESSIONAL ENGINEER, TO ALTER THIS DOCUMENT

MI90XSK83E MIAMI BEACH, FL 33141 REPLACEMENT 24'-6" STEEL POLE

EXHIBIT PHOTO & SITE PLAN

SHEET NUMBER

3



mobilitie NOTE: POLE FINISH: GALVANIZED PER ASTM123 AND POWDER COATED (COLOR TBD.) 30'-10 1/4" 30'-10 1/4" CABLE CONCEALMENT SHROUD PROJECT NO: 9FLB003808E 27'-8 1/4" DRAWN BY 27'-8 1/4" RAD CENTER RAD CENTER SJB REVISION C 11-28-17 24'-6 1/4" REVISION A 09-03-17 FOR CLIENT REVIEW SINGLE ION-M-SECTION -DIPLEXER/SPLITTER MOUNTING-Stephen A. Bray 20'-1/2" SINGLE ION-M SECTION RESERVED CARRIER © OF (N) UE RELAY = $\pm 17'-6"$ COLLOCATION SPACE \mathbb{Q} OF (N) UE RELAY = $\pm 17'-6"$ B/ OF (N) UE RELAY = $\pm 17'-0$ " B/ OF (N) UE RELAY = $\pm 17'-0''$ (15'-11 1/4" 15'-11 1/4" STATE OF √ OF (N) RADIO HEAD = ±15'-0" \bigcirc OF (N) RADIO HEAD = $\pm 15'-0"$ S/ONAL IT IS A VIOLATION OF THE LAW FOR ANY PERSON, UNLESS THEY ARE ACTING UNDER THE DIRECTION OF A LICENSED PROFESSIONAL ENGINEER, TO ALTER THIS DOCUMENT POLE WIDTH =14"ø-POLE WIDTH =14"ø \mathbb{Q} OF (N) AC DISTRIBUTION BOX = $\pm 11'-0$ " \mathbb{Q} OF (N) AC DISTRIBUTION BOX = $\pm 11'-0''$ INTEGRATED BASE/ POWER SECTION WITH INTERNAL -SPACE TO MOUNT ELECTRICITY METER (SUBJECT TO LOCAL POWER COMPANY APPROVAL) AT 5'-3" CL
(BY OTHERS), DISCONNECT (BY OTHERS) & BATTERY BACKUP EQUIPMENT (BY OTHERS) \sqrt{Q} OF (N) DISCONNECT = $\pm 7'-0''$ \mathbb{Q} OF (N) DISCONNECT = $\pm 7'-0"$ \bigcirc OF (N) METER = $\pm 5'-0"$ \mathbb{Q} OF (N) METER = $\pm 5'-0"$ -GROUT (BY OTHERS) **NEW BACK VIEW** GROUT (BY OTHERS)-NEW SIDE VIEW (N) POLE FOUNDATION--EXISTING GRADE IS CONCRETE EXISTING GRADE IS CONCRETE-0", MI90XSK83E MIAMI BEACH, FL 33141 (N) POLE FOUNDATION REPLACEMENT 24'-6" STEEL POLE 1. ALL HARDWARE SHALL BE STAINLESS STEEL. 2. ALL CABLES SHALL BE SECURED TO POLE EVERY 36" OR LESS. 3. LIGHTNING RODS SHALL BE INCLUDED AS REQUIRED. **POLE ELEVATIONS** NOTE: REFER TO STRUCTURAL ANALYSIS REPORT 4. STRUCTURAL BACKFILL TO BE COMPACTED IN 6" MAXIMUM LAYERS TO 95% OF CONTENT IN ACCORDANCE WITH ASTM D698. ADDITIONALLY, STRUCTURAL BACKFILL MUST HAVE A MINIMUM COMPACTED UNIT MI9OXSK83E (SEPARATE DOCUMENT) FOR ADDITIONAL STRUCTURAL INFORMATION. **POLE ELEVATIONS** SHEET NUMBER 1 EV-1 WEIGHT OF 100 POUNDS PER CUBIC FOOT (16kN/m3) SCALE: 1" = 5'

NOTE: NOTE: ALL CABLING, EQUIPMENT AND APPURTENANCES TO BE INSTALLED INTERNAL TO STEALTH POLE

NOTE: CABLING DIAGRAM IS FOR CLARITY OF CABLE ROUTE AND TERMINATION ONLY. CONTRACTOR SHALL INSTALL CABLES WITH MINIMAL VISUAL IMPACT ON REPLACEMENT GALVANIZED STEEL STEALTH LIGHT POLE. SEE ELEVATION DRAWING FOR EQUIPMENT AND ANTENNA

CABLING NOTES:

(2) (N) 1/2" DIA. COAX-CABLES ROUTED INSIDE

(N) 3/4" DIA. SCH. 40 PVC-CONDUIT RISER ATTACHED TO

(N) UE RELAY

(N) GPS UNIT-

(N) RADIO HEAD-

(N) DISCONNECT

REPLACEMENT POLE-

(N) POWER CABLE TO BE-

ROUTED IN FLEX CONDUIT INSIDE

(N) 2" CONDUIT SCH. 40 PVC

CONDUIT BELOW GRADE FOR

CONCRETE FOUNDATION TO BE UTILIZED PENDING

(N) METER

POLE

REVIEW

GRADE

0

(N) POWER CABLE TO BE-ROUTED IN FLEX CONDUIT INSIDE POLE

(N) AC DISTRIBUTION PANEL

- A) WOOD, CONCRETE AND EXISTING METALLIC POLES I) FROM GRADE LINE TO 11'-0" ABOVE GRADE, ALL CABLES/CONDUCTORS EXCEPT GROUNDING CONDUCTOR MUST RUN IN RIGID GALVANIZED STEEL CONDUIT (RGS)
- II) GROUNDING CONDUCTORS IN EXPOSED LOCATIONS MUST BE INSTALLED IN PVC.
- III) IN EARTH INSTALL PVC CONDUIT FOR BACKHAUL AND ELECTRICAL SERVICE. TRANSITION TO RGS AT GRADE LINE.
- IV) ABOVE 11'-0" ALL CABLES (POWER, ETHERNET, COAXIAL) MUST RUN IN PVC UTILITY POLE RISER.
- (1) AT MAJOR EQUIPMENT, EXTEND UTILITY DUCT ÍMMEDIATELY ADJACENT TO THE EQUIPMENT. INSTALL CABLES IN THE UTILITY POLE RISER CREATING CABLE DRIP LOOPS NOT LESS THAN THE CABLE BENDING RADIUS.
- (2) INSIDE THE UTILITY POLE RISER, UTILIZE 1/2" COAX BLOCKS WITH LAG SCREWS TO SUPPORT COAX, RADIO AND MW POWER, RF COAX, AND ETHERNET CABLES TO WITHIN 12" OF THE EQUIPMENT BEING SERVED AND ON INTERVALS NOT
- V) FOR UNDERGROUND HFC/PUBLIC BACKHAUL, ROUTE ETHERNET CABLE IN CONDUIT UP THE POLE AND ENTER THE UTILITY POLE RISER. SEAL EXPOSED END OF CONDUIT WITH A CABLE TERMINATION FITTING.
- VI) BY APPROVAL IN SELECT CASES LIQUID-TIGHT FLEXIBLE METALLIC CONDUIT (LFMC) MAY BE USED IN LENGTHS NOT TO EXCEED 36" TO EXTEND THE ELECTRICAL SERVICE CONDUIT TO THE AC DISTRIBUTION BOX. EXAMPLE: UTILITY-REQUIRED DISCONNECT ON POLE W/ AC DISTRIBUTION BOX ON OPPOSITE SIDE OF POLE. NOT REQUIRED FOR COAX.
- I) PROCURE NEW POLES WITH SUITABLE HAND HOLES SUCH THAT HAND HOLES EXIST AT ALL EQUIPMENT LOCATIONS.
- (1) WITH CLIENT APPROVAL IN SELECT CASES TO FACILITATE IMPROVED APPEARANCE, 1/8" COAXIAL CABLES MAY BE "SUPERFLEX" IN LIEU OF LDF-4.
- II) WHERE POSSIBLE, INSTALL POLE BASE SUCH THAT THE ELECTRICAL FEED AND BACKHAUL (IF UNDERGROUND) CIRCUIT ENTER THE POLE THROUGH THE POLE BASE. IF A DISCONNECTING MEANS SEPARATE FROM THE AC DISTRIBUTION BOX IS REQUIRED BY JURISDICTION OR UTILITY, WITH APPROVAL IN SELECT CASES LIQUID-TIGHT FLEXIBLE METALLIC CONDUIT (LFMC) MAY BE USED IN LENGTHS NOT TO EXCEED 36" TO EXTEND THE ELECTRICAL SERVICE CONDUIT TO THE AC DISTRIBUTION BOX.

			BILL OF MATERIALS				
QTY.	DESCRIPTION	MANUFACTURER	MODEL NUMBER	AZIMUTH	CABLE	DIMENSIONS (HxWxD)	WEIGHT
1	ANTENNA	ALPHA WIRELESS	AW3477-S	TBD	12'-6"±	30.7" X 4.7" DIAMETER	7 LBS
1	UE RELAY	AIRSPAN	iR460-SPB-ST-1-P-0	TBD	3'±	13" X 7" DIAMETER	8.8 LBS
-	_	_	_	-	-	ı	_
1	GPS	TALLYSMAN	GPS-ANT-3	_	-	2" X 2.6" DIAMETER	0.3 LBS
1	RADIO	AIRSPAN	AH4000	_	3'±	20.3" X 10.3" X 8.3"	42 LBS
-	_	-	_	_	-	ı	-
1	AC DISTRIBUTION PANEL	TRANSTECTOR	1101-1207-1012	_	1'±	12" X 12" X 4"	17 LBS
1	NEMA TYPE-3R DISCONNECT	SIEMENS	GF222NR (EXAMPLE)	_	1'±	15.45" X 8.7" X 5.95"	14 LBS
1	METER SOCKET	MILBANK	U4801-XL-5T9 (EXAMPLE)	_	105'±	19" X 13" X 4.84"	21 LBS

RFDS REVISION TYPE: NOT FINAL RFDS REVISION NUMBER: RFDS REVISION TIMESTAMP:

BII	L OF	MA	TFR	ΙΔΙ 🤉
	.L VI		$I \vdash I \setminus I$	$I \cap L \setminus$


SCALE: NOT TO SCALE

PROJECT NO: 9FLB003808E DRAWN BY CHECKED BY SJB

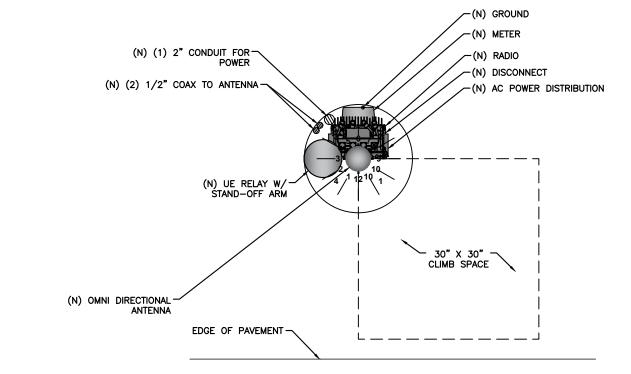
2

mobilitie

1	D	01-09-18	REVISION
Н	С	11-28-17	REVISION
Н	В	10-15-17	REVISION
Ц	A	09-03-17	FOR CLIENT REVIEW
	-		



IT IS A VIOLATION OF THE LAW FOR ANY PERSON, UNLESS THEY ARE ACTING UNDER THE DIRECTION OF A LICENSED PROFESSIONAL ENGINEER, TO ALTER THIS DOCUMENT



MI90XSK83E MIAMI BEACH, FL 33141 REPLACEMENT 24'-6" STEEL POLE

PLUMBING & RISER DIAGRAM

SHEET NUMBER PL-1

3

PLUMBING DIAGRAM

SCALE: NOT TO SCALE

RISER ORIENTATION DIAGRAM

SCALE: NOT TO SCALE

REINFORCED CONCRETE NOTES:

- 1. ALL CONCRETE WORK SHALL BE IN ACCORDANCE WITH THE ACI 301, ACI 318, ACI 336, ASTM A184, ASTM A185 AND THE DESIGN & CONSTRUCTION SPECIFICATION FOR CAST-IN-PLACE CONCRETE.
- 2. ALL SITECAST CONCRETE SHALL HAVE A MINIMUM COMPRESSIVE STRENGTH OF 3000 PSI WITHIN 28 DAYS. CONTINUOUS INSPECTION AND TESTING IS NOT REQUIRED. THE CONTRACTOR MAY SUBSTITUTE 5000 PSI FOR HIGH

SLUMP - 4" MIN. / 6" MAX. AIR ENTRAINMENT - 2% TO 3% BY VOLUME

CLASSES OF CONCRETE

CLASS	28 DAY STRENGTH (PSI)	MAX. WATER/CEMENT RATIO	PLACEMENT LOCATION
	(/	101110	

TYPE 1

3000

ALL LOCATIONS

NORMAL

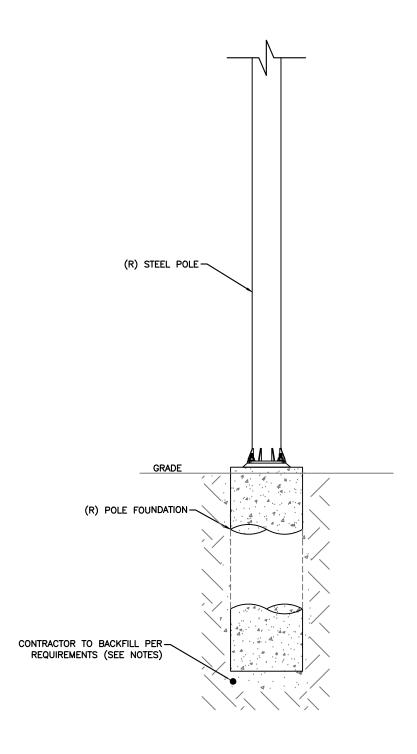
- 3. REINFORCING STEEL SHALL CONFORM TO ASTM A615, GRADE 60, DEFORMED UNLESS NOTED OTHERWISE. WELDED WIRE FABRIC SHALL CONFORM TO ASTM A185 WELDED STEEL FABRIC UNLESS OTHERWISE NOTED. SPLICES FOR REBAR SHALL BE CLASS 'B' AND ALL HOOKS SHALL BE STANDARD, UNO. STAGGER SPLICES UNO. LAPS FOR WELDED WIRE FABRIC SHALL BE AT LEAST TWO FULL MESHES, UNO.
- 4. THE FOLLOWING MINIMUM CONCRETE COVER SHALL BE PROVIDED FOR REINFORCING STEEL UNLESS OTHERWISE NOTED ON DRAWINGS:

CONCRETE CAST AGAINST EARTH	3"
CONCRETE EXPOSED TO EARTH OR WEATHER	
#6 AND LARGER	2"
#5 AND SMALLER & W.W.F	

- 5. MAXIMUM COARSE AGGREGATE SIZE SHALL BE 3/4".
- 6. INSTALLATION OF CONCRETE ANCHORS SHALL BE IN ACCORDANCE WITH THE MANUFACTURER'S WRITTEN SPECIFICATIONS. THE ANCHOR BOLTS, DOWEL, OR RODS SHALL CONFORM TO THE ANCHOR MANUFACTURER'S SPECIFICATIONS FOR MATERIAL STRENGTH, EMBEDMENT DEPTH, SPACING, AND EDGE DISTANCE OR AS DETAILED ON THE DRAWINGS. NO REBAR SHALL BE CUT WITHOUT PRIOR ENGINEERING APPROVAL WHEN DRILLING HOLES IN CONCRETE. EXPANSION BOLTS SHALL BE PROVIDED BY RAMSET/REDHEAD, HILTI OR APPROVED EQUAL. IF THE MANUFACTURER'S SPECIFICATIONS AND DETAILS ARE FOUND TO CONFLICT WITH THAT SHOWN HEREIN, THE ENGINEER SHALL BE NOTIFIED IMMEDIATELY.
- 7. MECHANICAL VIBRATION IS REQUIRED ON ALL SLABS TO REDUCE THE HONEYCOMB EFFECT UNLESS OTHERWISE DIRECTED BY THE CONSTRUCTION
- 8. THE CONTRACTOR SHALL VERIFY ALL ELECTRICAL CONDUIT SIZES AND PENETRATION LOCATION PRIOR TO POURING THE SLAB. REFER TO SHELTER MANUFACTURER'S SPECIFICATIONS FOR ADDITIONAL INFORMATION.
- 9. ALLOWABLE SOIL PRESSURE = 2500 PSF (ASSUMED).

NOTE: SEE GN-3 FOUNDATION, EXCAVATION AND BACKFILL FOR ADDITIONAL NOTES.


REFER TO STRUCTURAL ANALYSIS REPORT (SEPARATE DOCUMENT) FOR ADDITIONAL STRUCTURAL INFORMATION.





9FLB003808E PROJECT NO: DRAWN BY CHECKED BY: SJB

О	01-09-18	REVISION
С	11-28-17	REVISION
В	10-15-17	REVISION
	09-03-17	FOR CLIENT REVIEW



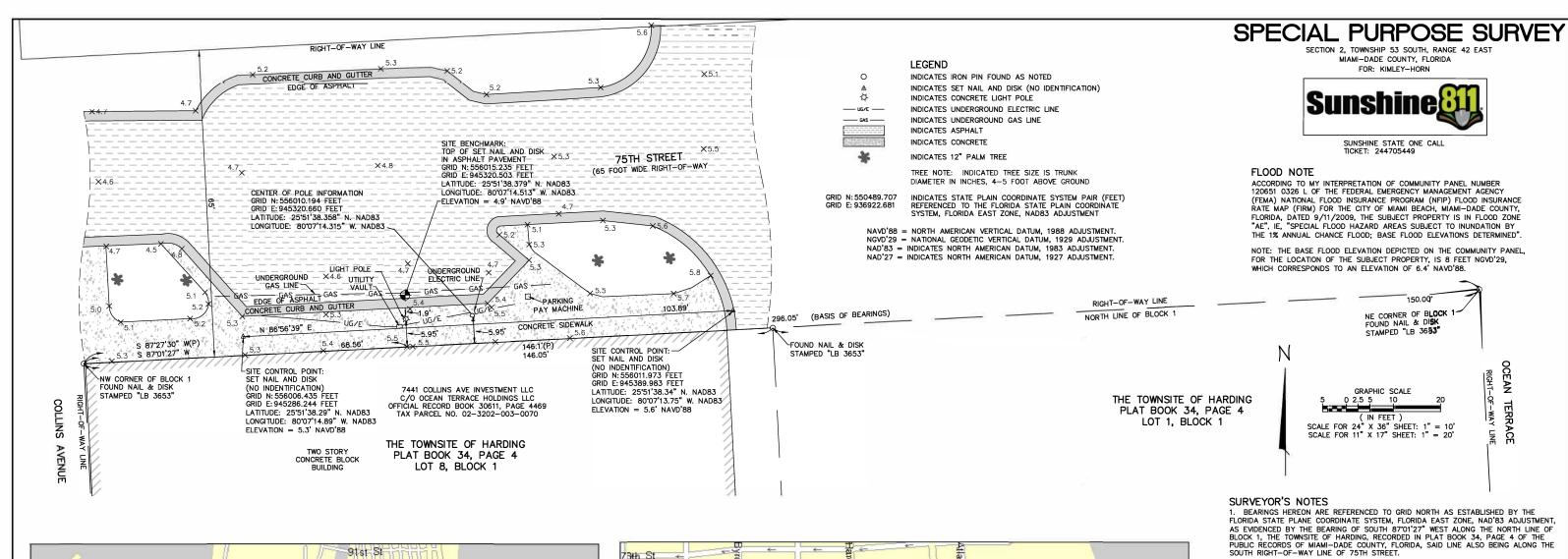
MI90XSK83E MIAMI BEACH, FL 33141 REPLACEMENT 24'-6" STEEL POLE

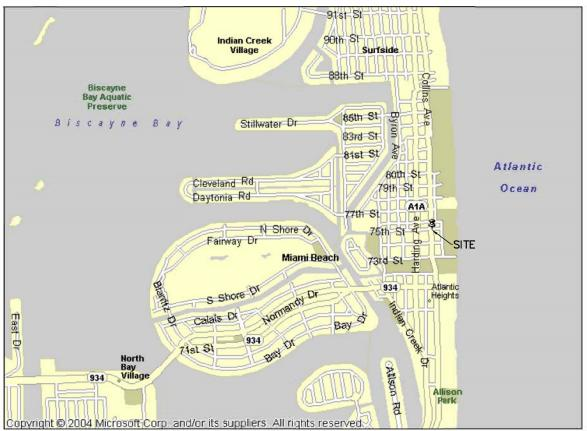
POLE FOUNDATION DETAILS

POLE FOUNDATION DETAILS

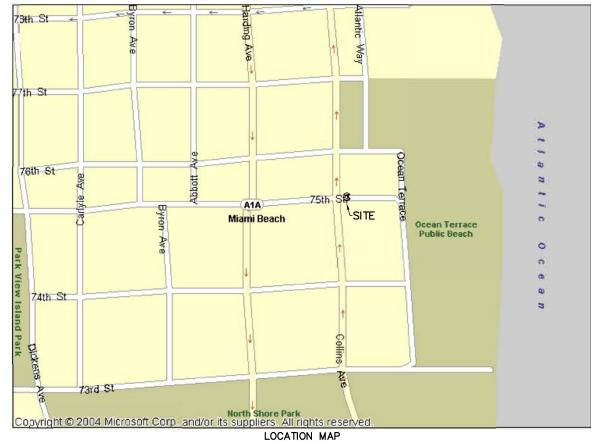
SCALE: NOT TO SCALE

SHEET NUMBER S-1





VICINITY MAP



2. UNDERGROUND UTILITY LINES DEPICTED HEREON ARE BASED UPON OBSERVED DELINEATIONS MADE BY UTILITY LOCATION PERSONNEL RESPONDING TO A UTILITY LOCATION REQUEST MADE BY THIS OFFICE TO THE SUNSHINE STATE ONE—CALL 811 UTILITY LOCATION SERVICE, TICKET # 244705449. ADDITIONAL BURIED UTILITIES MAY EXIST WITHIN THE PROJECT AREA, THAT WERE NOT DELINEATED AS A RESULT OF OUR UTILITY LOCATION REQUEST, AND ARE NOT DEPICTED HEREON. NO ADDITIONAL SUB—SURFACE INVESTIGATIONS WERE MADE BY THIS OFFICE AS A PART OF THIS SURVEY.

4. REPRODUCTIONS OF THIS SKETCH ARE NOT VALID WITHOUT THE ORIGINAL SIGNATURE AND THE RAISED SEAL OF A FLORIDA LICENSED SURVEYOR AND MAPPER.

5. THE PURPOSE OF THIS SURVEY IS TO ESTABLISH THE LOCATION OF A PROPOSED

6. LATITUDE, LONGITUDE AND ELEVATIONS DEPICTED HEREON ARE BASED UPON GPS OBSERVATIONS MADE WITH AN EGPS REAL TIME KINEMATIC GPS SYSTEM INCORPORATING

8. THIS SURVEY WAS PREPARED WITHOUT THE BENEFIT OF A TITLE SEARCH OR AN ABSTRACT. THIS OFFICE HAS NOT PERFORMED A SEARCH OF THE PUBLIC RECORDS FOR EXISTING EASEMENTS, RIGHTS-OF-WAY, ABANDONMENTS, ZONING, SETBACKS OR DEED RESTRICTIONS.

GEOLINE SURVEYING, INC., LB 7082

DAVID G. SHORT FLORIDA PROFESSIONAL SURVEYOR AND MAPPER

CERTIFICATE OF REGISTRATION NO. 5022

MI90XSK83E / 9FLB003808 SITE
LOCATED IN MIAMI-DADE COUNTY, FLORIDA
ADDRESS: 7449 COLLINS AVENUE, MIAMI BEACH, FL 33141

11/15/2017

Professional Land Surveyors 13430 NW 104th Terrace, Suite

(386)418-0500 Fax: (386)462-9986 geoline@geolineinc.com

SCALE AS SHOWN

DATE | SEPTEMBER 20, 201

7. ELEVATIONS DEPICTED HEREON ARE REFERENCED TO THE NAVD'88 DATUM.

G E L I N E

SURVEYING, INC.

ESIGNED FLOYD CURTIS

RAWN | FLOYD CURTIS

HECKED DAVE SHORT


RAWNG# 344-61

9. ADDRESS: 7449 COLLINS AVENUE, MIAMI BEACH, FL 33141


STATE OF

3. THE SPECIAL PURPOSE SURVEY SHOWN HEREON IS BASED ON ACTUAL FIELD MEASUREMENTS AND OBSERVATIONS DATED SEPTEMBER 20, 2017.





VIEWS FROM
PROPOSED
LOCATION





Approximate Address: 132 75th Street, Miami Beach, Fl 33141

Candidate: MI90XSK83E