

FINAL SUBMITTAL Scope of work: Modification of a condition of approval to add left-in to property from southbound Lenox Avenue.

1557LENO The BLVD at Lenox

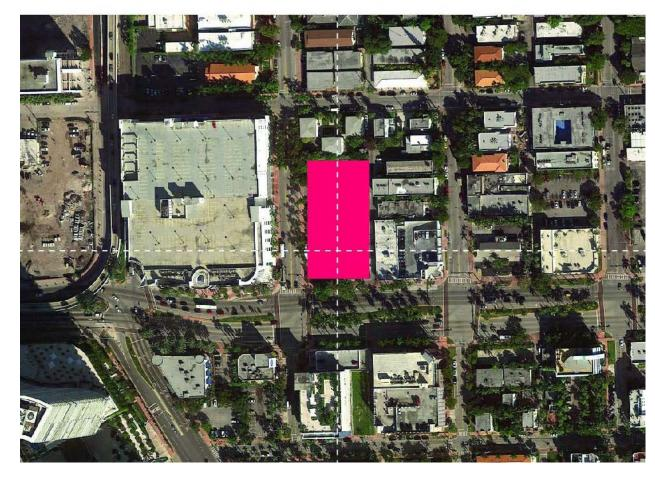
1045 5th Street Miami Beach, Florida

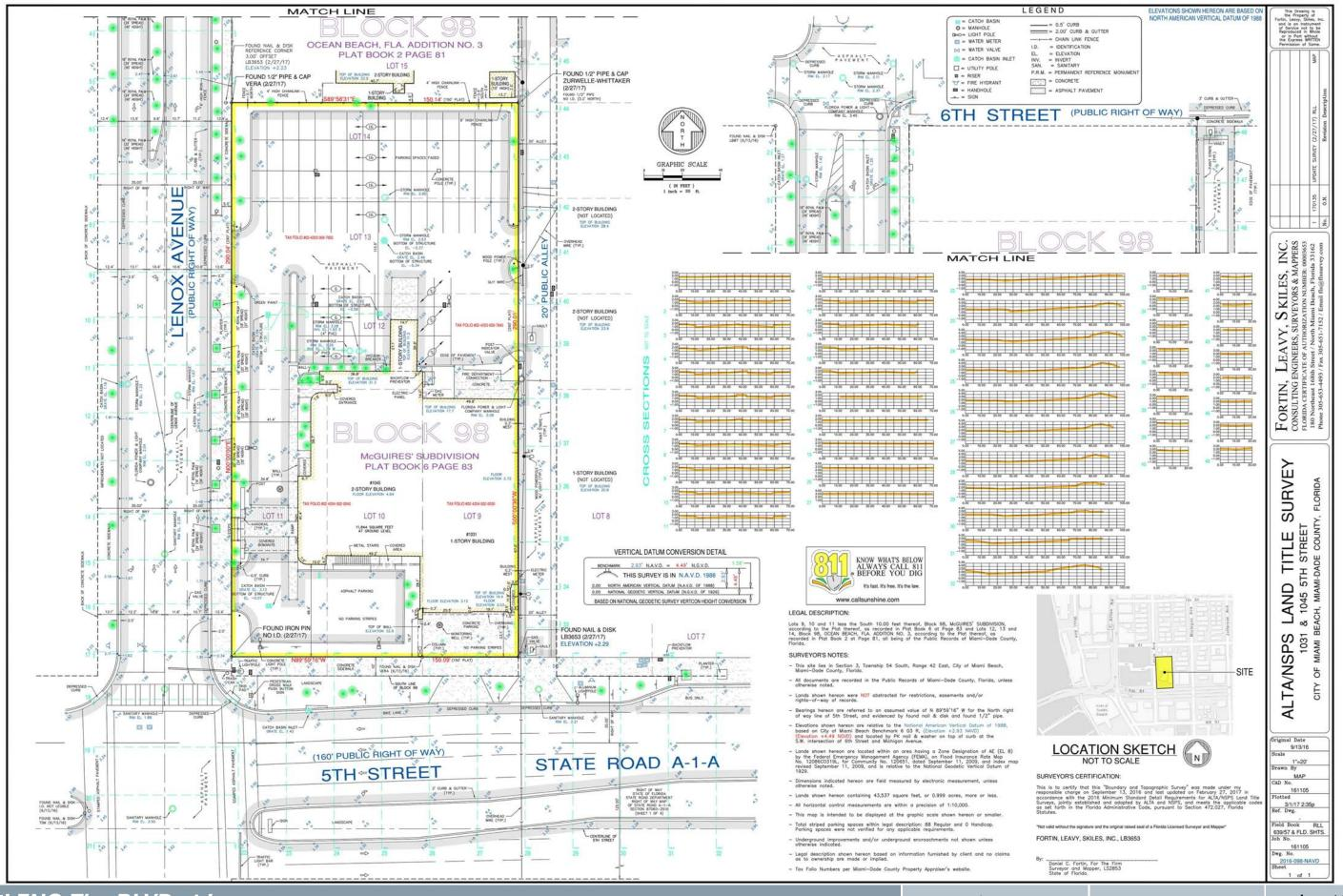
Cover

Drawing Index

2.4.	mig maex
PB-01	Location Map
PB-02	Survey
PB-03	Zoning Data
PB-04	Proposed FAR Analysis
PB-05	Previously Approved FAR Analysis
PB-06	Proposed Retail Area
PB-07	Previously Approved Retail Area
PB-08	Proposed Site Plan
PB-09	Previously Approved Site Plan
PB-10	Context (1)
PB-11	Context (2)
PB-12	Context (3)
PB-13	Context (4)
PB-14	Context (5)
PB-15	Context (6)
PB-16	Proposed 1st Floor Plan
PB-17	Previously Approved 1st Floor Plan
PB-18	Proposed 2nd Floor Plan
PB-19	Previously Approved 2nd Floor Plan
PB-20	Proposed 3rd Floor Plan
PB-21	Previously Approved 3rd Floor Plan
PB-22	Proposed 4th Floor Plan
PB-23	Previously Approved 4th Floor Plan
PB-24	Proposed 5th Floor Plan
PB-25	Previously Approved 5th Floor Plan
PB-26	Prev. Approved Elevations
PB-27	Prev. Approved Elevations
PB-28	Context Elevations
PB-29	View looking West on 5th St
PB-30	5th Street View
PB-31	Lenox View 01
PB-32	NE View
PB-33	
	View of 5th Street
PB-35	
PB-36	Landscape
PB-37	Landscape







1045 5th Street Miami Beach, Florida

Survey

CITY OF MIAMI BEACH Z	ONING INFORMATION				
ADDRESS	1045 5 ST , MIAMI BEACH, FL 331	39-6504			
BOARD AND FILE NUMBERS					
Folio Number(s)	02-4204-002-0040 , 02-4204-002	2-0030 , 02-4203-009-78	40, and 02-4203-009-7850		
Year Constructed	1990 / 02-4204-002-0040 , 1937	/ 02-4204-002-0030			
Base Flood Elevation	ZONE AE-8				
Zoning District	C-PS2				
Adjusted Grade (Flood+Grade/2)					
Lot Width	150'-0"	150'-0"			
Lot Depth	290'-0"	290'-0"			
Lot Area	43,500 SF	43,500 SF			
Minimum Unit Size	N/A				
Grade value in NGVD	4.62' NGVD				
	MAXIMUM	EXISTING	PROPOSED	PREV. APPROVED	
Existing Use		NIGHT CLUB	RETAIL	RETAIL	
Height	BFE 8' NGVD + 50'-0" + freeboard 5'-0 + 2'-1" approved variance		BFE 8' NGVD + 50'-0" + freeboard 5'-0 + 2'-1" approved variance	BFE 8' NGVD + 50'-0" + freeboard 5'-0 + 2'-1" approved variance	
Number of Stories	5		5 STORIES	5 STORIES	
FAR	2.0 * 43,500 SF= 87,000 SF		83,641 SF	82,947 SF	
Gross Square Footage		15,380 SF	195,541 SF	193,637 SF	
Square Footage by Use		15,380 SF	67,003 (RETAIL)	65,522 (RETAIL)	

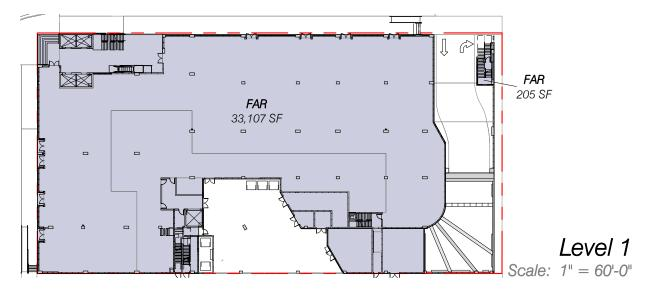
	MAXIMUM	EXISTING	PROPOSED	PREV. APPROVED
OFTD A OLV DED FOTAL	TVII V (IIVI OTVI	<u> </u>	11101 0025	11124.7111110425
SETBACK PEDESTAL				
Front Setback	0'-0"		0'-0"	0'-0"
Side Setback	0'-0"		N/A	N/A
Side Setback	0'-0"		0'-0"	0'-0"
Side Setback Facing Street	0'-0"		0'-0"	0'-0"
Rear Setback	5'-0"		5'-0"	5'-0"
PARKING				
PARKING AND LOADING SPACE REQUIRED	67,003 SF(RETAIL)/300 PARKING SPACES = 224		224	220
Parking Space Dimensions			8'-6" X 18'-0"	8'-6" X 18'-0"
Parking Space configuration (45,60,90,Parallel)			90 DEGREES	90 DEGREES
ADA Spaces	7		7	7
Tandem Spaces		0	0	0
LEV/FEV Parking Spaces	11		11	
Drive aisle width			22'-0" & 24'-0"	22'-0" & 24'-0"
Loading zones and Trash collection areas	67,003 SF(RETAIL) = 5 LOADING (10'X20')		5 LOADING 2 TRASH	5 LOADING
Racks			40	
Is this a contributing building?	NO		NO	NO
Located within a Local Historic District?			HISTORIC DISTRICT Ocean Beach HD	HISTORIC DISTRICT Ocean Beach HD

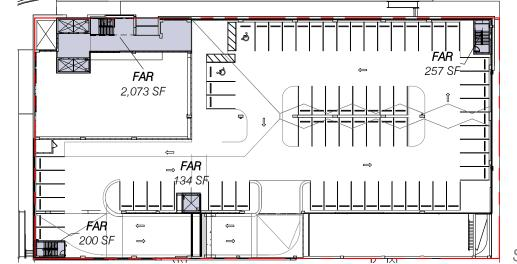
DADIZINO COLINIT				
G COUNT				
Туре	Count			
8'-6" x 18'-0"	40			
8'-6" x 18'-0" EV	5			
Level 3 8'-6" x 18'-0" LEV/FEV				
ADA 12'-0" x 18-0""	5			
	53			
8'-6" x 18'-0"	62			
8'-6" x 18'-0" LEV/FEV	4			
ADA 12'-0" x 18-0""	2			
	68			
8'-6" x 18'-0"	100			
8'-6" x 18'-0" LEV/FEV	3			
	103			
GRAND TOTAL 2				
	8'-6" x 18'-0" EV 8'-6" x 18'-0" EV ADA 12'-0" x 18-0" 8'-6" x 18'-0" 8'-6" x 18'-0" 8'-6" x 18'-0" 8'-6" x 18'-0" LEV/FEV ADA 12'-0" x 18-0" 8'-6" x 18'-0" LEV/FEV			

1045 5th Street Miami Beach, Florida

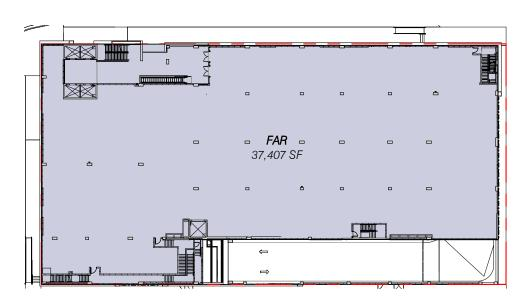
Zoning Data





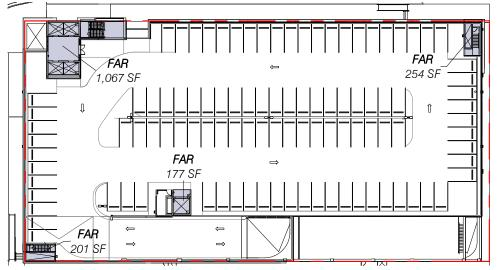


Level 4
Scale: 1" = 60'-0"

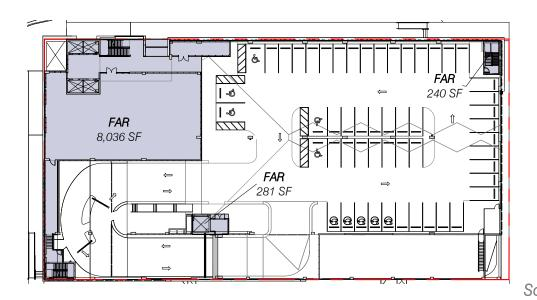


Level 2

Scale: 1" = 60'-0"



Level 5
Scale: 1" = 60'-0"



Level 3
Scale: 1" = 60'-0"

FAR			
Level	Name	Area	
	EAD	00.040.05	
Level 1	FAR	33,312 SF	
Level 2	FAR	37,407 SF	
Level 3	FAR	8,557 SF	
Level 4	FAR	2,663 SF	
Level 5	FAR	1,700 SF	
	·	83,641 SF	

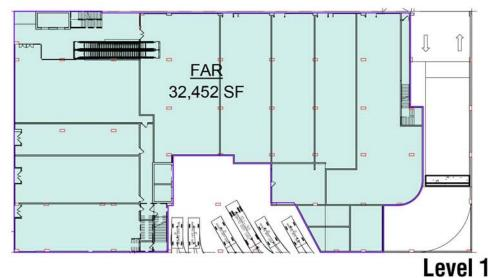
1557LENO The BLVD at Lenox

1045 5th Street Miami Beach, Florida

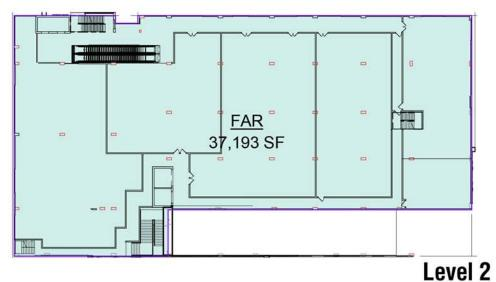
Proposed FAR Analysis



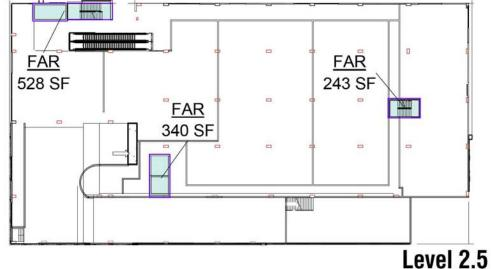
Level Area				
LCVCI	Aica			
Level 1	32,452 SF			
	32,452 SF			
Level 2	37,193 SF			
	37,193 SF			
Level 2.5	528 SF			
Level 2.5	340 SF			
Level 2.5	243 SF			
	1,110 SF			
Level 3	8,103 SF			
Level 3	154 SF			
Level 3	246 SF			
	8,503 SF			
Level 4	2,164 SF			
Level 4	188 SF			
Level 4	246 SF			
	2,599 SF			
Level 5	656 SF			
Level 5	188 SF			
Level 5	246 SF			
	1,090 SF			
	82,947 SF			



Scale: 1" = 60'-0"

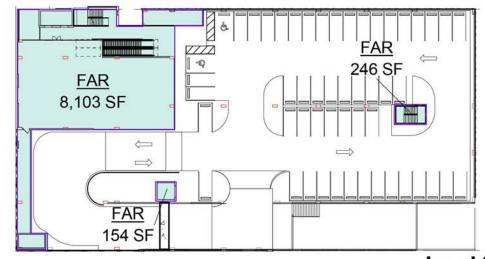


Scale: 1" = 60'-0"



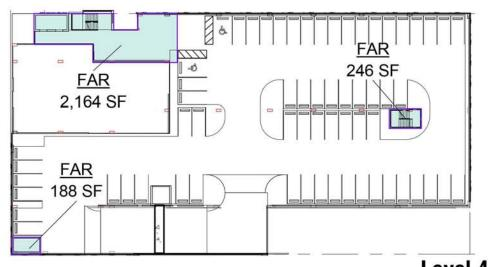
Scale: 1" = 60'-0"

1045 5th Street Miami Beach, Florida



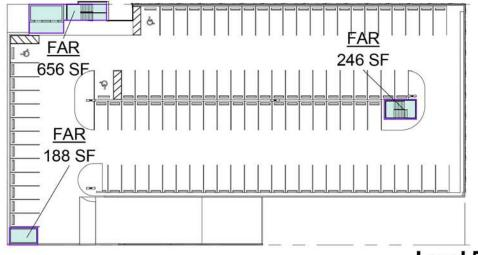
Level 3

Scale: 1" = 60'-0"



Level 4

Scale: 1" = 60'-0"



Level 5

Previously approved

Previously Approved FAR Analysis

August 3, 2017



1557LENO The BLVD at Lenox

Scale: 1" = 60'-0"

REVISED

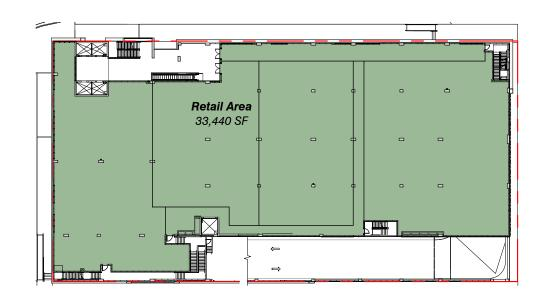


Level 1

Scale: 1" = 60'-0"

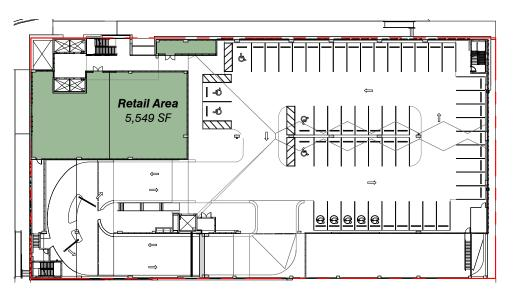
Retail Area

Level	Area
Level 1	28,014 SF
Level 2	33,440 SF
Level 3	5,549 SF
	67.003 SF



Level 2

Scale: 1" = 60'-0"



Level 3

PB-06

Scale: 1" = 60'-0"

Area Sche	dule (Retail)
Level	Area

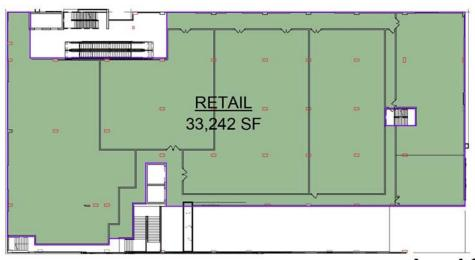
Level 1	26,815 SF
Level 2	33,242 SF
Level 3	5,066 SF
Level 3	399 SF

65,522 SF



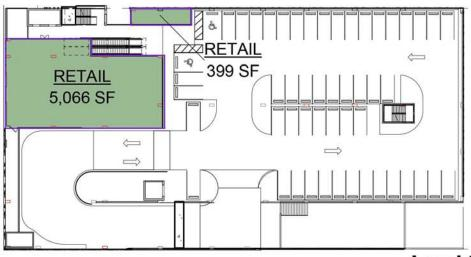
Level 1

Scale: 1" = 60'-0"



Level 2

Scale: 1" = 60'-0"



Level 3

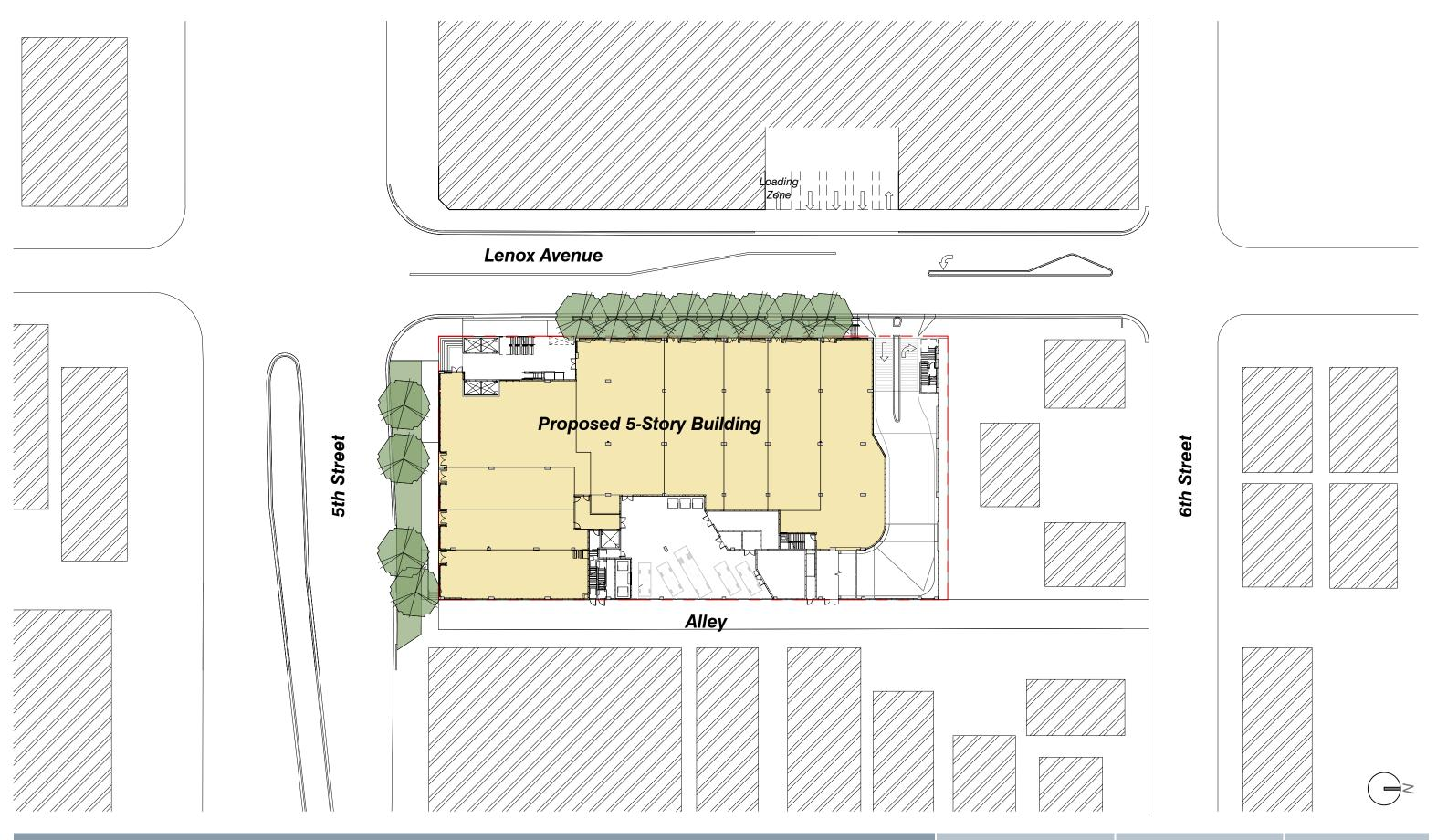
Previously approved

1045 5th Street Miami Beach, Florida

Scale: 1" = 60'-0"

Previously Approved Retail

ZYSCOVICH ARCHITECTS

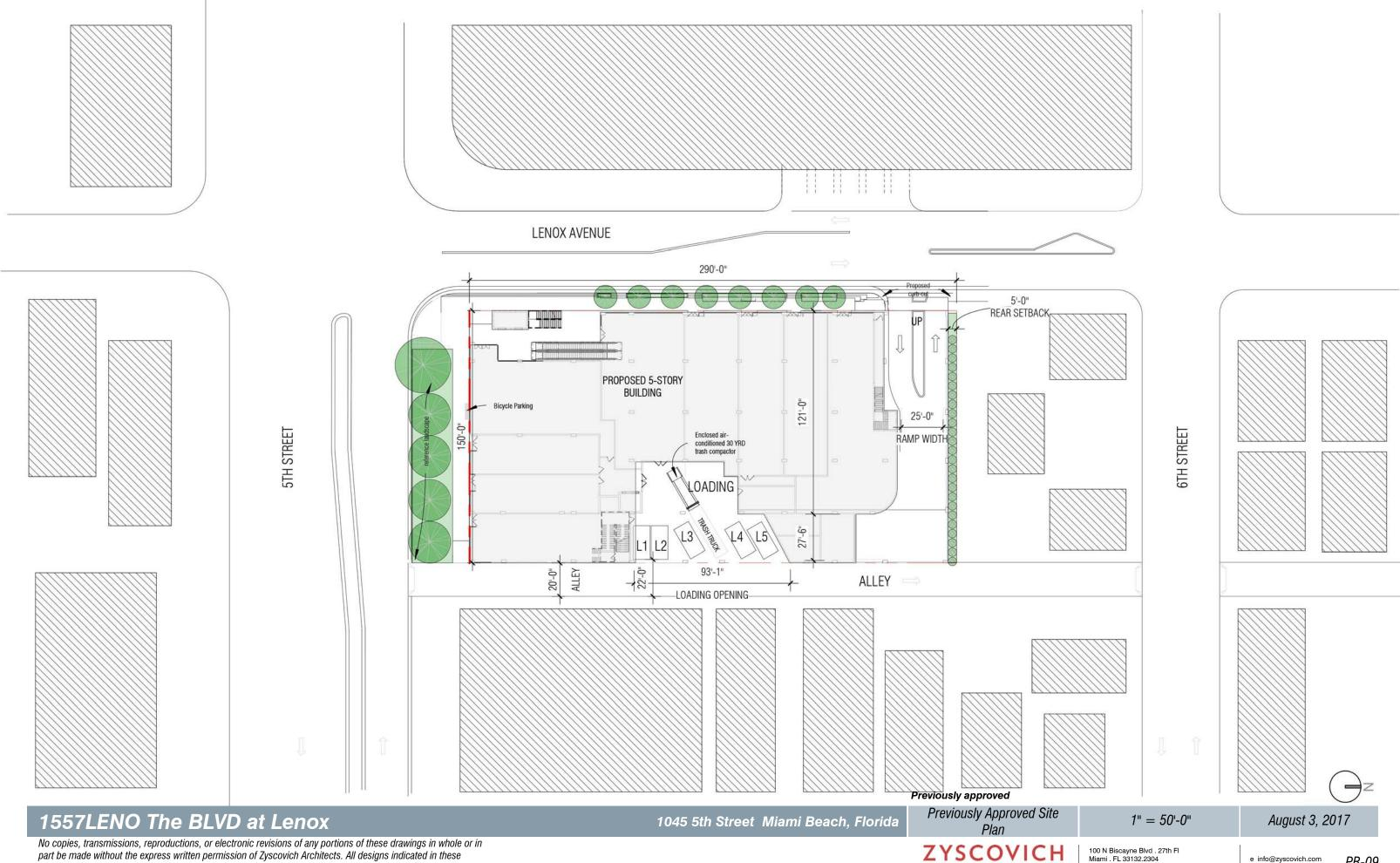


1045 5th Street Miami Beach, Florida

Proposed Site Plan

1" = 50'-0"





drawings are property of Zyscovich Architects. All copyrights reserved © 2017.

ZYSCOVICH ARCHITECTS

100 N Biscayne Blvd . 27th Fl Miami . FL 33132.2304 t 305.372.5222 f 305.577.4521

e info@zyscovich.com w www.zyscovich.com

PB-09





View 1





View 2

View 3

1045 5th Street Miami Beach, Florida

Context (1)

August 3, 2017





View 4






View 5 View 6

No copies, transmissions, reproductions, or electronic revisions of any portions of these drawings in whole or in part be made without the express written permission of Zyscovich Architects. All designs indicated in these drawings are property of Zyscovich Architects. All copyrights reserved © 2017.

1045 5th Street Miami Beach, Florida

Context (2)





View 7



View 8

View 9

1045 5th Street Miami Beach, Florida

Context (3)


August 3, 2017

ZYSCOVICH ARCHITECTS





View 10



TIFTH & ALTON O MIAMIBEACH PUBL

View 11

View 12

1045 5th Street Miami Beach, Florida

Context (4)

August 3, 2017



View 13 from the Alley looking South





View 14 from the Alley looking South



View 15 from the Alley looking East



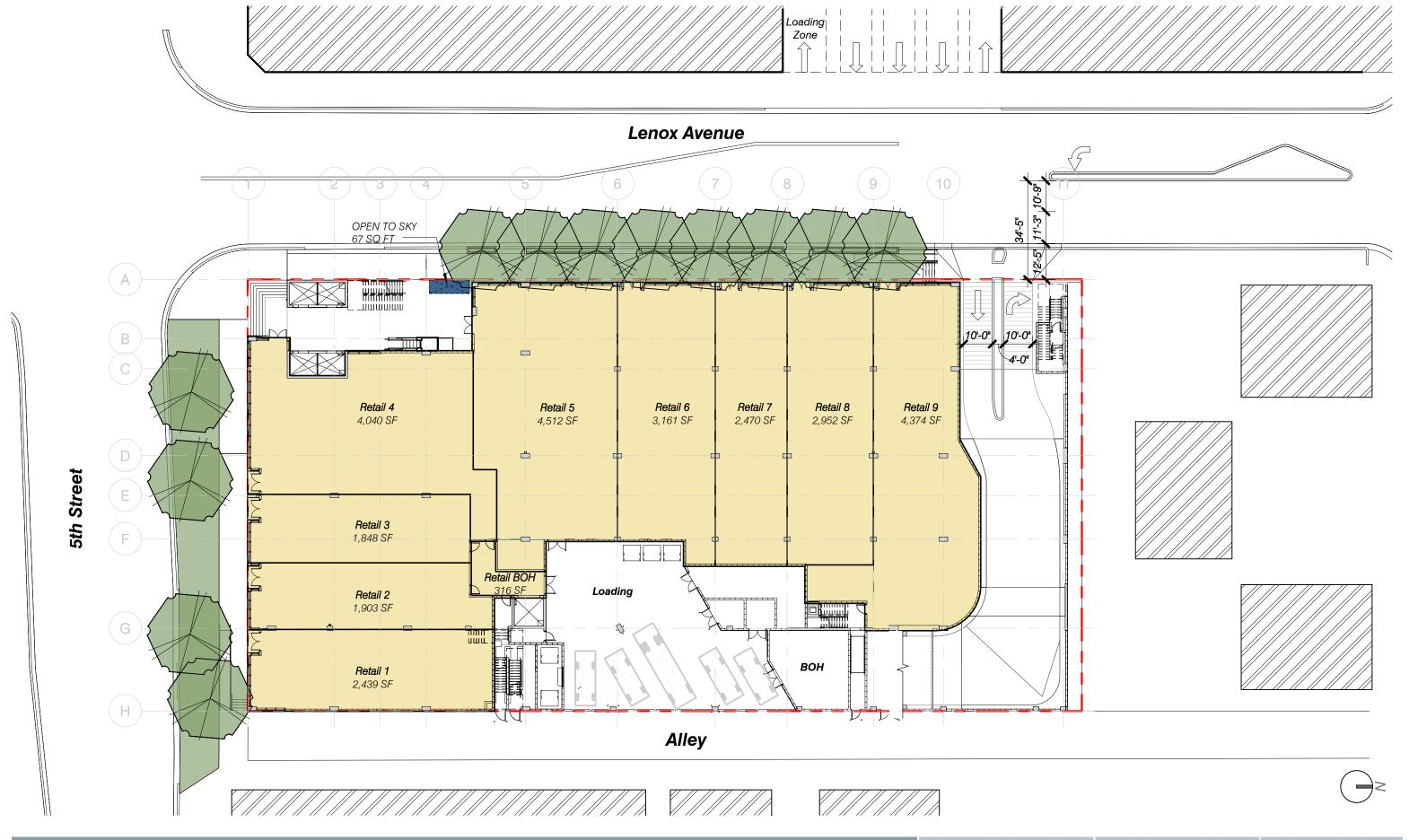


Alley Images - Middle



CUROCAL

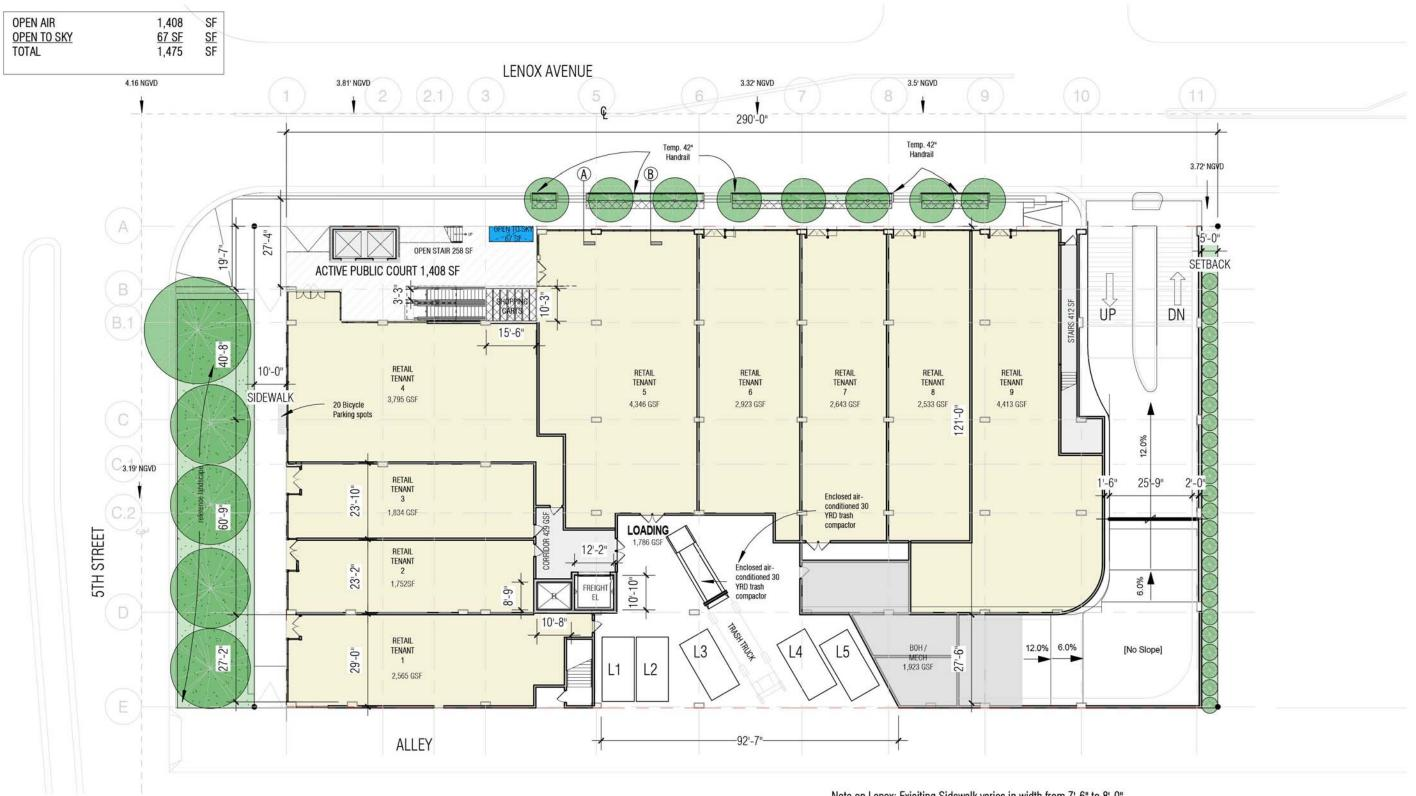
Alley Images - Middle



1045 5th Street Miami Beach, Florida

Proposed 1st Floor Plan

1" = 30'-0"



Note on Lenox: Exisiting Sidewalk varies in width from 7'-6" to 8'-0". Temporary 42" handrails' will be installed until the raising of the road. Once the roads are raised handrails will be removed, and sidewalk will be a min. of 8'-0"+ along retail on Lenox except at palm trees (7'-6"). Reference Street Section A

Previously approved

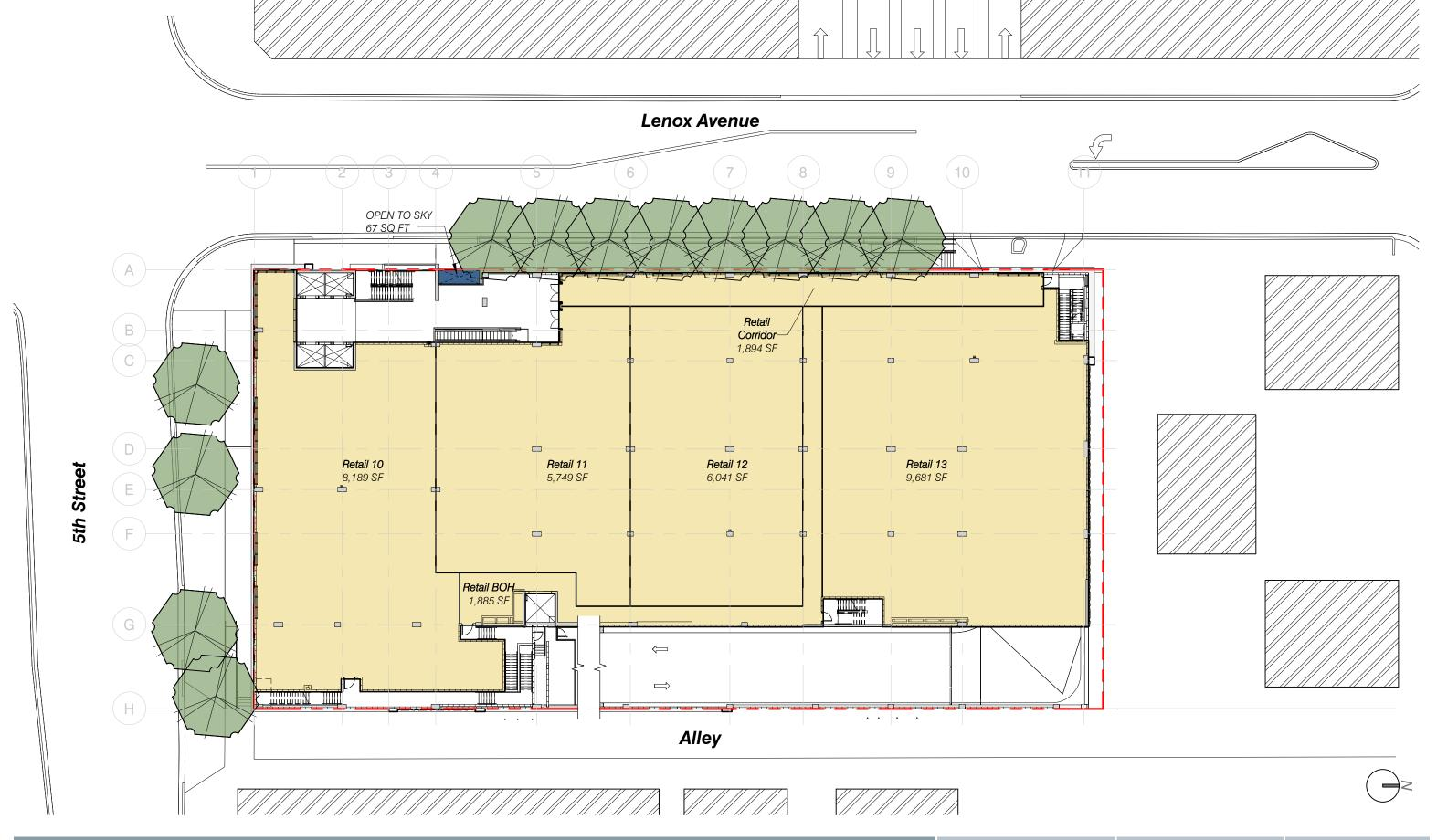


1045 5th Street Miami Beach, Florida

Previously Approved 1st Floor Plan

1" = *30*'-*0*"

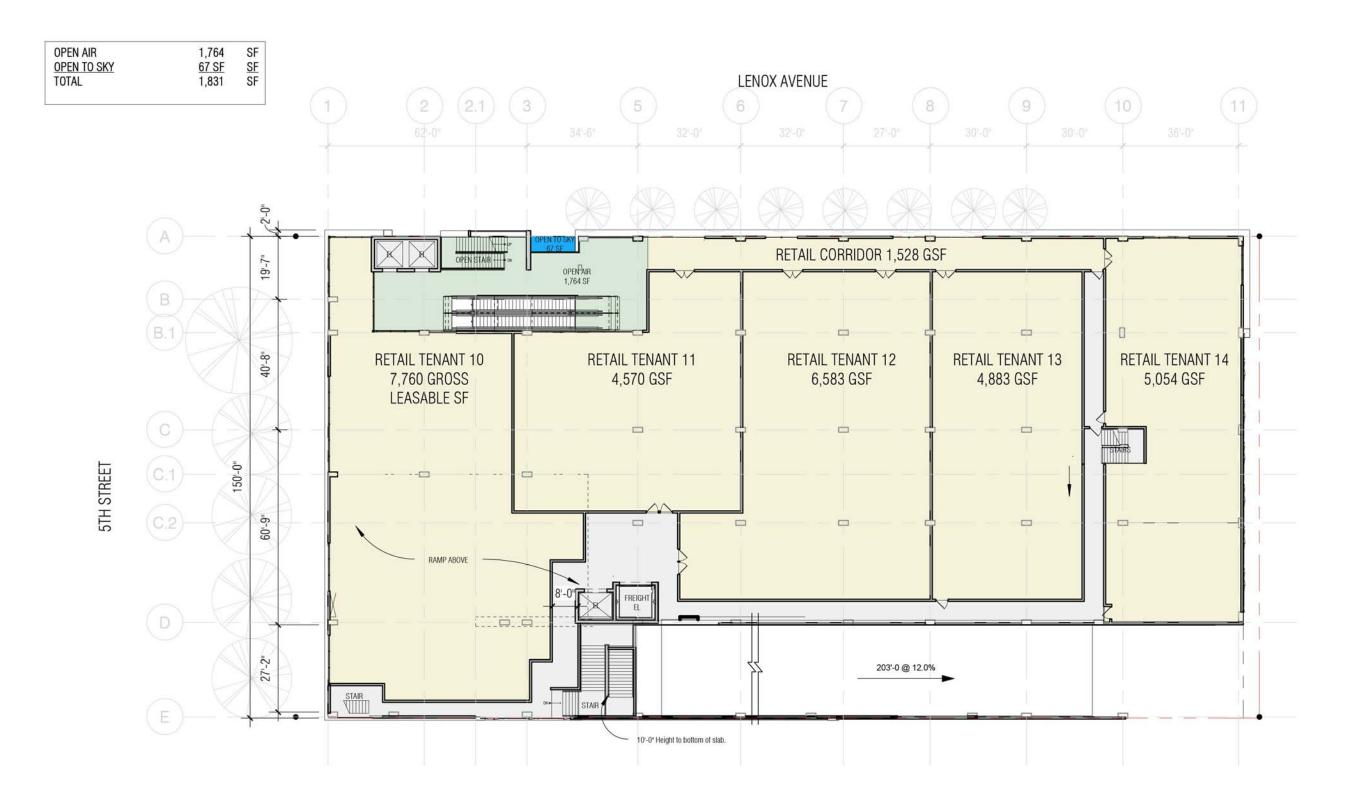




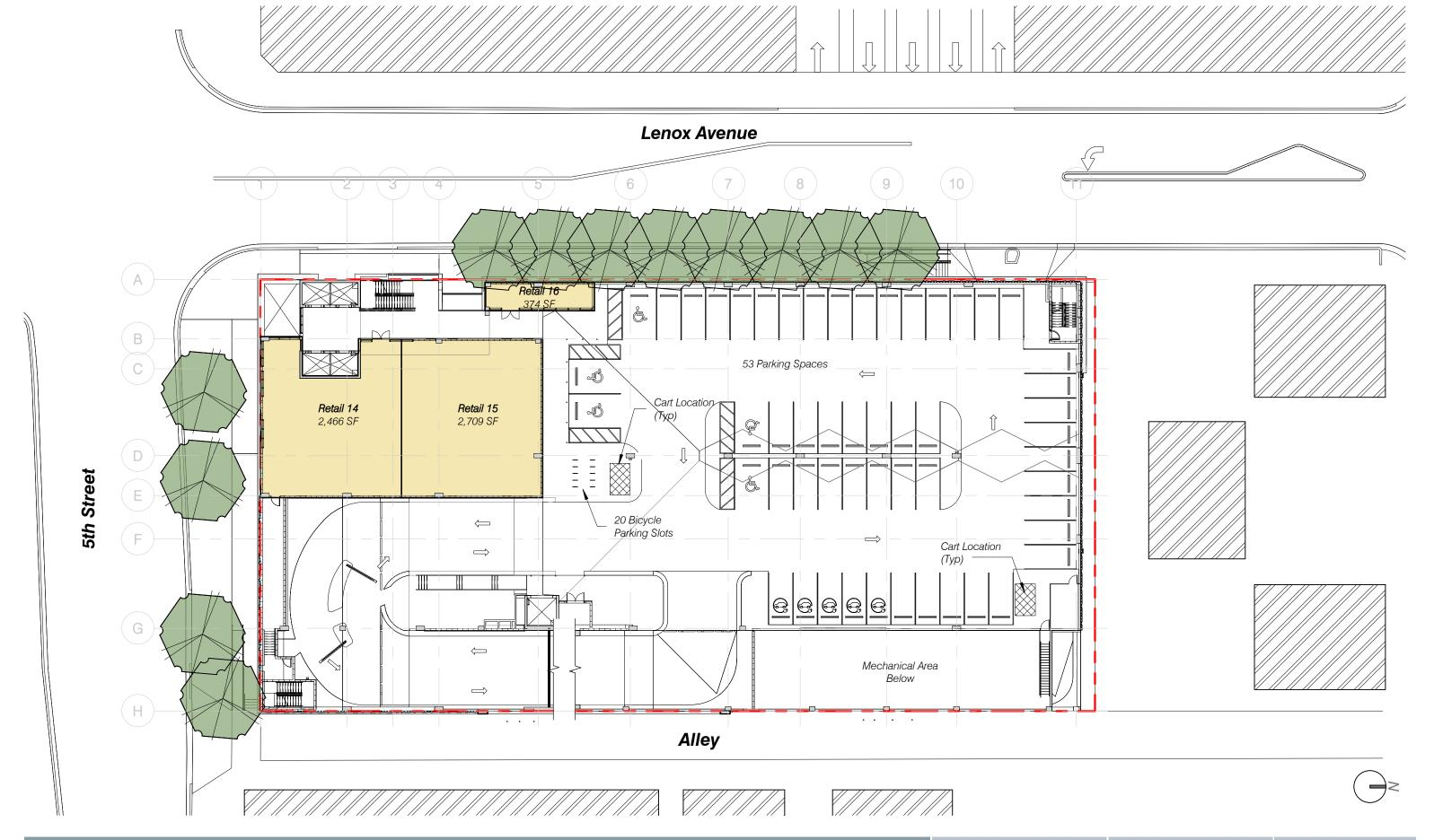
1045 5th Street Miami Beach, Florida

Proposed 2nd Floor Plan

1" = 30'-0"



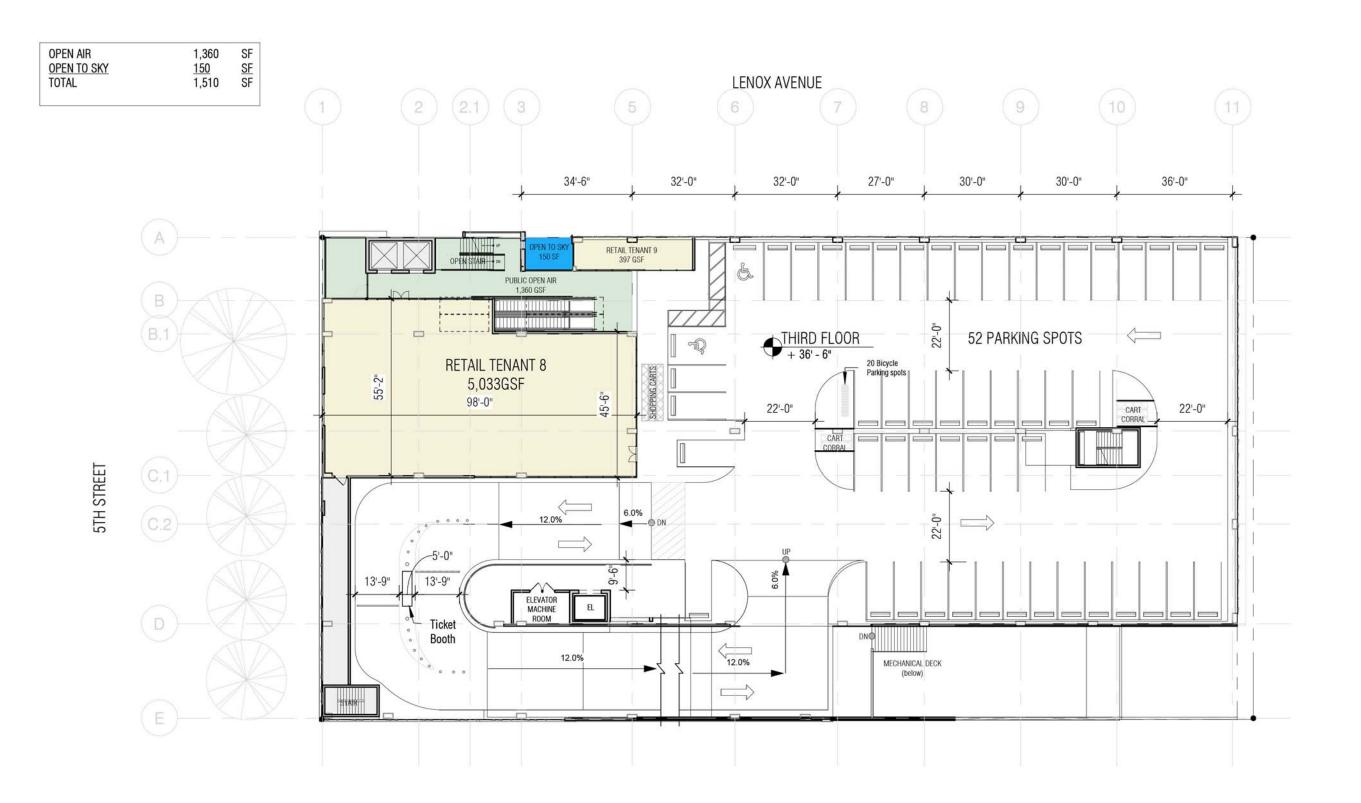




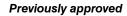
1045 5th Street Miami Beach, Florida

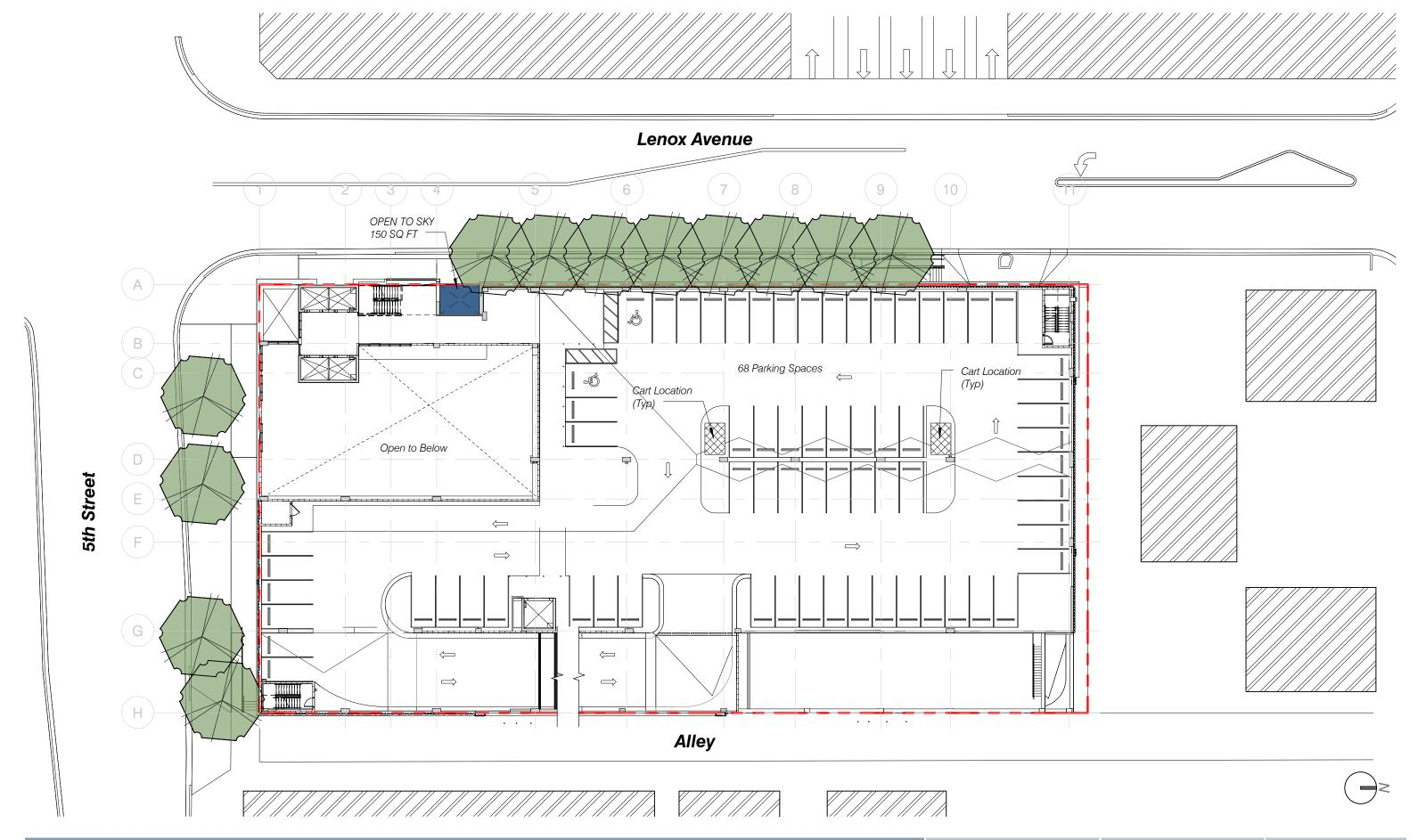
Proposed 3rd Floor Plan

1" = 30'-0"





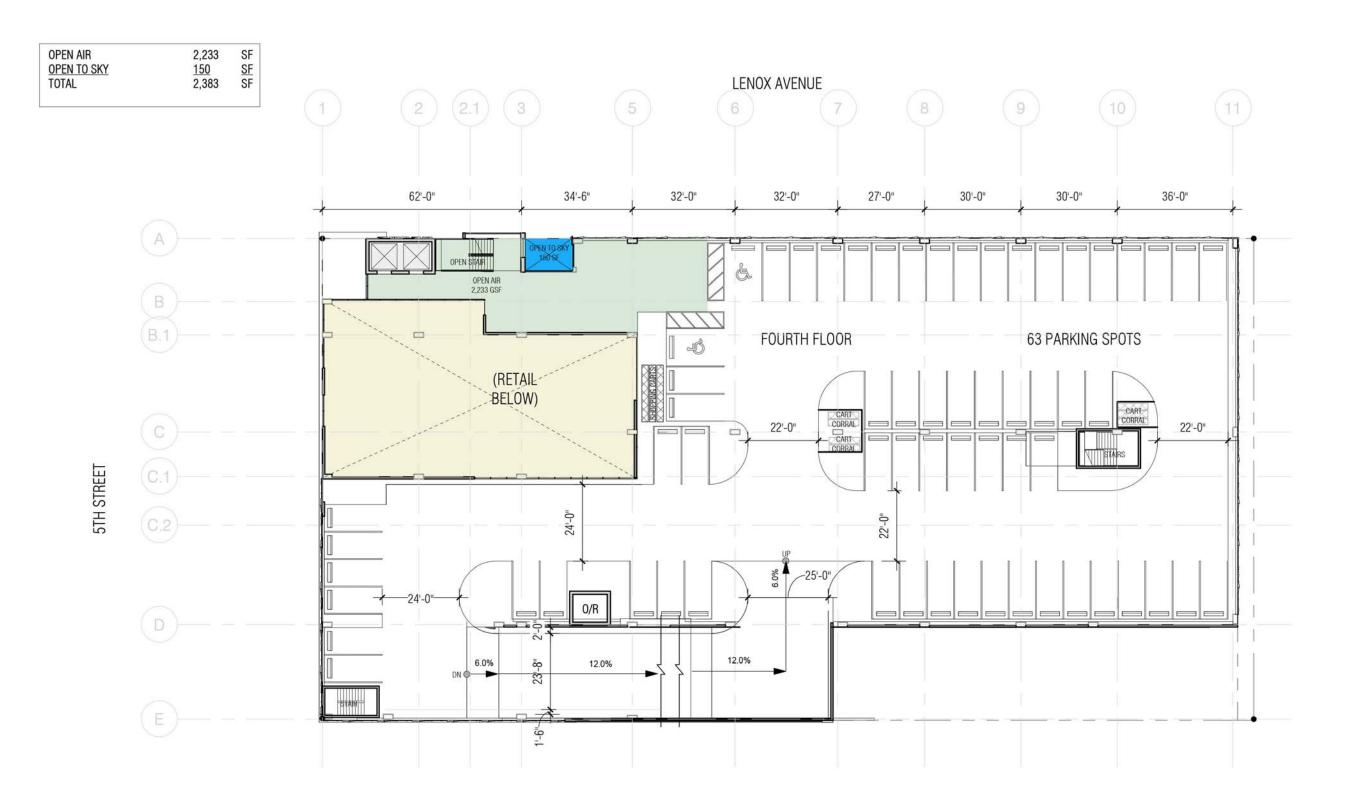




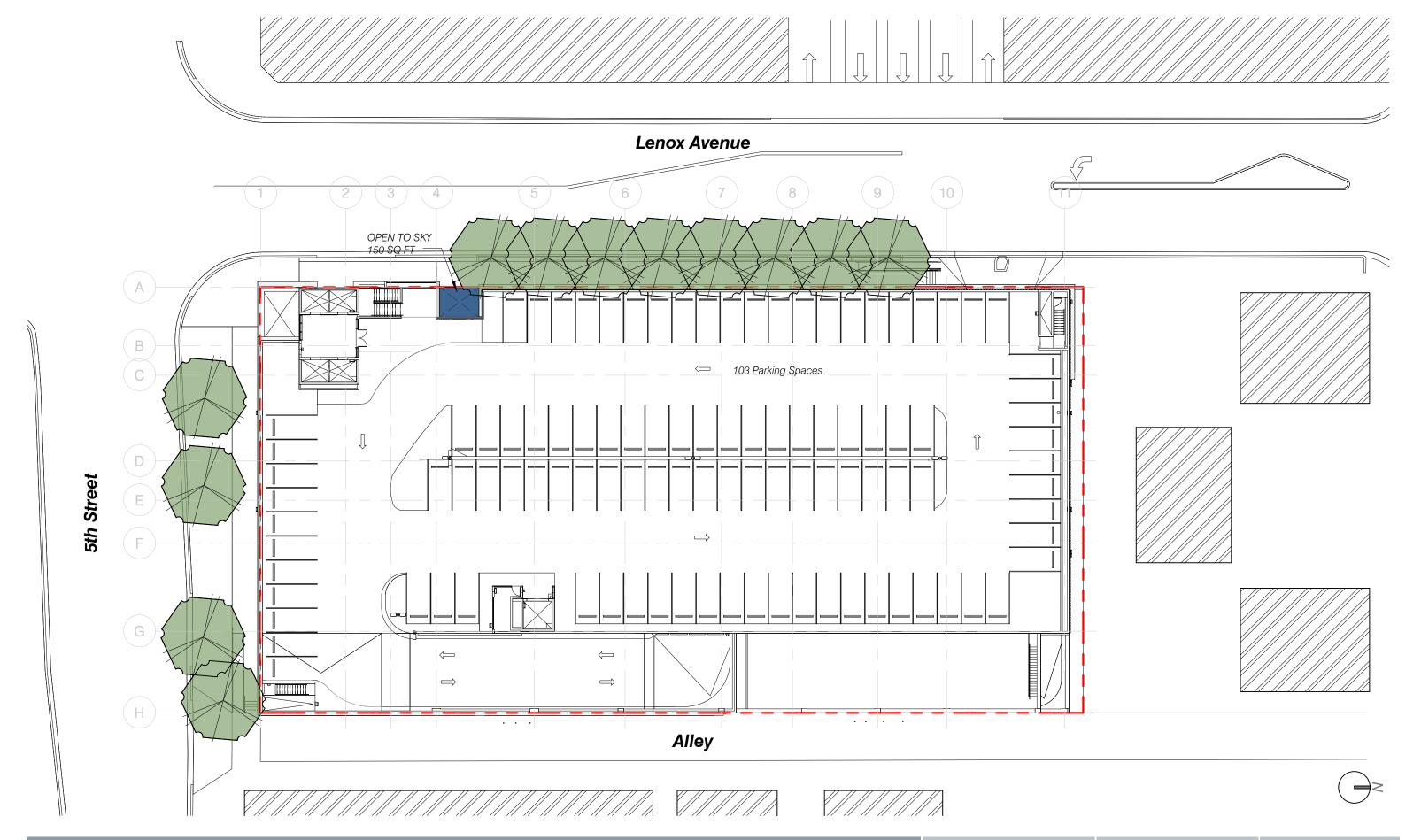
1045 5th Street Miami Beach, Florida

Proposed 4th Floor Plan

1" = 30'-0"



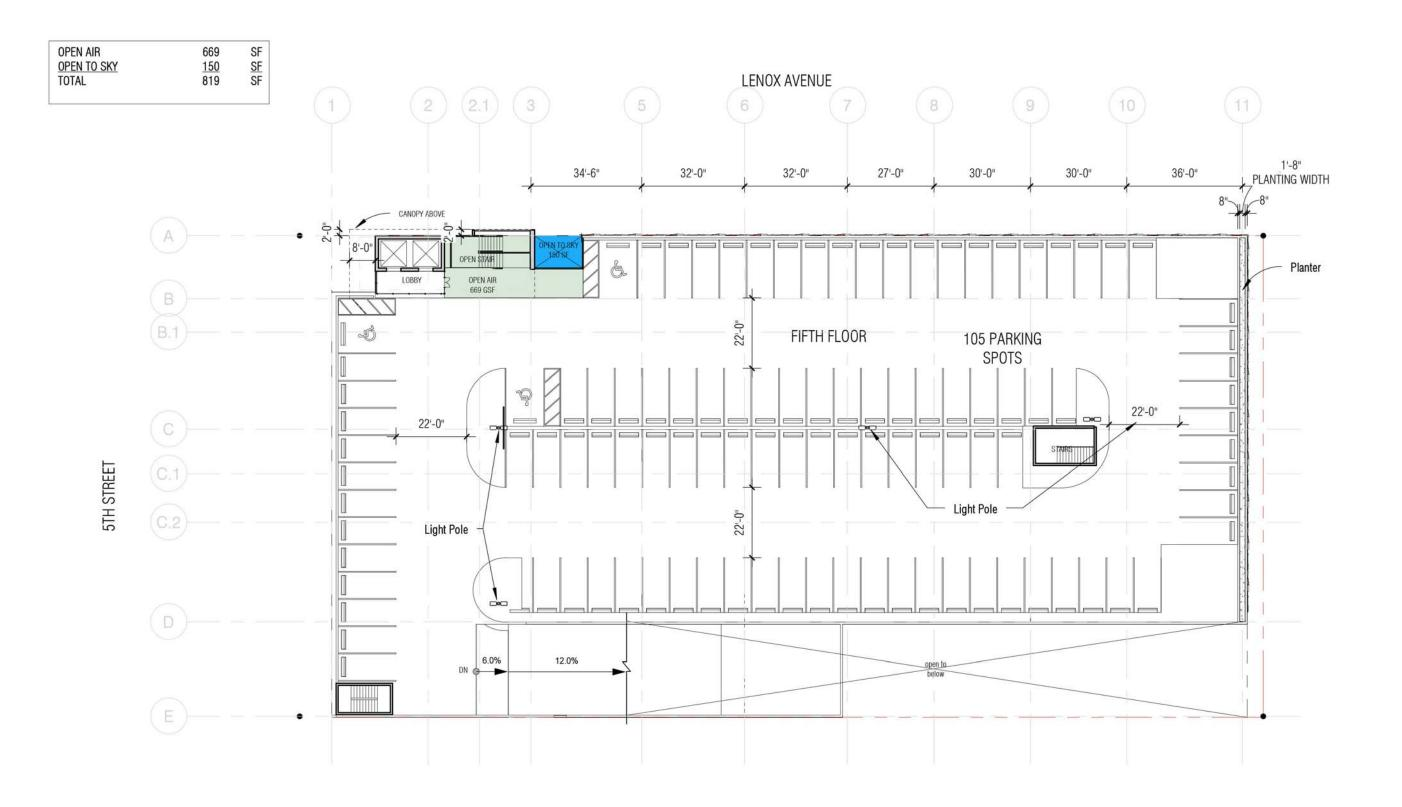




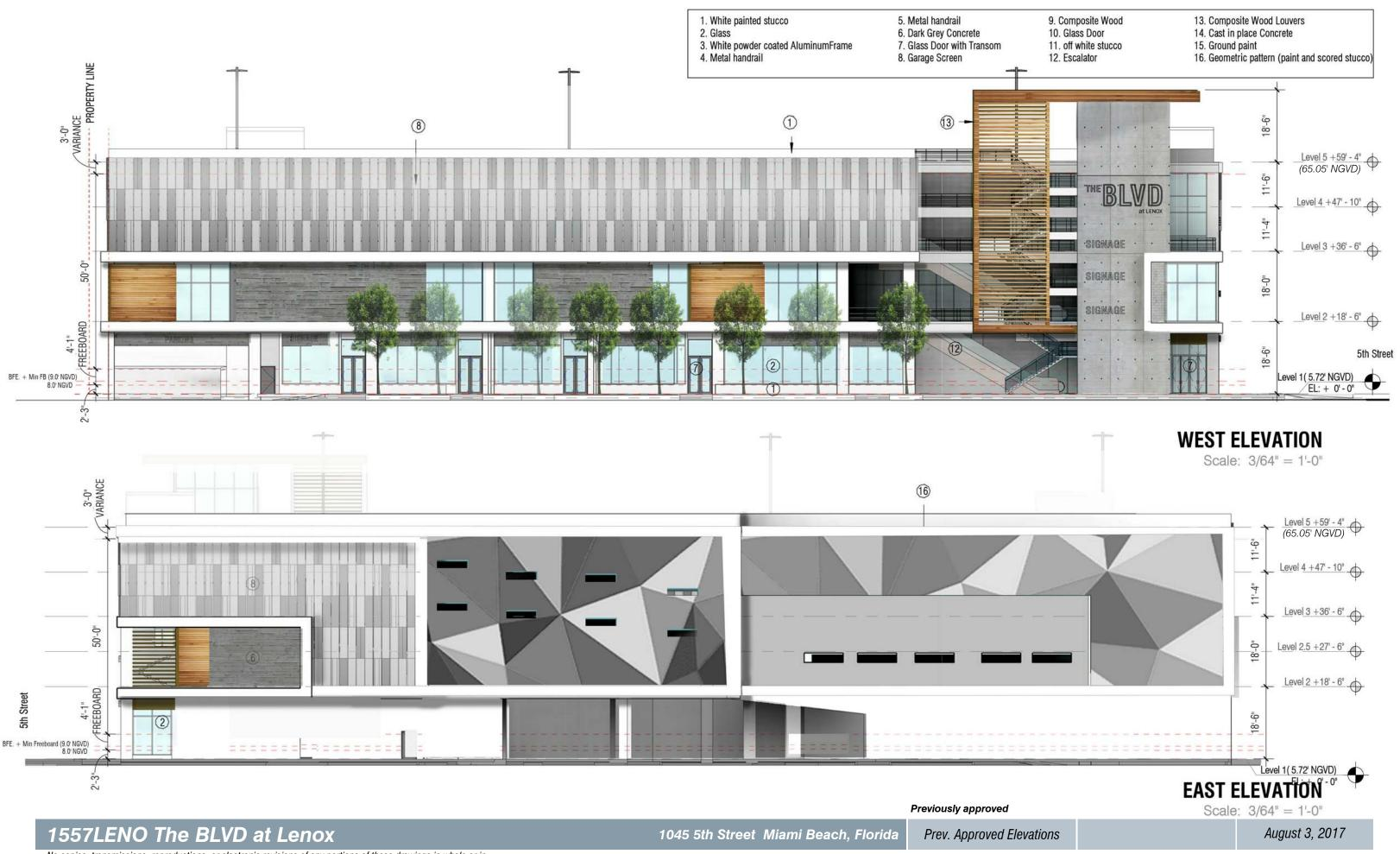
1045 5th Street Miami Beach, Florida

Proposed 5th Floor Plan

1" = 30'-0"







ZYSCOVICH ARCHITECTS





South Elevation



West Elevation



1557LENO The BLVD at Lenox

1045 5th Street Miami Beach, Florida

View looking West on 5th St

August 3, 2017

ZYSCOVICH ARCHITECTS



1557LENO The BLVD at Lenox

1045 5th Street Miami Beach, Florida

5th Street View

August 3, 2017

ZYSCOVICH ARCHITECTS



1557LENO The BLVD at Lenox

1045 5th Street Miami Beach, Florida

Lenox View 01

August 3, 2017

PB-31





1557LENO The BLVD at Lenox

1045 5th Street Miami Beach, Florida

NE View





1557LENO The BLVD at Lenox

1045 5th Street Miami Beach, Florida

NE View





1045 5th Street Miami Beach, Florida

View of 5th Street

August 3, 2017

PB-34



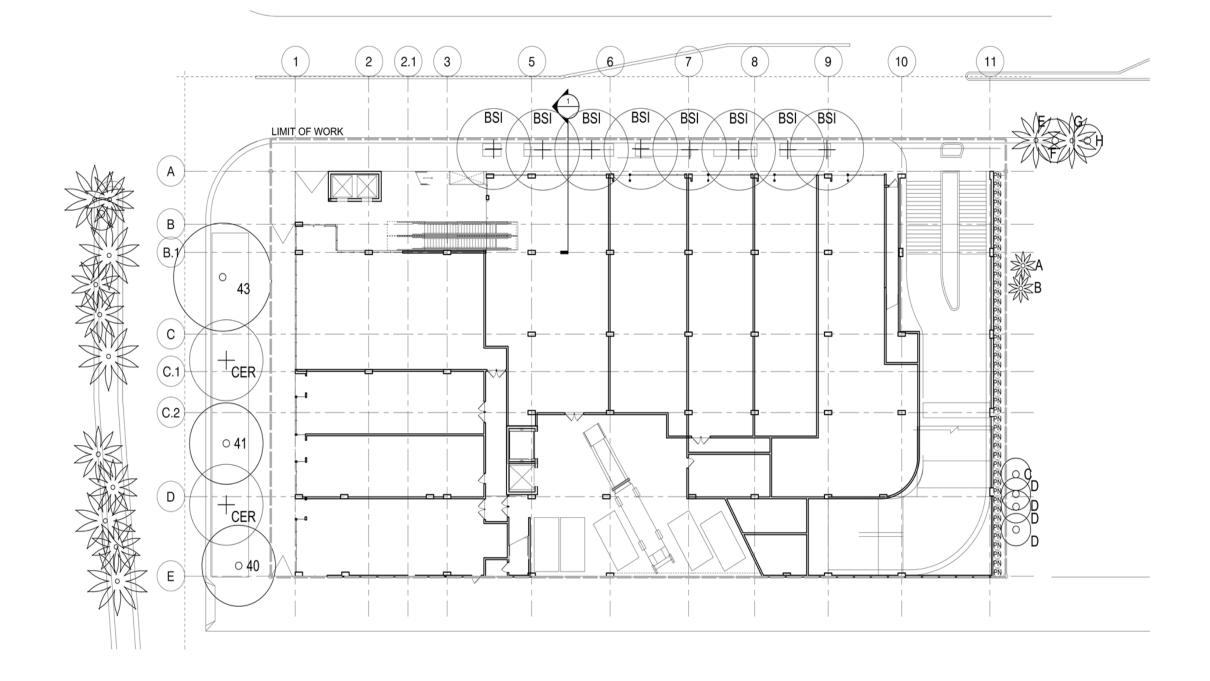


1557LENO The BLVD at Lenox

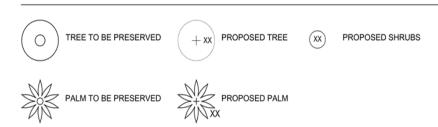
1045 5th Street Miami Beach, Florida

Lenox View 2



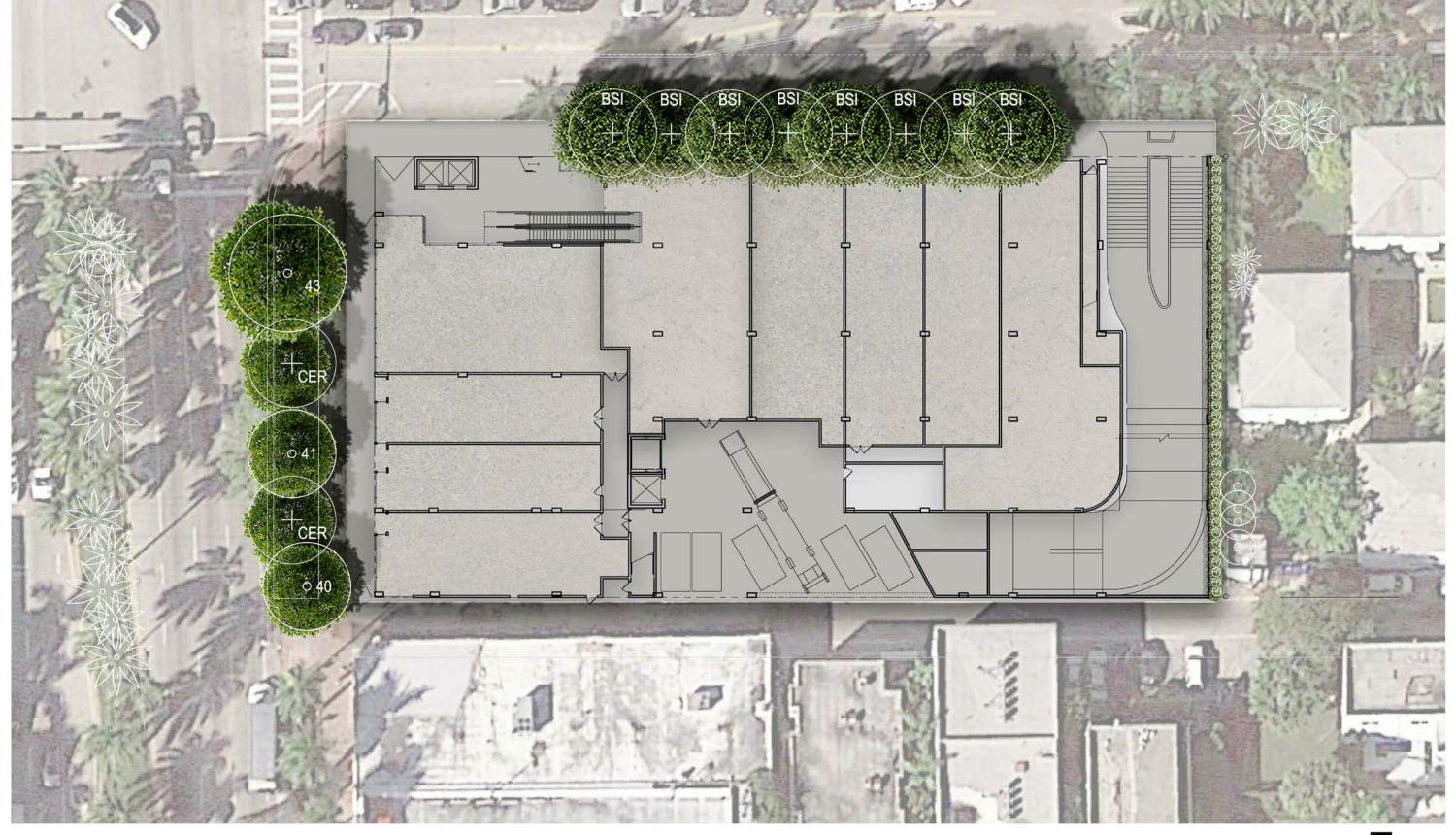


PLANTING LEGEND



Previously approved







ZYSCOVICH ARCHITECTS