
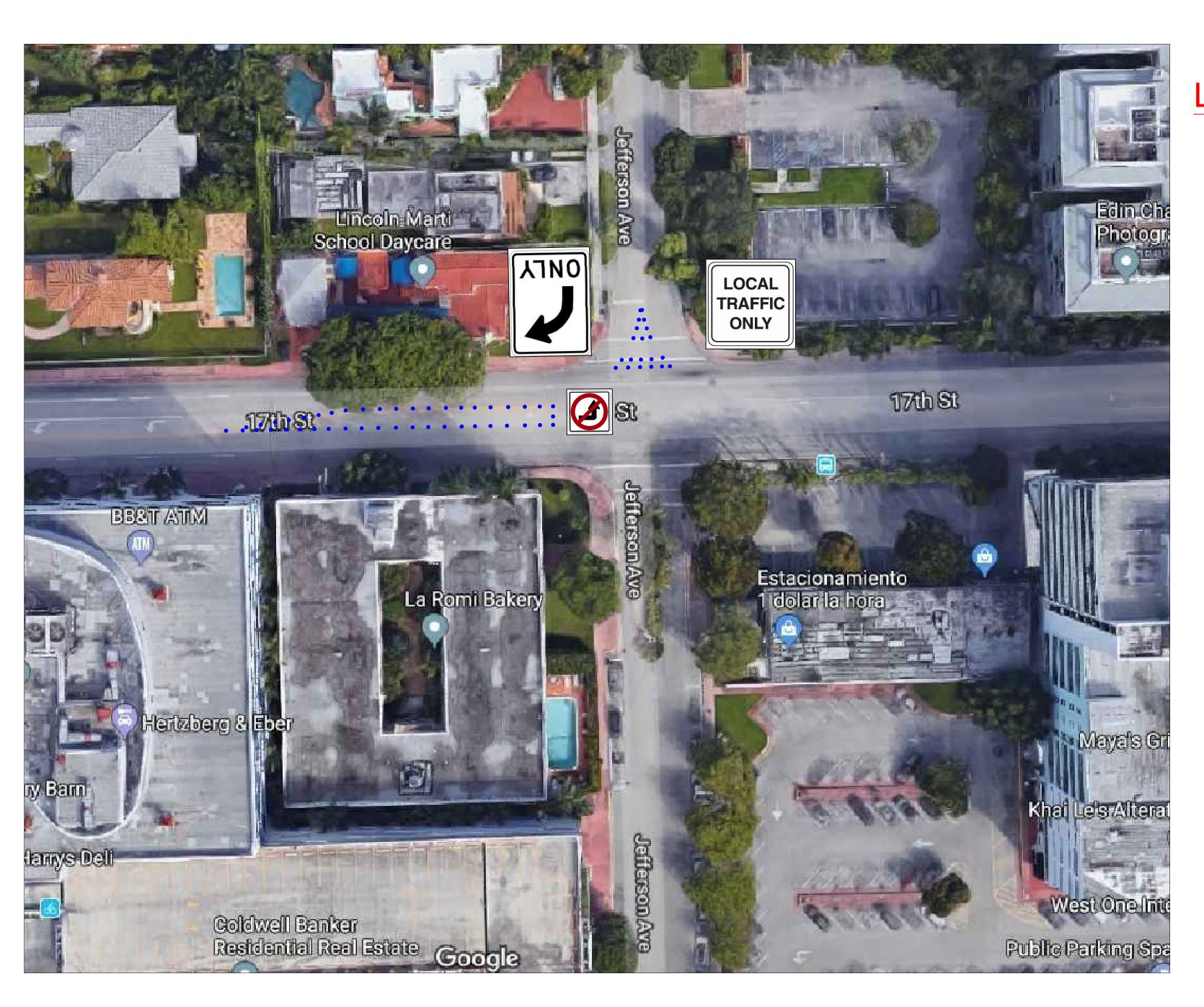


PLAN VIEW

MERIDIAN AVENUE AND 19TH ST- OPTION 2


DESCRIPTION: NEW IMPLEMENTATION. DELINEATORS AT 7 FEET SPACING






LENOX AVENUE AND 17TH STREET

•• DESCRIPTION: NEW LOCATION. SAME TREATMENT AS 17TH STREET AND JEFFERSON AVENUE






PLAN VIEW

MERIDIAN AVENUE AND 18TH ST

DESCRIPTION: Same set up as last time with the addition of delineators down the center of the road to make sure drivers do not exit left

DELINEATOR SPACING: 7 FEET





PLAN VIEW

JEFFERSON AVENUE AND 17TH STREET

DESCRIPTION: SAME IMPLEMENTATION AS LAST EVENT

