2727 Indian Creek Drive Miami Beach, Florida

HISTORICAL ANALYSIS









Report Prepared by: Charles H. Benson & Associates, Architects, P.A. 1665 Washington Av. 2nd. Floor Miami Beach, Florida, 33139 Phone: (305) 532-6161 Fax: (305) 532-6151 Date: January 1, 2022

I. <u>Index</u>

- I. Introduction
 - A. Index
 - B. Preliminary Remarks
 - C. Legal Description and Location Sketch
- II. Historical Analysis

1- INDIAN CREEK HOTEL

- A. Chronology
- B. Historic Photos and Postcards
- C. About the Architect, George L. Pfeiffer & Gerard Pitt
- D. A Historical Review of the Indian Creek Hotel

2- LA CORONA ANNEX RESIDENCE

- A. Chronology
- B. Historic Photos and Postcards
- C. About the Architect, Unknown
- D. A Historical Review of the Indian Creek Hotel

3-PANCOAST RESIDENCE

- A. Chronology
- B. Historic Photos and Postcards
- C. About the Architect, Russell Pancoast
- D. A Historical Review of the Indian Creek Hotel

4-SUN DECK APARTMENT HOTEL

- A. Chronology
- B. Historic Photos and Postcards
- C. About the Architect, Henry Hohauser
- D. A Historical Review of the Sun Deck Apartment Hotel

III. Historical Data from the City of Miami Beach

1- INDIAN CREEK HOTEL

- A. Building Card
- B. Microfilm

2- LA CORONA ANNEX RESIDENCE

- A. Building Card
- B. Microfilm

3- PANCOAST RESIDENCE

A. Building Card

4- SUN DECK APARTMENT HOTEL

- A. Building Card
- IV. Existing Site Data

1- INDIAN CREEK HOTEL

A. Photo Survey

2- LA CORONA ANNEX RESIDENCE

A. Photo Survey

3- PANCOAST RESIDENCE

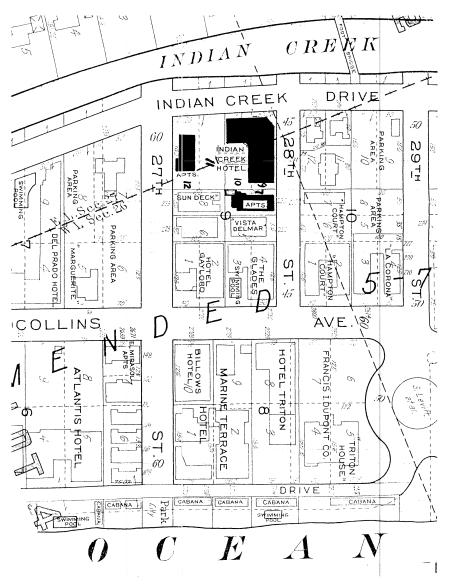
A. Photo Survey

4- SUN DECK APARTMENT HOTEL

- A. Photo Survey
- V. References / Bibliography

Preliminary Remarks

This historical analysis has been prepared on the Miami Beach Indian Creek Hotel (2727 Indian Creek Dr.), La Corona Annex Residence (230-28th Street), Pancoast Residence (2701 Indian Creek Dr.) and Sun Deck Apartment Hotel (233-27th Street).



Legal Description & Location Sketch

Lots 7, 9, 10, 11 & 12, block 9, amended plat of the Ocean front property of the Miami Beach improvement company, a subdivision recorded in plat block 5 at page 7 & 8 of the public records of Miami Dade County, Florida.

Also: the outlots on the westerly side of Indian Creek Dr. bounded as follows: bounded on the west by the easterly shore of Indian Creek; bounded on the east by the

westerly line of Indian Creek Dr.; bounded on the north by the southerly line of 28th. Street, also being the northerly line of block 9, extend westerly to Indian Creek, bounded on the south by the northerly line of 27th. Street, also being the southerly line of block 9, extended westerly to Indian Creek.

2727 Indian Creek Dr. Miami Beach

II. Historical Analysis

INDIAN CREEK HOTEL 2727 Indian Creek Drive



Chronology Historical Photos About the Architect A Historical Review of the Indian Creek Hotel

Chronology

- **1936-** Construction of the Indian Creek Hotel by Fred Howland Inc. for \$79,000 on lot 9 &10 on block 9. The owner was Harry Wasserman. The hotel designed by George L. Pfeiffer & Gerard Pitt, is a typical "L" shaped double loaded Corridor Hotel type consisting of 3 stories with 67 rooms, a partial basement and a Otis three door elevator. It has 72 feet on Indian Creek Dr. frontage, and 107 feet on 28th Street frontage with a depth of 45 feet and a height of 40 feet 6 inches. It was constructed with a concrete slab at the lobby finished with multicolor terrazzo pattern and wood joist for the rooms with concrete pile foundation. The date of the permit was April 3, 1936.
- **1952-** Construction of 20 feet by 40 feet swimming pool and a filter room on lot 11 on block 9 for \$17,000. Permit date was May 5,1952.
- **1969-** Replace of 126 casement window units with aluminum awning. The permit date was May13 1969 and the cost of the replacement was \$7,000.
- **1972-** Air conditioning and Appliance Center was installed in the hotel. Permit date was July 22, 1972 and the cost was \$21,500.
- **1985-** Installation of fire alarm panel, fire alarm bells and alarm pull stations. Date of the permit was February 22,1985.
- **1988-** Bulkhead restoration cost \$3,000. Date of permit was September 27, 1988.

Historical Photographs

City of Miami Beach Planning Department 1935 Atlas-Plate 9. Note: lots 7 & 8 of block 9 are labeled wrong in this atlas.

Photograph of Indian Creek Hotel from Indian Creek River, Florida Architecture and Allied Arts, 1937.

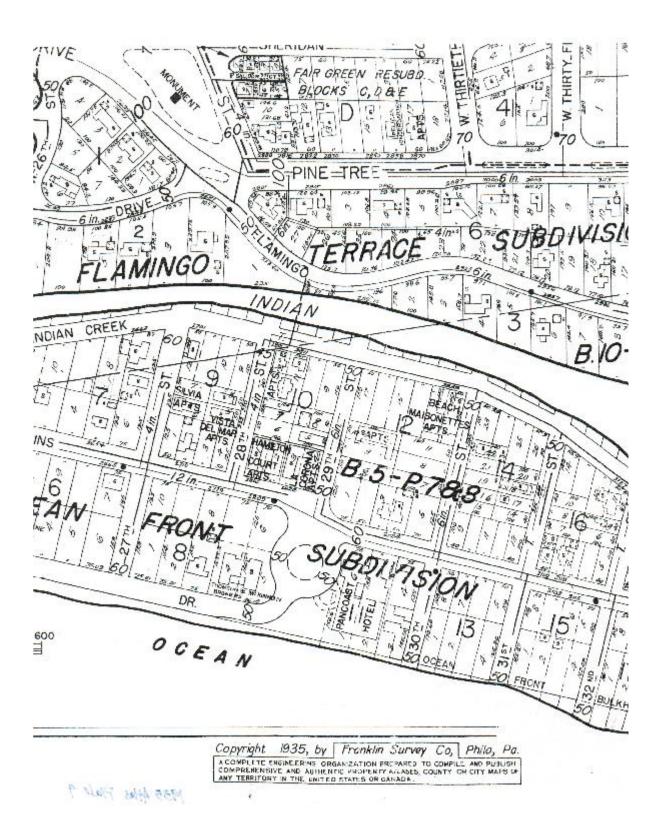
City of Miami Beach 1940 Sunborn Map.


Aerial view taken in 1941 of site looking the hotel, the relocated La Corona Annex Apartment, and Pancoast Residence. Abrams Aerial Survey Corp. Public Works Department at City of Miami Beach.

City of Miami Beach Planning Department 1952 Atlas-Plate 11.

City of Miami Beach Planning Department Retraced 1943, Updated 1985 Atlas-Plate 9.

Document from the City of Miami Beach, 2000.

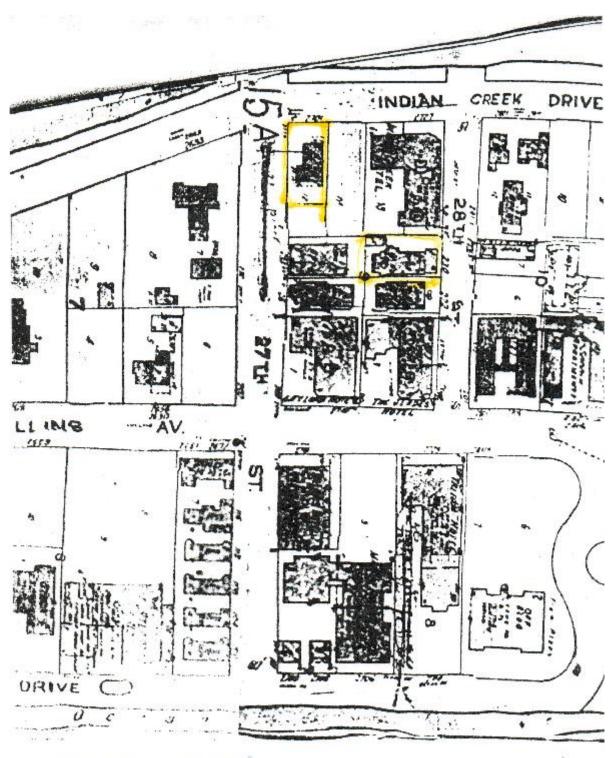




INDIAN CREEK HOTZI, MIAMI BEACH, FLORIDA


PFEIFFER & PITT, ARCHITECTS

L. E. TAYLOR & A. H. HAXTER: Associated Singularian Engineers Géneral GATRAGTRA Participation Difference Statement Marine Device Construction Difference Device Constructions Difference Device Device Difference D

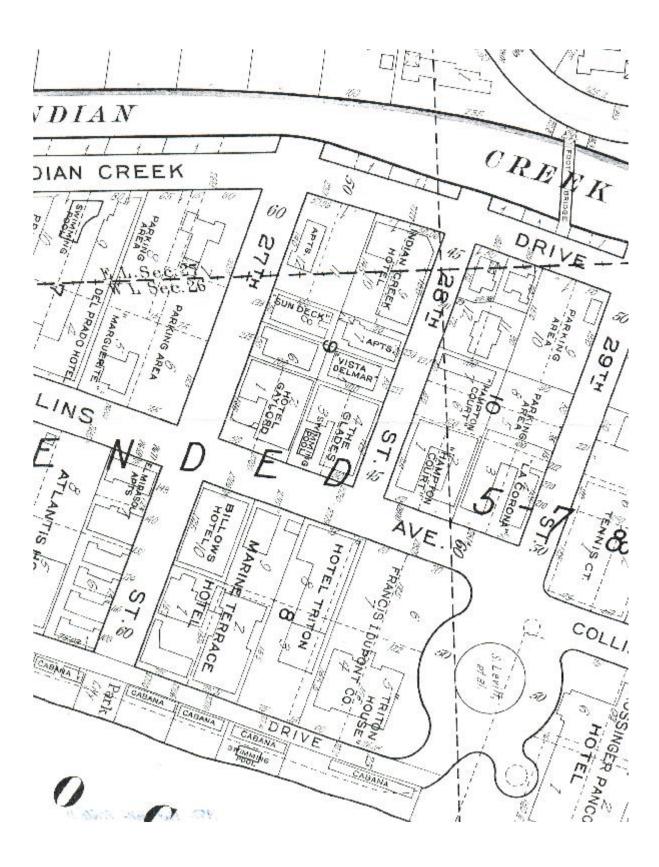


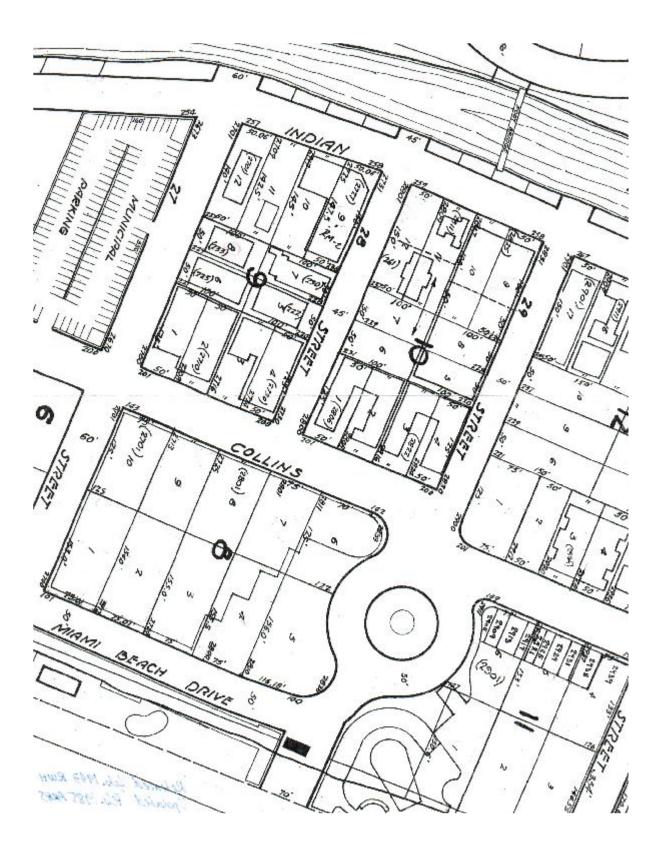
Sanborn Ung-cychaled 1900

2727 Indian Creek Dr. Miami Beach



Aerial view taken in 1941.





STATUS : Contributing :2731 Indian Crook Priver ADDRESS LEGAL FULL ADDRESS : TIT Judic Bruch Deve BUILDEING NAME : Inducan Greek- Ho test OREGENAL HAME : Induce treade Hotel ORIGINAL HAME : FOUL PEOLATER Comment 4.7+ FOLLOF : PREVIOUS NAME : IFFED HENCLADD INC. BUILDER DISTRICT: a., ZONINS CONST. DATE :/436 WAPT Dree BUILDING SHAPE: STYLE STYLE EXT. FABRIC HELGHT : STORIES 13 VINDOWS ROOF 1 CONSTR. TYPE : COORS PHOTO : ALTERATIONS : SPEC. FEATURES: SEE BOLCK INTERICR 12 SITE -4 ADJACENT SITE : SIGNAGE 1 STAT. SIGNIF. : ADD. DATE: ADO. ARCH. : ADD1TION : ADD. COMMENTS : SURVEYED BY : PR-1 TRUM RECORDENG DATE: 7 17/00 UPCATE : ORIG. USE/COST: TOTZL 6 + KONPOS sub stop that integrity Vary significant structure wign 10 COMMENTS



Assumetrically massed with a strong corner entrance defined by a double pair of full-building height fluted columns and double-door with me an orched transom, all flanking wood windows at the center of the first lavel with two (2) pairs of windows above it, defined by an orchitectural frame of fluted stractor and decorative relief. Remainder of structure define flanking the center entry defined by a regimented array of recessed square windows all fluted columns, culminating at a set stepped parapet with Curcular relief flathing

very significant public interior space.

The Architect George L. Pfeiffer

No personal information found.

The Architect Gerard Pitt

No personal information found.

Architecture of George L. Pfeiffer

1912- J. W. Warner House.

111 SW 5th Ave. 1912. Clasical Revival. Two and a half stories, poured concrete, stuccoed, 2-story portico, massive lonic columns. Interior is distinguished by detailed woodwork and central staircase. Home of the Warner family, which operated a floral business for 66 years. Now private offices. Private. N.R. 1983.

1921- Hahn Building.

140 N.E. 1st. Av. Commercial style with classical details, two stories. George L. Pfeiffer and Gerald J. O'Reilly, Architects. Private N.R. 1989.

1925- Huntington Building (Consolidated Bank Building).

168 S.E. 1st. Street. Commercial style. Louis Kamper, George L. Pfeiffer, and Gerald J. O'Reilly, Architects. Thirteen stories, exterior in clad stucco. A wide belt course separates the first and second stories. Articulated roof line contains 11 knight figures sitting atop an extension of the vertical piers. Private. N.R. 1989.

1925- Shoreland Arcade (Dade Federal Savings)

120 NE 1st Ave. 1925. Pfeiffer and O'Reilly, architects. 2 stories. Eight bays, each consisting of a large arched opening flanked by stylized pilasters embellished with masonry medallions sporting symbols of Florida history. The last remaining intact arcade in downtown Miami. Private. N.R. 1989.

Architecture of Gerard Pitt

1954-7300 Harding Avenue, Miami Beach.

1954- 650 72nd Street, Miami Beach.

1955- Saratoga Apartments, 6834 Harding Avenue, Miami Beach.

1957- 8080 Tatum Waterway Drive, Miami Beach

A Historical Review of the Indian Creek Hotel

Architect George L. Pfeiffer and Gerard Pitt designed the Indian Creek Hotel in 1936. It is a typical "L" shaped double loaded corridor hotel consisted of 3 stories with 67 rooms, a partial basement and a Otis three door elevator. It was constructed with a concrete slab at the lobby, finished with multicolor terrazzo pattern and wood joist for the rooms, with a concrete pile foundation.

It is a typical example of Art Deco Style with an asymmetrically massed and strong corner entrance defined by a double wood door with an arched transom, and flanking wood windows at the center. Above the entrance in the first and second level two pairs of windows, defined by an architectural frame of fluted stucco and decorative relieves. Remainder of structure flanking the center entry defined by a regimented array of recessed square windows and fluted columns. The building culminates at a stepped parapet with circular relief features.

The interior lobby space is very significant with a delicate Art Deco design involving a mix of modern decorative arts, abstraction, distortion, simplification, geometric shapes and intense colors. The Pecky Cypress wood at lobby ceiling, the decorative columns, the stone reception desk, the multicolor terrazzo pattern (green, white and yellow), the stone steps at the beginning of the corridors, the fire place, sconces and the chandeliers, makes an example of the modernist spirit of Art Deco and a substantial public interior space.

It is located in the Collins Waterfront Historic District of Miami Beach, that takes 44th Street for its northern boundary because of this original division of ownership (Collins to the south and Fisher to the north), and also because 44th Street separates an area of predominantly pre-World War II buildings to the south from an area of post war buildings to the north, beginning with the Fontainebleau. This is both a chronological and stylistic delineation. By coincidence, the street numbers, 22 to 44, correspond to the decades, 1920s to 1940s, of this areas predominant development. This neighborhood might well be called "The '20s to '40s District," connoting both its location and its era.

This Hotel is an example of the Deco and Streamline Modern styles within the nominated district are the Helen Mar, a landmark on the western shore of Lake Pancoast, by Robert E. Collins; the Traymore Hotel by Albert Anis; Sundeck Apartments by Henry Hohauser; the Lakeside Apartments by Harry O. Nelson; Hotel Alden by Nadel & Nordin; the Caribbean, Greenbrier and Grand Plaza Hotels by L. Dixon; towering Lord Tarleton (Ramada) Murray the bv V.H.Nellenbogen; and the Chevy Chase Apartments by Kinports & Blohm. These and many others were designed by the same master architects whose comparable works in the National Register Historic District have received worldwide acclaim.

But this proposed historic district entails much more than architecture. Nowhere else in Miami Beach is the entire span of the City's history represented by surviving physical evidence as it is in this 2-mile-long isthmus: from its origins in agriculture (Collins Canal), its founding families (John S. Collins and Thomas J. Pancoast home sites and original land ownership), its evolution as a residence (houses from the 1920s) and resort (oceanfront hotels), through the Depression (Art Deco buildings) and World War II (military hotels) to the early Postwar era (Postwar Modern hotels and garden apartments).

Not only is this a unique encapsulation of 20th century history, it is set in a wonderful waterfront landscape that has been celebrated from

the start for its natural beauty. This area is soon to be further enhanced by the Indian Creek Trail and Greenway project, a linear park which will extend from Collins Park (22nd Street) to 54th Street, along the eastern bank of Indian Creek. Both the Greenway project and planned enhancements to Collins Avenue will be wonderful complements to the Collins Waterfront Historic District.

2727 Indian Creek Dr. Miami Beach

II. Historical Analysis

LA CORONA ANNEX RESIDENCE 230-28th Street



Chronology Historical Photos About the Architect A Historical Review of La Corona Annex Residence

Chronology

- **1922-** Construction of La Corona Annex Residence by F.A. Fisher for \$7,800 on the N.E. corner of Collins & 29th street, lot 4 on block 10. The owner was Dr. Frank H. Davis. This one story residence was constructed of hollow tile with a foundation of reinforced concrete. It contained 6 bedrooms, 2 porcelain baths, 2 large porches (26'x8'). The date of the permit was December 4, 1922.
- **1923-** Addition of a Bath at the west side for a cost of \$200.
- **1923-** Addition of 2 stories garage and bedrooms house constructed with frame stucco for a cost of \$900. The permit date was October 17, 1923.
- **1924-** Moved residence to the present location on lot 7 on block 9 @ 230-28th street by M. W. Goode for a cost of \$3,200. The date of the permit was May 31, 1924.
- **1940-** Addition of two bedrooms to the north, new entrances at the west, and interior renovation by the Architect Martin L. Hampton for \$3,000. Permit date was May 11, 1940.
- **1943-** Alteration in one apartment unit for a cost of \$600. Date of the permit was July 7,1985.
- **1953-** New bathroom and new closet. Date of permit was February 18, 1953.
- **1955-** Air conditioning was installed with a cost of \$600. Date of permit was June 14,1955.
- **1972-** Repair of ceiling tiles and fix windows and closet. Date of permit December 1, 1972.

Historical Photographs

Miami Beach Directory, Aerial view from 1924. Before Residence was moved. Carolyn Klepser. Researcher.

Miami Daily News-Metropolis of May 31, 1924. Moving bungalow from site of \$110,000 Structure on Collins Av. Carolyn Klepser. Researcher.

Picture of a 1924 Brochure. Historic Museum Of South Florida.

Location Map of La Corona Hotel and relocated La Corona Annex. Brochure of 1924. Historic Museum Of South Florida.

Floor Plan of La Corona Hotel. Brochure of 1924. Historic Museum Of South Florida.

La Corona Apartments and La Corona Annex ("Neda al Mar") Season Rates. Historic Museum Of South Florida.

Aerial views taken in 1929 of site depicting the relocated La Corona Annex. Richard B. Hoit Aerial Atlas. Public Works Department at City of Miami Beach.

Document from the City of Miami Beach.



REVIEW

00

Ø.

0

HEAD OF LAST ON APARTMEN

KEAFH

rtrait Business and Will Take Vacation


Summer Trip

Veteran Photographer Quits

old

Bailding

<text><text><text><text><text><text><text><text><text><text><text><text><text><text>



Fine Galf Garrier and Gartyricovic Near

There are two excellent (S hale Gelf Cowner and tour other 18 hole courses just a liew miles away, only me q hale course within casy reach of La Corona, and a short trip by notar.

aw each Lioreign nerica—

e of this it is the it chains from the dimension t off the



÷

* M

1

Championics Cares are Player so These Course

One of the roost proving more at Minmi Beach 2. Teach, and an teach player used wart for a game at any four at the day. Many tournaments are held during the winter ensor-

or a Pole Fulls with two atlets restrict point that are but a forth distance from the La Con-und are the movem of all volume during the unit and are the movem of all volume during the unit

guns,


As Earling Mountly, Paper and Pairs:

l

h

However, if you set out seeking the threft of par-ues, speed or spert, but needing the and event, the is the assessment that here during the value sets were workline and set respective house well p-height and energy and you cave retrier house reto, neer all social and houses during

Plane semession that this interment of one Quarter or a Midion Dollars in La Cortsu Ammerea and Grounds was made with the apoding land



e winn neo ait traci ait

mace in ound in local an

are willing to pay the ardinary arethend express, n

our season is short-three to five meable-4 large c while at leisure is they require at herre, and, the

edge that a great majority of the "playes" of a Deited Stetes desire to high data and theres. In:

r researchin praits on the investment much model

to purelish steph accompaniane-schen auch acted. where are passibly, and no bere but for employ of .

in the second

Write or wire yest dislats and Noomber F the latter matrix is the orth possible "dim rescaling representations" for $\omega_{\rm eff}$ is repert with

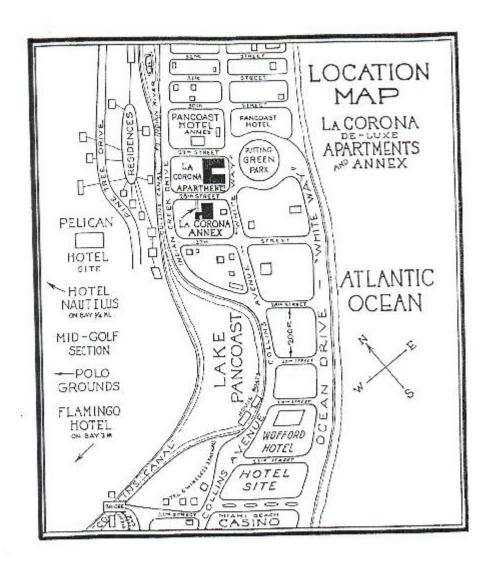
but its retycline apertments.



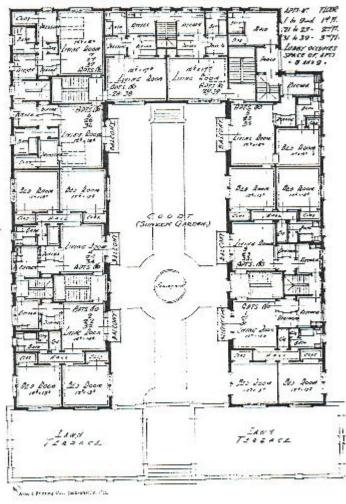
A complet Spanish Film, in a prime of tropical plantary more done done for lower treatment withing determine the Ocean and Johan Rase Price, Int. Sin Game Round, Tan H. Parrish, Josh Tao, Lay, Perebar Coll., Rater Pranta and Social and Price a Grange and Lander, and Ray Serrent & Reversion and Social and Social and Social International Sciences and Lander, and Ray Serrent & Reversion and Social and Social and Social International Sciences and Lander, and Ray Serrent & Reversion and Social and Social International Sciences and Lander and Ray Servers (2010) (2010).

must the state she and show one day

effectis south above present for the



· TYPICAL FLOOR PLAN.



Room Furnishings

East Liston Boon centains a first function and interaction spectrum effort Del, too experiment. Four Epitoltered Ford Forders and Charn. Seed Table, Bool writed Ford Forders and Charn. Seed Table, Seed writed Forder and the forder force and the forder there force and the forder View. Specific Releases write, Force, and the forder View. Specific Releases

Face EE Root certaint: Two biologant Soft with host Spring, Hair Marktraat, Gover Pacter P.J. Iown and Dr. Jaczer Batkett, Vanis Denser with Software, California, Fail Software, California, Fail Software, Chillion Mark-Bater Software, Software Read FoundStat, Pristand Competer, Sie and Burnian-Proof Wall Software, Line etc. 812, 160

Constraint Termin Termin on Byshin 'In-a-Door' Xerprin Beda with Hair and the set of the set and the set of the the set of the set of the set of the the set of the set of the set of the the set of the set of the set of the the set of the set of the set of the set of the the set of the set of the set of the set of the the set of the set of the set of the set of the the set of the the set of the the set of the the set of the se

(Please next the second sizes of these Boundary)

EACH EFFERENCIEF Containt: White Ensands, Electric Swine, Electer, Calmer, Gains Calmer, Sink Zofragerater, A 10 mm in a m Conking Utensila, Silver, China, Classifier, Linema electric, Calmer and Calmera electric containts and containt

POLICES DESCRIPTION of A PARTY AND A POLICY STREAM OF THE POLICY AND A POLICY AND A

kere Rouss have facet Percelains, Bullers Teiler, Cabinets with Swing-Zirrer, Unres and Bath-Unres Classics.

The Long, and failed the Ocean, is machinedly Furnished in Carved Mabarane, Reels and Beyon Water Colory, Has a Sunish Masterphere. The Phore and Origital Back

Le Gassie, Pren ar Sentine Garier al Sentine-part de Toster, gerennen Lardsourd with Berthbares in perfect the Berthbartsourd of which is is the center of which is a perfective Grant Merbie translate.

*
18
May
to
st
November
RATESSeason
CORONA
LA

A0004	1000Z	\$1500	\$1300	\$1000	\$400	\$3000		Stoves re, Bus	
TU CONCILIA TO THE	2000	FIVE-ROOM, OCEAN APARTMENTS, No's. 1, 21, 21, 21, 22, 200 us. 5600; April \$150. or Monthly, Nov. \$150; Dec. \$300; Jan. \$500; Feb. \$600; Mar. \$600; April \$150.	FIVE-ROOM, PATIO APAKI MENTS WIN 5500; Feb, 5500; Mar. 5500; April \$125. or Monthly, Nov. \$125; Dec. \$200; Jan. 5500; Feb, 5500; Mar. 5, 25 and 35	į	THREE-ROOM APARTMENTS, CLANNERS 350; Feb. \$350; Mar. \$350; April \$76. or Monthly, Nov. \$75; Dec. \$100; Jan. \$350; Feb. \$350; Season	HOTEL-ROOMS with Bath and SLEETING-COULY, Monthly \$50; Season \$200	LA CORONA ANNEX, "Neda-Al-Mar", (See pages 4 and 5), Season only LA CORONA ANNEX, "Neda-Al-Mar", (See pages 4 and 5), Season only	TERMS: For Season, 10% on reservation, 40% on reservation. Frices include complete house-keeping equipment, Linens, Electric Stoves Monthly Rates are cash with reservation. Prices include complete house-keeping equipment, Linens, Electric Stoves	and its in the second state of the second stat

In ordering, Please give 1st, 2nd, and 3rd, choice of apartments, as several are already engaged. eervice -

2727 Indian Creek Dr. Miami Beach



Aerial views taken in 1929.

STATUS : Gartribusting / An CRETTERIA : C. E. F. Al and an Inc. CREW 1230 28th 51 ADDRESS LEGAL FULL ADDRESS : SECOND ADDRESS: DISTRICT: ZONENS CONST. DATE :192 2- 192 2-- 852 : Med - Alissian STYLE BUILDING SHAPE: EXT. FABRIC : STORIES :/ HEIGHT : VINDOWS : 1422 ROOF DOCRS CONSTR. TYPE : PHOTO : ALTERATIONS : SPEC. FEATURES: "Militaire adopte" log tile was, normal and an dear, deconstice store a debellager. Chinary; blog cligenally had on open view to Indian Creeke (wheatimes INTERICR : In west side); ganage blog in "New (to sough) SITE ADJACENT SITE : SIGNAGE ADDITION : Z-STORY GARAGE HOUSE BY CHOURD, 1923 - CHORN ADD. COMMENTS : AND FORCH ADD. ARCH. : SURVEYED BY : Pf-DRIG. USE/COST: Dec. ADD. DATE: UPDATE : 47, 800 -+ (Scenne "Annea" Cottage for La Corrace + pty- at 2614 (or assay) RESIDENCE ORIG. USE/COST: : Eldert bldg. in proposed hust district (Bldg, permit # 515) Stignally the Kingelen of Dr. 1 Pirs Frank Dives - soc mound Dudy theory heterali, Man 31 190 COMMENTS Metrophis, May 31 1914

The Architect, Unknown

2727 Indian Creek Dr. Miami Beach

A Historical Review of La Corona Annex Residence

La Corona Annex Residence also known as "Neda al Mar" was built in 1922 for Dr. Frank Davis, on the N.E. corner of Collins Avenue & 29th street, lot 4 on block 10, oriented in the east-west direction. This one story residence was constructed of hollow tile with a foundation of reinforced concrete. It contained 6 bedrooms, 2 large porches (26'x8'), fireplace with a decorative appliqué, and 2 porcelain baths. The exterior is of heavy rough stucco and parapets with angled clay barrier tile, window sills are 4" wide slope concrete.

This residence is a fine example of Mediterranean Revival Mission based on a rectangular floor plan, feature massive and symmetrical primary façades. It has rough stuccoed wall surfaces, flat roof, front pediment and decorative fabric awnings on all the larger openings. The Porches provided an integral element of the style; the arch in the front entrance with the openings took the form of a loggia with columns.

In September 1923, an addition was added with a value of \$200, we assume it was the bathroom to the north. In October 1923, an addition of a two story garage and bedrooms above with a value of \$900 was constructed to the north of the residence.

In 1924 the Residence was moved for a value of \$3,200 from Collins Avenue to lot 7 on block 9 at 230-28th street, and reoriented in the north-south direction, because the owner commenced construction of a 3 story "U" shaped hotel called "La Corona Apartments", designed by Martin Hampton. This residence became part of the Main Hotel and thus called La Corona annex.

In 1940 the Architect Martin Hampton designed an Art Deco addition consisting of two bedrooms at the front, enclosure of the front porch, two new entrances at the west, and interior renovations for a value of

2727 Indian Creek Dr. Miami Beach

\$3,000. But the result of the construction wasn't the Martin Hampton design. Most of the principal details of the original design and the new additions were altered, example of this is the new tile laid over the existing in the opposite direction and a hip roof versus a deco parapet and the removal of the primary masonry pediment over the celebrated porch.

Continued interior renovations have diminished the interior character of the residence with the additions of a kitchen, bathroom and closets in July 1949, February 1953 and May 1962. Also the rear porch was filled in with glass that deviated from the original style.

2727 Indian Creek Dr. Miami Beach

II. Historical Analysis

PANCOAST RESIDENCE

2701 Indian Creek Drive



Chronology Historical Photos About the Architect A Historical Review of Pancoast Residence

Chronology

- **1932-** Construction of Pancoast Residence by Day Labor for \$10,000 on lot 12 on block 9. The owner was E. H. Thatcher. This two-story residence, designed by Russell Pancoast has 25 feet of Indian Creek Dr. frontage with a depth of 52 feet and a height of 20 feet. It was constructed of concrete block with a foundation of concrete piling. The date of the permit was March 15, 1932.
- **1959-** Change of the roof for a white memento shingle tile for a cost of \$880. The permit date was April 27, 1959.
- **1971-** Replace of 9 windows for a cost of \$510. The date of the permit was May 18, 1971.
- **1972-** Air conditioning was installed with a cost of \$2,000. Date of permit was July 31,1972.

2727 Indian Creek Dr. Miami Beach

Historical Photographs

Document from the City of Miami Beach, 2000.

1271 Indian Creek Pr. STATUS : Contro buling ADORES5 LEGAL GRITTRIA I C. C. FULL ADDRESS : SECOND ADDRESS: DRIGINAL NAME : BUILDING MAME : ORIG. ARCH. : RUESell Pancoust PREVIOUS NAME : FOL10# : BUILDER : DAY LABOR CONST. DATE 1/9/3-2-STYLE 2000 - 2 DISTRICT: HEIGHT : WENDOWS ROOF : TILE CONSTR. TYPE : DOORS . PHOTO : ALTERATIONS : SETE ADJACENT SITE : SIGNAGE STAT. SIGNIF. : ADD. ARCH. : ADD. CATE: ADDITION ADD. COMMENTS : RECORDING DATE: 7 1100 SURVEYED BY : PE/TEM DRIG. USE/COST: DUILEX 410,000 UPDATE :





2701 Indian Creek Dr. STATUS : Cruthing bedag ADDRESS LEGAL - 24 GRITERIA - C FULL ADDRESS : SECOND ADDRESS: ORIGINAL NAME : ORIG. ARCH. : RUSSell Fériculart-BUILDING NAME : PREVIOUS NAME : HUTLDER : DAY LAPOF CONST. DATE : 1932-STYLE : Proto-formed South and Shape: EXT. FABRIC : STOPIES : FOLID# : DISTRICT: STORIES :2-HEIGHT : 7112 RCOF VENDOWS 1. CONSTR. TYPE : COORS ALTERATIONS : PHOTO : spec. FEATURES: multiples and the second conf with wooden eves, orched windows and window openings, coral rock veneer on exterior interior : of fill place and exterior balconies. SITE ACUACENT SITE : SIGNAGE : STAT. SIGNIF. : ADDITION ADD. ARCH, : ADD. DATE: 1.0 ADD. CONMENTS : SURVEYED BY : PE-/TEM RECORDING DATE: 7 1/700 ORIG. USE/COST: DOPLEX 110,000 UPDATE : COMMENTS

The Architect Russell Pancoast

Russell Pancoast (1898 – 1972) is one of the most celebrated architects in Miami Beach that has designed structures in this brieflived but very significant style, including V.H. Nellenbogen, Henry Hohauser, and T. Hunter Henderson. The predominant exterior material of Med/Deco Transitional was smooth stucco with raised or incised details. Featured stucco areas were often patterned or scored. Keystone, either natural or filled and colored, was frequently used to define special elements. Windows ranged from wood and steel casement to wood double-hung, and even large single windows in gracefully curved masonry openings.

Russell Pancoast was Collins John Collins' grandson. Collins was joined in Florida by his sons Arthur, Lester, and Irving Collins, and his daughter Katherine and her husband, Thomas J. Pancoast. On June 3, 1912 the family formed the Miami Beach Improvement Company. This appears to be the first official use of the term "Miami Beach," even before the town was incorporated. The Company platted some of Collins' land holdings for sale and dredged the marshy southern end of Indian Creek. Russell Pancoast, later recalled that what is now Lake Pancoast was originally "a grass flat covered with six inches to a foot of water at low tide and perhaps another foot at high tide." The Company also planned two other ambitious projects: a canal linking Indian Creek to Biscayne Bay, and a 2.5-mile-long wooden bridge across the Bay.

In 1914 the Pancoasts opened the Miami Beach Casino on the ocean at 23rd Street. It was the island's third bathing pavilion and the first to have a swimming pool. Carl Fisher bought it two years later, refurbished it and renamed it the Roman Pools, with a distinctive windmill that served as a pump to fill the pools with seawater. The windmill was heavily damaged in the 1926 hurricane, but remained standing as a beachfront concession stand when it was demolished in the 1960s. This is now the site of the Holiday Inn in the proposed historic district.

Russell Pancoast, Collins' grandson, later recalled that the Collins farm buildings were situated on the west side of Indian Creek at about 41st Street. There was also a "farm dock," probably at the site where Russell Pancoast himself designed the first 41st St. in 1929.

In 1979, the Pancoast buildings and many other structures on Miami Beach were incorporated into the National Register of Historic Places. Among those spearheading the campaign to recognize the Miami Beach Art Deco District was Diane W. Camber, the Associate Director of the Miami Design Preservation League.

Architecture of Russell Pancoast

1926- Cushman School. The design for the V-shaped Mediterranean Revival style building was based on a plan envisioned by Dr. Cushman.

1929- Designed the first Bridge over Indian Creek.

1930- Designed of an Art Deco Building for the Miami Beach Public Library and Art Center. This was Miami's first public building with an exhibition space for the fine arts, and it was designed to preserve the symmetry of the formal gardens of Collins Park, which had been donated to the City by Collins and laid out in the 1920s. In 1963 the City of Miami Beach accepted the gift of the art collection of John and Johanna Bass upon condition that it would maintain the collection in perpetuity, provide for the exhibition of the collections, and keep it open and available to the public. The building, which had served as the Miami Beach Public Library and Art Center, was renamed the Bass Museum of Art to honor its donors, and it has been drastically modified by Irata Isoyaki. This building is now the centerpiece of the city's historic district and was placed on the National Register in 1978.

1936- Single-family Residence at Pine Tree Dr., with 6 bedrooms and 6 bathrooms has elegant & pristine details elaborate arched entry flanked by theater media room, wet bar & guest room.

1940- Russell Pancoast was hired to develop a water control system for the western part of the Peter's land holding and to developing master plan for the city of Plantation.

1950- designed buildings on the University of Florida campus including The Hub.

A Historical Review of Pancoast Residence

The Pancoast Residence was designed by Russell Pancoast in 1932. This two stories residence was constructed of concrete block with a foundation of concrete piling, concrete floor at the front porch and wood joist floors.

This residence is a fine example of a Vernacular Early Transition Architecture. The wood-frame construction, gable roof, overhanging eaves with modest chamfered square wood out riggers, arched openings in the front porch, coral rock veneer in the exterior of the protruding fireplace and usable from both levels, wood casement windows, wood multi lite and doors the exterior wood balconies with wood verandas are architectural characteristics that distinguish this type of common method of early construction in South Florida.

The façade design is very subtle, consisting of smooth stucco with minute score lines depicting the masonry block and keys heading the doors and windows. The design of the balconies, balustrades and handrails are simple yet well articulated. They are reflections of the house interior and not a decorative aggregate.

Noted for stark simplicity in the floor plans, is a rectilinear structure in form with little elaboration. Functional elements supply the only decoration; example is the stair with the decorative wood balusters, the curved handrail, the square stone appliqués in the fireplace with minimal protrusion and molded window sills.

This residence had many alterations along the years that changed the initial design in 1932 of Russell Pancoast. The addition of a one story porch to the north in the second level and a two story to the south with a mimicked stucco pattern inside and out changed absolutely the simplicity of the initial floor plans and the image of the house, now is a residence with a tower to the south that cuts the continuity of the balcony in the corner.

The openings in the front porch at the first level and the open solarium at the second level were filled in with glass, that deviated from the original style of the house.

Continued interior alterations have diminished the functionality of the house, with new closets, a kitchen in the second level, bedrooms connecting between each other and windows inside the house are a product of the south porch addition.

This Residence is situated in the Collins Waterfront Historic District; this Historic designation will revitalize this area, promote the restoration of many neglected properties such as this one as well as their adjacent neighbors, and provide a visual history lesson for visitors and residents alike. At the start of this new century, establishing this Historic District is a wonderful way for the City to celebrate its roots in John S. Collins, the Pancoast family, and the dedicated entrepreneurs, owners, architects, residents and visitors who have contributed so richly to the history of Miami Beach.

2727 Indian Creek Dr. Miami Beach

II. Historical Analysis

SUNDECK APARTMENT HOTEL 233-27TH STREET



Chronology Historical Photos About the Architect A Historical Review of Sun Deck Apartment Hotel

Chronology

- **1935-** Construction of Sundeck Apartment Hotel by Bobker Construction Company for \$17,000 on lot 8 on block 9 under permit #7256. The owner was Richard Dobb. This two-story multifamily residence consisted of 4 units, designed by Henry Hohauser has 40'-0" of 27th Street frontage with a depth of 59'-4" feet and a height of 24'-5". It was constructed of concrete block with a foundation of spread footing. The date of the permit was August 22, 1935.
- **1936-** Construction of a 3 room and 1 apartment by Bobker Construction Company for \$8,500 under permit #8775. The date of the permit was September 21, 1936
- **1939-** Construction of enlarging 2 apartments by William Bordeaux Architect for \$1,000. The date of the permit was September 20, 1939
- **1968** Construction of a second story addition (15'-0"x15'-8") by Thomas Kelly Engineer for \$1,500. The date of the permit was December 3, 1968

2727 Indian Creek Dr. Miami Beach

Historical Photographs

Document from the City of Miami Beach, 2022



The Architect Henry Hohauser

Henry Hohauser (1895–1963) was the first and one of the most influential architects on Miami Beach. He first came to Miami Beach in the late 1920's and commuted between New York and Miami Beach for several years before permanently settling in the mid 1930's.

A graduate of the Pratt institute in Brooklyn, New York, Hohauser worked in a large New York office while the 42nd street skyscrapers were being erected. He then became an ardent follower of the modern movement. The combination of his stimulation for the modern movement along with his ties to affluent bankers and realtors of the booming post-depression resort scene in the Catskills, allowed him to design several Art Deco buildings in Miami Beach, while influencing his peers to do the same.

After Henry Hohauser's first visit to Miami Beach in the late 1920's, he designed over 300 buildings on the Beach where 116 were located in the City's Art Deco District. One of his creations is the Sundeck apartments. Hohauser is known for his modern-machine like buildings including Art Deco with "streamlined curves, jutting towers, window "eyebrows," and neon" yet the Sundeck incorporated an Art Deco style, which complements the Indian Creek hotel directly cattycorner behind (built the same year). In addition to the Sundeck Apartments, other buildings designed by Henry Hohauser are the Century Hotel, the Cardozo Hotel, and the Neron Hotel.

2727 Indian Creek Dr. Miami Beach

Architecture of Henry Hohauser

1935 The Sun Deck Apartment Hotel The An-Nell Hotel The Colony Hotel The Edison Hotel

1936 The Collins Plaza Hotel Coronet Apartments The Davis Hotel The Ed Lee Apartments The Park Vendome The Peter Miller Hotel The Sassoon Hotel The Taft Hotel

1938 The Essex House Hotel The Park Central Hotel

1939 The Cardozo Hotel The Commodore Hotel The Collins Park Hotel The Century Hotel The Greystone Hotel The Governor Hotel 1211 Pennsylvania Avenue

1940 The Neron Hotel The New Yorker Hotel Hoffman's Cafeteria

A Historical Review of Sun Deck Apartment Hotel

The Sundeck Apartment Hotel was designed by Henry Hohauser in 1935 for Richard Dobb. This one & two-story multifamily residence consisted of 4 units and located approximately 20' from the front property line. A private roof top terrace occurred over the one story portion on the south side. It was constructed of concrete block with a foundation of spread footing. During construction on the following year in 1936 a 3 room and 1 apartment one & two story addition to the front and side of the building mimicking the same façade and low planter was added. A private roof top terrace occurred over the one story portion again on the south side. In 1939 another one story addition was added to the rear of the original 1935 building construction of enlarging 2 separate apartments by a different architect. In 1968 a second story addition was added on the SE corner to fill in the roof top terrace.

2727 Indian Creek Dr. Miami Beach

III. Historical Data from the City of Miami Beach


INDIAN CREEK HOTEL 2727 Indian Creek Drive



Building Card Microfilm

INDIAN GREEK HOTEL Owner Harry Waggerman	181	Mailing Address (W 51AN CREEK: HUTE- Nailing Address (N 51AN CREEK: HUTE-	NDIAN CI	Permit No.	076- 8123	
& 10 Block Contractor	9 Subdivis Fred Howland, Inc.	Subdivision M. B. Imp. Co. C. F. No. 2731 G. Inc. 1710 4 Address	B.Imp.Co.C.F.	No. 2731 Address	Street Indian Greek Date Apr. Drive	Date Apr. J. 1936
Architect Geo. L Pfeiffer	fter:	Taylor & Bexter, engre.	er, engre,	Address		
Depth Depth	144	Height 3 atory	ory	Stories 1	Stories 1 Otis Elevator Use	HOTE
Type of construction Con Slab &	n Slab &	Cost \$79,000.00	Q	Foundation	Foundation concrete pile	Roof B-
Plumbing Contractor		m #8950		Address	-	Date Apr. 16-19
DNo. fixtures 216	Gas 10	Rcugh approved by	by			Date
SNo. Receptacles		People's Gas	co# 11670-		3 Gas-	Dec.17-1938
Plumbing Contractor				Address		Date
No. fixtures set		Final approved by	Å,			Date
Sewer connection 2-		Septic tank		Make		Date
ECE	Ace El	Electric Company #6651	* #6651	Address	i.	DateJune 3-1936
Flectrical contactor			F	1	Temporary service	Baw -Apr. 7-1936
No. outlets 369 Heaters Receptacles 196 Rouch approved by	1.9	Stoves Meters 4	Motors +	Date	Ace Electric-	#6450
Flectrical Contractor	Ace Ele	Ace Electric Co. #6	#6777	Address		Date July 1-193
No. fixtures set 175		Final approved by	by			Date
Date of service						
Alterations or repairs # 15216- Electronations & 16518- Acold	# 15216-	irs # 15216- 1 Pole 81gn- 16513- Acolite Neon Co	1	\$100 - Acolite Sign 1 neon transformer	n do.	Date Dec.13-19 Dec.13-1940
T X	# 19921	Electric. l service - Painting exterior Repair fire damage	ervice for erior - Ru damage - C	Peter Fan dolph Beu	<pre>20r Peter Fan Bost - 12/30/1941 - Rudolph Beutsch, painter \$ 1,400 Apr.17,19 - G. A. Chapman, contractor: \$2,500 Nov. 27.</pre>	41. ,400 Apr.17,19 82,500 Nov. 27.

<pre>BUILDING PERMIT # 32361 Painting, exterior only- Air Placement Concrete & Painting Corp., sontract # 38400 SwINWING POOL - 20 X H0 - & Filter room = Pinme call from Dade Health Dept. # 38400 SwINWING POOL - 20 X H0 - & Filter room = Pinme call from Dade Health Dept. # 75, 1950 # 75, 1950 # 75, 1950 # 2010 Owner, H. Wasserwant Paint exterior - 5000 - 4/2/66 # 82347 Yale Ogron ME Co: Replace 126 window units with aluminum awning \$7000 5/13/69 # 82501 - Owner - Fremise paint exterior - 5000 - 4/2/66 # 82501 - Owner - Fremise paint exterior - 5000 - 4/2/66 # 2110-Air Conditioning and Appliance Center - 76-60 Ten Total(Wind) Air Conditioning-\$21,500-6-22-72 # 02089-Fremise Permit 67 units 575 fee-11-17-72</pre>	owner exterior painting \$2,000.	<pre># 33274 Hurst Drilling & Equipment: 4" supply well - April 24, 1952 33376 A. J. Hild: 1 swimming pool trap - May 21, 1952 - 1 gas meter set - \$5.00 - Peoples Gas System ice1 Gas Piping6/23/81 ice1 Gas Piping6/23/81</pre>	<pre>T # 36658 Best Electric Co: 2 switch outlets, 2 receptacies, 4 11ght outlets, 4 fixture 1 centers of distribution, 2 motors- June 2, 1952 OK, H. Rosser, 2-20-53 #67052 Miami Beach Electric Co: 1 service equipment 6/5/69 ctric Co. 1 Service 675 AMP-6-2-72 ocean Elect - 1 fixe alarm pamel, 7 fixe alarm hells, 10 fire alarm pull sta</pre>
BULLDING PERMIT # 3238 # 384 Profest Margerman: #85581 - Owner - Premis #2110-Air Conditioning # #2110-Air Conditioning #	421049 10/20/81 owner	<pre>FLUMBING PERMIT # 332 # 333 6/11/81 = %9554 = 1 g #5960550car Service1 #</pre>	ELECTRICAL PERMIT # 36658 #69720-Ocean Electric Co #80054 2/22/85 Ocean Elect



	ISSUED	DATE
	HQ.	PROCESS
OUTVICTAGE RESTORATION	OF WORK	DESCRIPTION
	COST	WORK
		CUMULATIVE
	X	APPRAISED BLDG.
	COMMENTS	
21105.59	PERMIT NO	BUILDING

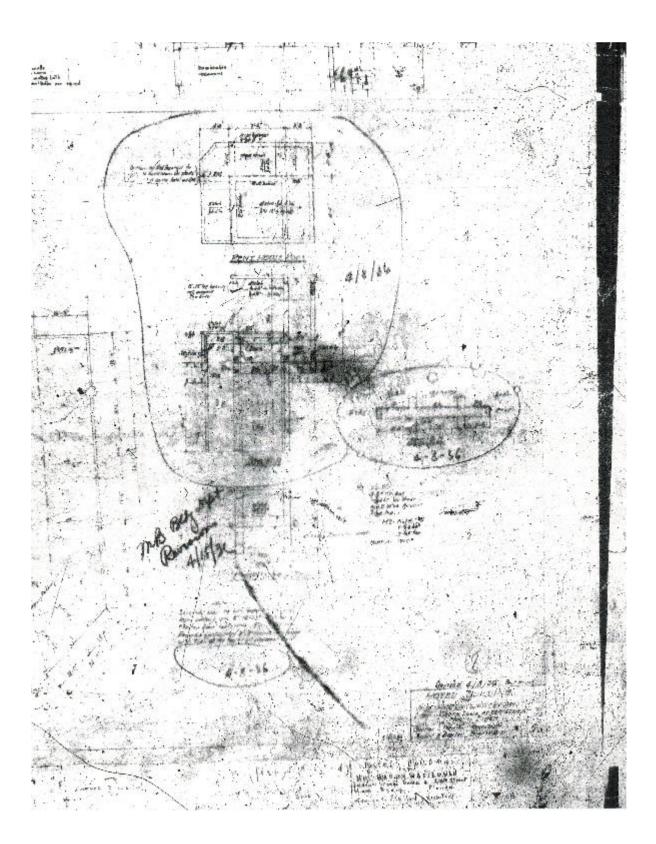
MU/BUSINESS AND/OR PROJECT Description Circle Risk Mut or But or Accross Accros Accross Accross	R S ADDMTIONAL COUND N A ADDMTIONAL COUND ext D-Techtor Factors V. Mold W Will Solve State ADDMTIONAL COUND ext D-Techtor Factors V. Mold W Will Solve State ADDMTIONAL COUND ext D-Techtors Factors V. Mold W Will Solve State ADDMTIONAL COUND ext A Newson remained factors ADDMTIONAL COUND ext A Newson remained factors ADDMTIONAL COUND ext A Newson remained factors ADDMTIONAL COUND ext A ADDMTIONAL COUND ADDMTIONAL COUND
	Landon Contraction Contract Contract (Contract (Con
110- 110- 110- 110- 2235 2245 2245 2245 2235 2255 2266 2246 2241 2345 2366 2346 2345 2346 2346 2346 2345 2346 2346 2346 2346 2346 2346 2346 2346 2346 2346 2346 2341 2346 2346 2346 2341 2346 2346 2346 2341 2346 2346 2346 2341 2346 2346 2346 2341 2346 2346 2346 2341 2346 2346 2346 2341 2346 2346 2346 2341 2347 2346 2346 2341 2347 2346 2346 2341 2346 2346 2346 2344 2346 2346 2346	11(p. 11)a 21(b)a 21(b)a 21(c)a 21(c)a
	2004 2004 2004 2004 2004 2004 2004 2004
2000 2000 12986 12986 12985 12985 11885 12985 2666 2805 2985 2985 2985 2985 2985 2985 2985 298	26001 26001 1986 1986 1986 1986 1986 1986 1986 198
2000 2000 2000 15220 15220 1103 1103 1103 1103 1103 1103 1103 1	2000 2000 2000 15222 15222 15222 1110 2468 1110 2468 1110 2468 2605 2605 2605 2605 2605 2605 2605 2605
12680 3-Minitry M 15282 3-Minitry M 15282 17.Mugroli A 15282 11.4Mitry OI 21198 11.14Mitry OI 21198 21.9254/20 A 21198 21.9254/20 A 21195 24.4Mitry OI 21195 7-Autorioliti A	2000
13382 17.444201 12382 17.444201 12382 17.444201 12382 17.444201 12382 17.444201 12382 17.444201 12382 17.444201 12382 17.444201 12382 17.444201 12382 17.444201 12382 17.444421 12387 17.444421 12387 17.444421 12387 17.444421 12387 17.444421 12387 17.444421 12387 17.444421 12387 17.444421 12461 17.444421 12562 17.444421 12663 7.4444912 12663 7.4444912 12663 7.4444914 12663 7.4444914 12663 7.4444914 12663 7.4444914 12663 7.4444914	15282 17.04201 15282 17.04201 2195 11.0444 2195 11.0444 2195 11.0444 2195 11.0444 2195 10.0441 2195 20.0456 2195 20.0456 2195 20.0452 2195 20.0452 2195 20.0452 2195 20.0452 2195 20.0452 2195 20.04124 2195 20.04124 2195 20.04124 2195 20.04124 2195 20.04124 2195 20.04124 2195 20.041244
15282 17.449,01 A 2195 17.449,01 A 2195 11.444,01 A 2195 11.444,01 A 2195 11.444,01 A 2195 3.054,00 A 2195 2.054,00 A 2105 A 2.054,00 2105 A 2.049,00 2105 A 2.049,00 2106 2.049,00 A 2106 A 2.049,00 2107 2.049,00 A 2108 2.049,00 A	15282 17.442,01 A 2198 11.444,01 A 2198 11.444,01 A 2000 6.000,00 A 2000 7.44407 A </td
21:95 11-May Oli A 24:95 11-May Oli A 24:96 6-004/96 A A 24:96 10-004/91 A B 24:96 10-004/91 A B 24:07 20-004/92 A A 27:09 10-004/91 A B 28:04 10-004/91 A A 29:05 7-444/92 A A 29:05 7-444/92 A A 20:05 7-444/92 A A	2195 11444y 04 A 24665 6-00456 A 1105 6-00456 A 1105 6-00456 A 1105 7-04460 A 2010 7-04420 A 2010 7-04400 A 2010 7-04400 A 2010 7-04400 A 200
Indugin Zits 2468 6-00160 /itel Warrin of front stages and kersaco 1 PP 1 PP 1 PP 1 PP Warrin of front stages and kersaco 1 PP 1 PP 1 PP 1 PP 1 PP Marrin of front stages and kersaco 1 PP	April Zhak Jeller 6-004/06 Å An of fractisation and terration 1 (F) 11 (F) 10 (Lot) An of fractisation and terration 0 (H) 6 (Dot 100) A An of fractisation and terration 0 (H) 6 (Dot 100) A An of fractisation 0 (H) 6 (Dot 100) A An of the state 0 (H) 7 (H) 7 (H) An of the state 0 (H) 1 (H) 7 (H) A of the state 0 (H) 1 (H) 7 (H) A of the state 0 (H) 1 (H) 1 (H) 7 (H) A of the state 0 (H) 1 (H) 1 (H) 1 (H) A of the state 0 (H) 1 (H) 1 (H) 1 (H) A of the state 0 (H) 1 (H) 1 (H) 1 (H) A of the state 0 (H) 1 (H) 1 (H) 1 (H) A of the state 0 (H) 1 (H) 1 (H) 1 (H) A of the state 0 (H) 1 (H) 1 (H) 1 (H)
Micro of front stages and lerreaco (1) (1) (1) (2) <	Mild florin stage and kmooc 10°Ft 116° 116° 150° 160° <
International OPU R2/M Zh-Marcuis IA International OPU R2/M Zh-Marcuis IA Zelational Zelational Zelational Zelational Zelational Zelational Zelational	OHU R270 D2-80-05 /stack Anternation OHU R270 Z2-80-05 /stack Anternation OHU R270 Z2-80-05 /stack Anternation OHU R250 Z-444-07 /stack Anternation OHU R255 Z-444-07 /stack Anternation OHU R255 Z-444-07 /stack Anternation OHU R255 Z-444-07 /stack Anternation OHE R255 Z-444-07 /stack Anternation OHE R265 Z-444-07 /stack Anternation OHE R265 Z-444-07 /stack Anternation OHE F265 2-444-07 /stack Anternation OHE F7825 2-444-07 /stack
Million OPE Notice Annual Annual <td>римитенка Полтание Толтание Толтание Полт</td>	римитенка Полтание Толтание Толтание Полт
Composition Composition <thcomposition< th=""> <thcomposition< th=""></thcomposition<></thcomposition<>	410 1410 14111 1411 1411 1411 1411 1411 1411 1411 1411 1411 1411
A Designer Condition All All <t< td=""><td>Noti type & Amazo Dieta 1960 1960 7-044201 A it of 172 peribig spaces 256 7-04427 0 A it of 172 peribig spaces 266 7-04427 0 A it of 172 peribig spaces 266 7-04427 0 A it of 172 peribig spaces 2665 240-244 A A it of 172 2665 7867 240-244 A A it of 172 7865 2675 240-244 A</td></t<>	Noti type & Amazo Dieta 1960 1960 7-044201 A it of 172 peribig spaces 256 7-04427 0 A it of 172 peribig spaces 266 7-04427 0 A it of 172 peribig spaces 266 7-04427 0 A it of 172 peribig spaces 2665 240-244 A A it of 172 2665 7867 240-244 A A it of 172 7865 2675 240-244 A
2012(3년) 10 101 101 101 101 101 101 101 101 101	Old State of the
HPD 13405 740000 1940 744000 1940	HPB 1943 7-March 1943 7-March 1943 7-March 1943 7-March 1942 140-141 141 141 141 141 141 141 141 141 141
04B 5665 3H49491 04B 5795 24-03-94	1940 0442 3002 3100 104-10-51 3267 3180 104-10-51 3267 3180
DRB 5705 24-0:44	1944/comment 2015 2785 204-244
	10-4/1-01 2282 BHC

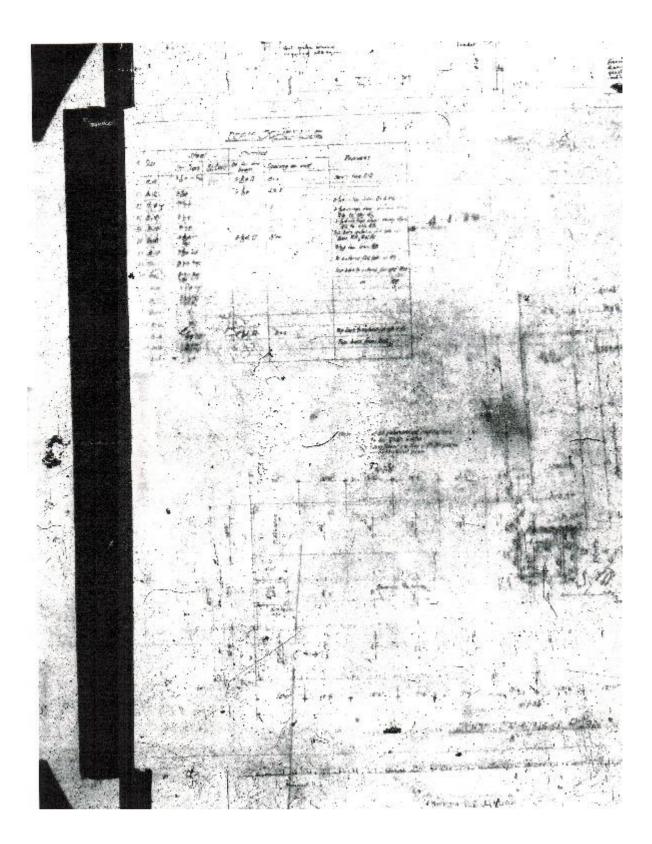
.


879 A


• • • •

. L ster









2727 Indian Creek Dr. Miami Beach

III. Historical Data from the City of Miami Beach

LA CORONA ANNEX RESIDENCE 230-28th Street




Building Card Microfilm

Date Dec.4- 1922 26th Street		Use Residence	Reinf. concrete Roof Tile	Date Jan. 2-1923	Date	Date	Date	ptic Tank Date July 18-1923	Date Jan. 7- 1923	Temporary service	ļ.	Date Feb. 6- 1923	Date		contractor, \$200. Date Sept. 21- 1923	1s: \$900 0ot. 17- 1923	W. Goode, contractor -
M. B. Lup. Co. O. Wddvess 230-	Z Address	Address Stories 1	Foundation Re1nf.	Address	H. Scheibli 88 - Nov. 14- 1923	Address		Make Miami Banatar Southern Septio	.Address	Fans Tempo	Centers of Distribution	Address	L. C. David		Flaher,	2 stories: owner builds:	t 10- M.B. Imp. Co. C.F. Block 9, by M. W. Goo
IS Mailing Address 9 Subdivision M.B.Imp.	F.A. Fisher 7/02	: 10, M.B.I.Co.O.F. Height	110w tileCost \$ 7,800.00	George Entwiste	Rough approved by H. George Entwisie - 4 fixtures -	with most of the second second	Final approved by	Septic tank 1	McDoneld Electric	Range ¹ Motors	-	McDonald Electric	Final approved by	bruary 7, 1923.	# 590 - Addition (tile porch) F.A.	' garage house (frame stucco)	This house was originally on Lot 4- Block 10- M.B. Imp. Go. 0. F. date to the present location of Lot 7, Block 9, by M. W. Goo
Dwner FRMILL DAY	General Contractor F.	Architect Maved from Lot 4, Blk Front Depth	Type of construction hollow tileCost	Plumbing Contractor	P!umbing Fixtures & Gas Stoves	Gas Heaters	Stolpman Wearth 14, 1097	Sewer connection 1	Electrical Contractor Mo	Switch	OUTLETS Light 29 Receptacles	Electrical Contractor	No. fixtures set 29	Date of service Fe	Alterations or repairs	#619- Addition of	# 364: This house w

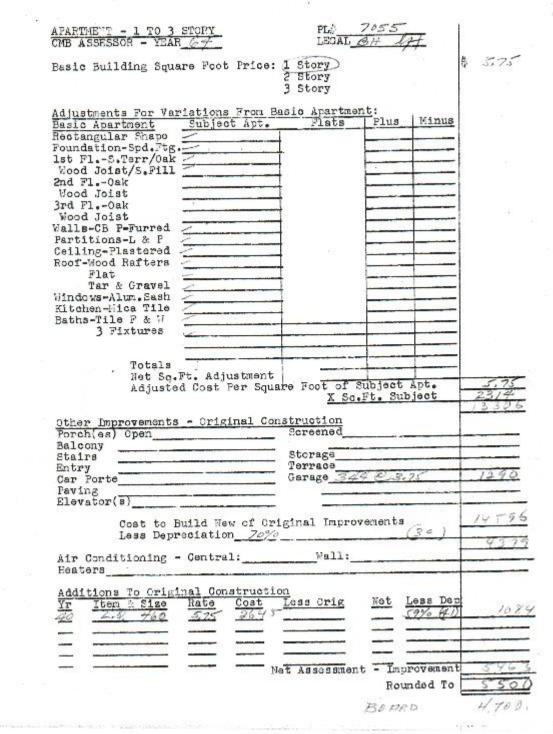
 MO2171-Genome Kanton Remotes the states door from during area - yous - you water are and a second - \$29. and the windows & closets - 2 levatories - 2 bath tubs - \$29. and \$100 to \$200 to \$2	# 13519- 0. Bohweltzer - 2 water closets- 2 lavatories- $J_{\rm U}$	#67321 Development Corp. of Americal Remodel Mitchen and enlarge door from dining area - 3900 5/25/62 #70433 Giffen Industries: Reroof - \$250 10/23/63 #02171-Kerome Kantor-Repair ceiling tiles and fix windows & closets-\$250-12-1-72	Mrs. G. Lautman # 40804 NEW BATHROOM & NEW CLOSET - NO EXTRA BEDROOM & NO OUTSIDE WORK - ALL ON DEF 10/2/201 NUST BE FLASTERED (NO FLAN): OWNER: \$500: Feb 18, 1953 Adler - # 47779 Air Conditioning: Three 3/4-ton Units: Appliance Consumers Service: \$600. 6/14/55	Building Permits: 14036 -, Addition of 2 bedrooms 18" X 31" X 10" - \$ 3,000.00- Wav 11-1940 Martin L. Hampton, architect: owner builds: c/b/s on reinforced conciste # 30311 Alterations for one new apartment unit - no outside work expept two teps- M. S. Construction Go., contr. \$ 600 July 7, 194.	ALTERATIONS & ADDITIONS
--	---	---	---	---	-------------------------


CITY OF MIAMI BEACH	-	PT MASTE	PLANNING DEPT MASTER INDEX OF LAND USE FILES	ILES			Lost Updated: April 30, 2006	906
JOB SITE ADDRESS	APPLCANI/BUSINESS AND/OR PROJECT	ID/OR PROJECT		5	alit	DATE OF		-
STREET MAME	NAME NAME		DESCRIPTION OF PROJECT	Read Press		-	ADDITIONAL COMMENTS	110
- The app	latorio Dero Legend. Ha - The application was aviave elabre the herboto designation of the property.	- II	Bitcle Dere Gegend. Hei ihre opplichen warmenweichen Freihold dasgreichen dies proportier von einen eine mehren eine nach eine proportier die einen Annen eine mehren einen e	Montenance	The with	An-approved: D	Deniedt P-Panding: V-Maid: Wulwithd	
	Mark Freedman, . (Sunset #2) -		Sideent settes tor NV wan tance for lannie	VIET	10400	2. Acr. 78. 4		10
	Lewis & Carol Dan		Appeal from Admin decision	MEZ		13-Dec-01	A with the amplitude on 1,0040	S.
1	Paul B. Storthery		Front & Exdepand seduedae for termis pourt	ZBA		6-Feb-81	6-Feb-81 D	18
-	Normen e. Sand, Trusiee		Accessory duck	284	1631	14-Mup-87	14-Aug-87 D Denied are diseution	-
	Harry Hood Bussell (Surect Island #)	8	Fighthymu settends for Fla. mom	NE I		12-Apr-63	12-Apr-63 V Mic Action Indicated	
	Hu Fellow Agentronits		Minutow replacement & paint	E		26-Jan-90		118
	V. Rosaniald		paint	CFB	1249		N N N N N N N N N N N N N N N N N N N	111
	Jocoph Echada		window ruplicoenset.	DFIB	0178			URAS
	Joseph Estigute		shuttans	Den	83:68			18
	Notabh Eanach		paint	040	11681	4 May 99	X	100
			Delm	CPRB	17580	18-Fab-04		
	MLR. 1st Usplact Church		(asi't	BRD	13070		4	1
	Find Deptist Church of Mamil Beach		Table	DAG	17576			
	Bella & Israel Grosz		To cred bod, apa & deck in troat of property	ZBA	-			
	Izak Pink		Sideward setteers for existion	284	_	A. Inv. 40		1001
	Imu & Mich Stransist		Slophant settences for addition	284	1	11.Dav.79		2 2
	M ton Brienwich		To access lence holdt! br F for hernis	VUZ	1.			20
	Dave Emitree		Frempered selback for arches	ZBA	1881		-	20
	Jeck Bumstein		Sideverd selback for additional herbons	ABA	Ŀ.			5


Raun I



Acres A	and the second			a state of the
m m				,
100				
1.1				
100				
The second secon	1		÷	
1/2 1/2 1/2 1/2 1/2 1/2 1/2 1/2 1/2 1/2	10000000000000000000000000000000000000	#/culdo # 78.26 # 9.896 # 9.896	8 1	
2010 - 22,500 2010 - 22,500 2010 - 25,50 2010 - 25,50 200	×1,	S 1 1 3	10	
144.00 144.00 150 150 150 150 150 150 150 1	189 ver an norn antick teter 6 un anv and	1 89	с. с. у. - с. у. н. с. с. с - т. у	
and a set	1997 - 1997 1997 - 1997 1997 - 1997		4.7	1 m
(1) 21 0 x 2 x 10 (2) 21 x 2 x 20 (3) 21 x 23 0 (4) 21 x 25 (5) 2 x 2 x 20 (1) 2 x 2 x 20 (2) 2 x 20 (2				
A set of the set of th	987 7 5 5 7	i a		
	24 2 1 1 1 1 1 1 1 1 1 1 1 1 1 1 1 1 1 1		6 4 	12
3 1 2 4		214 214 215 214 214 214 214 214 214 214 214 214 214	1997 1997 1997	2000 2000 4







2727 Indian Creek Dr. Miami Beach


III. Historical Data from the City of Miami Beach

PANCOAST RESIDENCE 2701 Indian Creek Drive



Building Card

	Owner E. E. Thetchar	Mailing Address 310-546 36. Permit No. 4841	Permit No. 4841	
	Lot 1.2 Block 9	Subdivision y. T. Tap. C.	No. 2701 Street Indian Grank Date	sek Date 3-15-32
	General Contractor Day Labor	Yarri	Address Address	
	Architect Russell Penceast		Address	
	ront 25 Depth 52	Height 20"	Stories	Use 3 unlex
	pe of construction concrete	Cost A 10,000	Foundation Wood Fileing	Roof Tyle
	ng Contractor MeGhan	- #6161	Address	Date 3-21-32
	fixtures 16- 4 Gae-	Rough approved by		Date
	Plumbing Contractor		Address	Date
	No. fixtures set	Final approved by		Date
	Sewer connection 1- McGhan	Septic tank	Make	Date
	Electrical Contractor Brill Electric Co.	otrio Co. permit- 2985	Address	Date 4-4-32
	No. outlets 57 Heaters	Stoves Motors 2	Fans Temporary service	ice
	Rough approved by		Date	
	Rectrical Contractor Larkin	in # 3058	Address	Date(5- / 3 - 3
	No. fixtures set 2.1.	Final approved by		Date
	Date of service			
	Alterations or repairs # 15111 - Painting day labor- \$ 100.	15111 - Painting day labor-	gbor- \$ 100. ***********************************	Date Nov. Zộth-1
NTLLING	BUILDING FERVIT #58868 W.E. Morris Roofing Cot Nerco #86711 - Yale Ogren - replace 9 windows	Morris Roofing Cot Rercof with white mement shingle tile- \$880.00 - April 27, 1959 - replace 9 windows \$510.00 5/18/71	ehingle tile- \$880.00 - April 5/18/71	27, 1959
			28 0	



2727 Indian Creek Dr. Miami Beach

III. Historical Data from the City of Miami Beach


SUN DECK APARTMENT HOTEL 233-27TH STREET




Building Card Microfilm

27th Bt. Dule aug. 22-1935 27th Bt. Dule aug. 22-1935 UseAbartment Louse h. units condrete Roof	Date Aus. F0-1915 Date Date	Date Spt. 307 199. lee Date Kov. 12-1935 Date	\$ \$,500.00 Date Sep. 21-1936
Permit No. 7246 - Macon Addrew Addrew Stories Stories Pre-addrion retrut.	Methods Date Aue. 20-1915 References Date References Date Nale	Address Fans Temporary serv Dute Address	1 1 1 1 1 1 1 1 1 1 1 1 1 1 1 1 1 1 1
ś Ż	et uz 4 5773 a Rongh upproved by Find approved by Septic tank	Hardy Electric Co. #5611 Suves Motors Hardy #5824 Final approved by	Alterations or repairs # 87/5: Addition of 3 rouns and 1 apertment - Eobler Construction Co. contractor: Henry Hohguser, architec #77509 N.B.Ence, D. Growters & M. No Vereincias 1 rob2r- a77509 N.B.Ence, D. Growters & M. No Vereincias 1 rob2r- a77509 N.B.Ence, D. Growters & M. No Vereincias 1 rob2r- a77509 N.B.Ence, D. Growters & M. No Vereincias 1 rob2r- a77509 N.B.Ence, D. Growters & M. No Vereincias 1 rob2r- a77509 N.B.Ence, D. Growters & M. No Vereincias 1 rob2r- a77509 N.B.Ence, D. Growters & M. No Vereincias 1 rob2r- a77509 N.B.Ence, D. Growters & M. No Vereincias 1 rob2r- a77509 N.B.Ence, D. Growters & M. No Vereincias 1 rob2r- a77509 N.B.Ence, D. Growters & M. No Vereincias 1 rob2r- gildec, Pertit # 7927 1 Neon Vraneformer- Ellec, Pertit # 7927 1 Neon Vraneformer- a11ding Fermit # 12951- Addition - ablanking 2 apartmenta - No. B.
Architer PRASER PROFES DIG. Mailing Address Lot 5 Block 9 Subdivision y. E. J Cleneral Contractive Communication Communy Cleneral Contractive Dobestser Architert Hanry Robestser Front 40 Dendrgs-4 Height glad Type of construction complex. ⁽²⁰⁵¹ \$17,000,000	Plumbing Contractor Markowit No. fixtures 36 das h Plumbing Contractor No. fixtures set Sewer connection 1	Electrical Contractor Eardy No. nultica LOOLIcaters Receptes 100 Rough approved by Electrical Contractor Hardy No. fixtures set 20 Date of service	Alterations or repairs # 877 Eobker Some traction Co 27769 - N.B.Elec. D. 27769 - M.B.Elec. D. 27769 - M.B.Elec. D. Elec. Peralt # 7927 1 5 Elec. Peralt # 12951-


<pre>6 Co: 1 center of distrib 1 service equip 1 moter atton-10-31-)8</pre>	C. S. C. Margaret	copies Gas System I was hayer 2/1/68 briggn Plumbing 1 Water Clowel, 1 Lavatory, 1 Shower, 1/ c tange-11-15-74		#83012 -Owner - Exterior paining \$100.00 9/22/69 //PhSc-owner-Point outside of pullding-\$300-1-30-80 Fidure 7.2.42 Trans Looking - To omity or material on sidewalk 4,200 sq.fit.retrof 41 st 36,450. Fidure 7.2.403 Edward - Earneer int - repair fire damage 4-D new arright (1) foist valued to be reshared 30,000	\$ 787±	<pre>sofile do. ustries Int: 1, 1800 culture Int: 1000 culture Lat. culture Lat. culture 1: 0.000 - 10/0000 - 10/068. mare 1: 0.000 - 10/068. m Deck 1 leaved 1/000 a layer 8/1/08 a layer 1/09 a lay</pre>
---	-------------------	--	--	--	---------	--




12 14




1935 FOUNDATIONS PLAN & SECTION




1935 GROUND FLOOR PLAN




1935 SECOND FLOOR PLAN




1935 ELEVATIONS



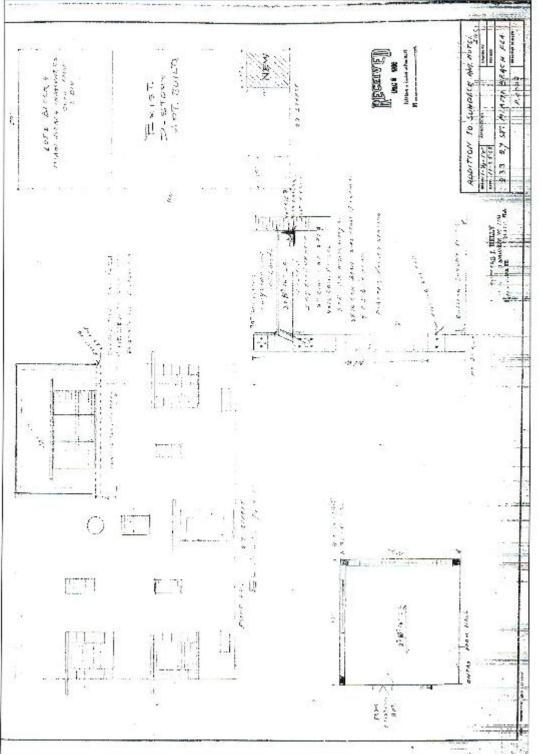
1936 1ST ADDITION GROUND FLOOR AND ELEVATIONS













INDIAN CREEK HOTEL

2727 Indian Creek Dr. Miami Beach

IV. Existing Site Data

INDIAN CREEK HOTEL 2727 Indian Creek Drive



Photo Survey



Front Elevation of Indian Creek Hotel. North West corner



West Elevation.



North East Elevation.



Partial East Elevation.



Partial South Elevation.



Partial East Elevation.









Details on the façade.



Southwest view of elevator machine room & stair door



Northeast elevation of elevator machine room & stair door.



View from the roof of the northwest parapet.



View from the roof to the west.



Southeast view of courtyard.



Aerial southeast view of swimming pool, deck and Pancoast Residence



Interior S.E. view of the Lobby.



Interior West view of the Lobby.



Interior north view of reception desk in the Lobby.



Interior northwest view of the Lobby.



Original Lobby chandelier.



Interior view of Elevator Lobby door.



Pecky Cypress wood ceiling & decorative column details in the lobby.



Interior view of west corridor from lobby.



Interior view of east corridor from lobby.



Interior view of South Stair at ground level.



Interior view of typical hallway door.



Interior view of restaurant.



Aerial View from Indian Creek Hotel towards the southwest.



Aerial View from Indian Creek Hotel towards the west.



Aerial View from Indian Creek Hotel towards the southwest.



Northeast view from 28th Street at Indian Creek Drive



Aerial view towards 27th Street south from Indian Creek Hotel.

INDIAN CREEK HOTEL

2727 Indian Creek Dr. Miami Beach

IV. Existing Site Data

LA CORONA ANNEX RESIDENCE 230-28th Street



Photo Survey



West Elevation of La Corona Annex Residence.



North Elevation.



East Elevation.



South Elevation.



West entry elevation (non-original).



Tiles at the west façade & blocked in original porch.



Aerial northeast view of La Corona Annex residence.



Aerial southeast view of La Corona Annex residence.



Aerial south view of La Corona Annex residence



Interior view of original door from the front porch.



Interior view of original stucco from the front porch.




Interior view of original entrance at the front porch, and original door.




Interior view of original entrance header above the front porch.



Interior view of original window frame at east facade.



Interior west view of the fireplace.



Interior view of original door frame towards the north.



Interior view of original door frame from rear suite.



Interior view of non-original window & door looking west



Interior view of original wall and nonoriginal kitchen looking west.



Interior view of original wall and nonoriginal toilet addition looking west.



View of non-original door, and wood deck looking south.



Interior southeast view of rear porch and non-original glass.



Interior southwest view of rear porch and non-original glass.



Apartment Building adjacent to the east of La Corona Annex residence.

INDIAN CREEK HOTEL

2727 Indian Creek Dr. Miami Beach

IV. Existing Site Data

PANCOAST RESIDENCE

2701 Indian Creek Drive



Photo Survey



West Elevation of Pancoast Residence.




South Elevation.




Northeast Elevation.



East Elevation-Partial.



Interior Elevation



Interior Elevation



Interior Elevation



Interior Elevation



Interior Elevation


Interior Elevation





Interior Elevation

Interior Elevation



Interior Elevation



Interior Elevation



Interior Elevation



Interior Elevation

INDIAN CREEK HOTEL

2727 Indian Creek Dr. Miami Beach

IV. Existing Site Data


SUN DECK APARTMENT HOTEL 233-27TH STREET




Photo Survey



1. South Elevation.



2. Southeast Elevation.




3. Southwest Elevation.








5. Northwest Elevation.



6. Northeast Elevation.



6. Northeast Elevation.



7. South entrance lobby.



9. North Corridor.



8. South Staircase.



10. South Corridor.



North view of kitchen east of Pancoast Residence.



View of the next adjacent building at 27th Street.



S.E view of 27th Street & south view Indian Creek Drive.

INDIAN CREEK HOTEL

2727 Indian Creek Dr. Miami Beach

V. References / Bibliography









2727 Indian Creek Dr. Miami Beach

References

The following reference locations were visited and proved instrumental in obtaining and compiling this information:

- City of Miami Beach, Building Department.

- City of Miami Beach, Public Works Department.

- City of Miami Beach, Planning Department, Design, Preservation and Neighborhood Planning Division.

- Metro-Dade Public Library, Miami Beach Branch.

- Miami Dade Public Library, Florida Room.

- Florida Historical Museum Research Center.

Bibliography

- Collins Waterfront Historic District Designation Report.

- Metro-Dade County Office of Community & Economic Development, 1982.

- State of Florida. Cultural and Historical Programs.

Web Sites

-http://dnc.dos.state.fl.us

-www.bassmuseum.org

-www.gusto.com

-www.stpete.org

-www.miamibeachfl.gov

-www.historicpreservationmiami.com

-www.plantation.org