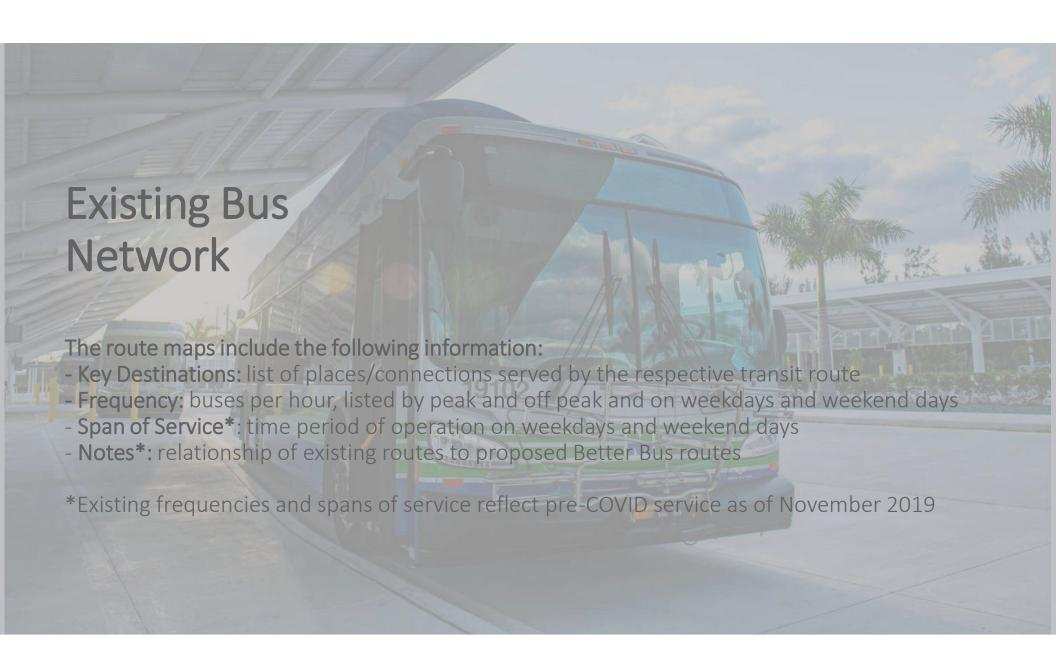
ATTACHMENT D



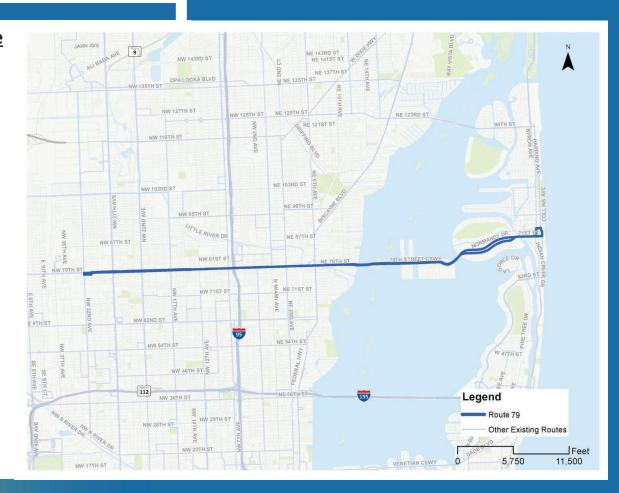
Route 79 – 79 St Max: Mia Beach-Northside

Key Destinations: Northside Metrorail station, to 73 St & Collins Ave on Miami Beach.

	Weekdays	Weekends
Peak Frequency	24	No Service
Off Peak Frequency	No Service	No Service
Span of Service	5:45 AM to 8:54 AM 3:30 PM to 6:56 PM	No Service

Note:

No change.



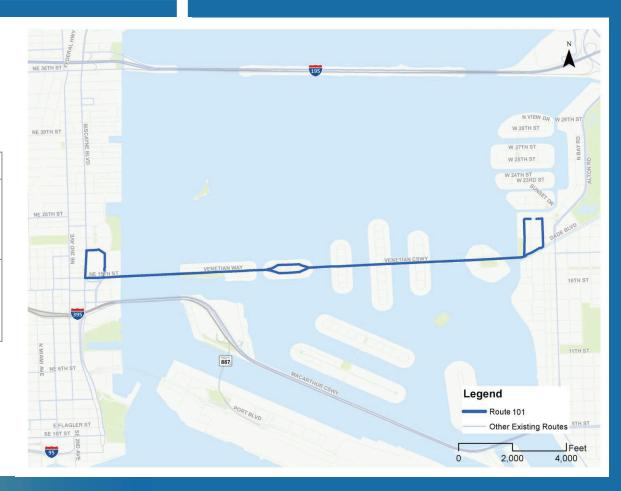
Route 101 – A-via Venetian Causeway

Key Destinations: Miami Beach, Adrienne Arsht Center Metromover station / Omni Metrobus terminal.

	Weekdays	Weekends
Peak Frequency	30	30
Off Peak Frequency	No service	30
	7:00 AM to	7:00 AM to
Span of	9:47 PM;	9:47 PM;
Service	2:00 PM to	2:00 PM to
	7:07 PM	7:07 PM

Note:

Renamed to Better Bus Route 15.



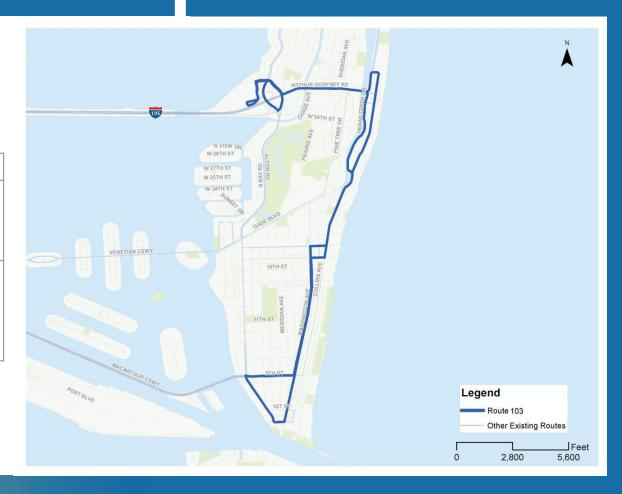
Route 103 – C-Mt Sinai Hospital-South Pointe

Key Destinations: Mt. Sinai Medical Center, South Beach.

	Weekdays	Weekends
Peak Frequency	30	30 Sat.
Off Peak Frequency	30	45 Sun.
Span of Service	6:11 AM to 10:40 PM	5:55 AM to 10:43 PM Sat. 5:51 AM to 10:06 PM Sun.

Note:

Discontinued.



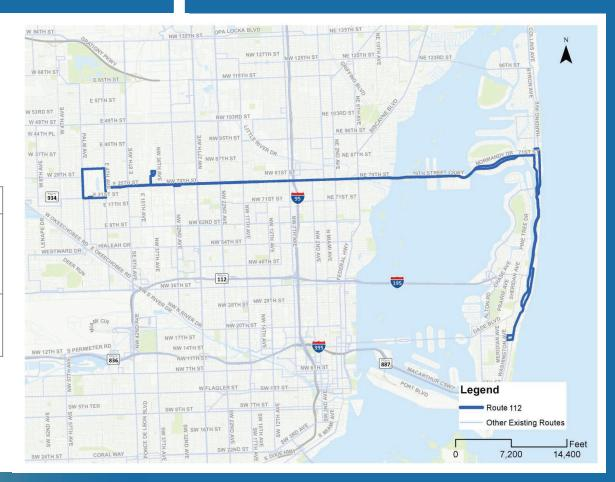
Route 112 – L-Hialeah-Miami Beach/Linc Rd via 79 St

Key Destinations: Hialeah Metrorail station, South Beach, Amtrak Miami station, Tri-Rail Metrorail station, Northside Metrorail station.

	Weekdays	Weekends
Peak Frequency	12/24	15/30 Sat.
Off Peak Frequency	15/30	20/40/120 Sun.
Span of Service	24 hours	24 hours

Note:

Discontinued. Areas served by existing Route 112/L will be served by Better Bus Route 79.



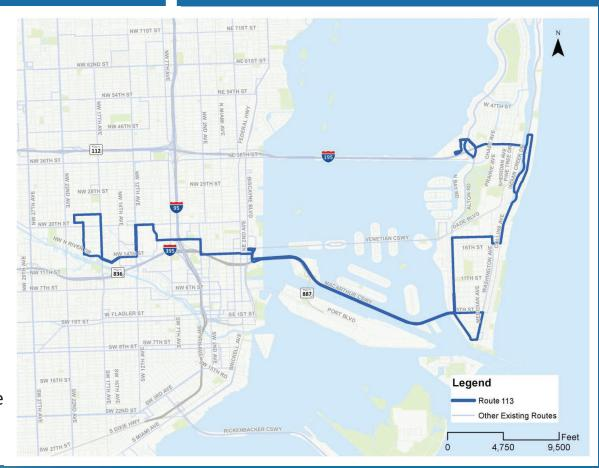
Route 113 – M-Civic Center-Miami Beach

Key Destinations: NW 21 Ave & 22 St, Mt. Sinai Medical Center, Civic Center Metrorail station, Arsht Center Metromover station / Omni Metrobus Terminal.

	Weekdays	Weekends
Peak Frequency	45	60
Off Peak Frequency	60	00
Span of Service	5:42 AM to 10:42 PM	5:53 AM to 11:15 PM Sat. 5:54 AM to 7:10 PM Sun.

Note:

Discontinued. Areas served by existing Route 113/M will be served by Better Bus Routes 14 and 20.



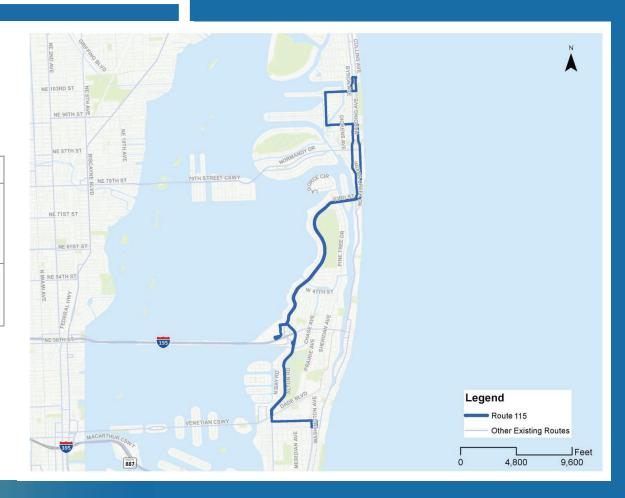
Route 115 – Mid-North-Beach Connection

Key Destinations: Lincoln Rd to 88 St.

	Weekdays	Weekends
Peak Frequency	50	50
Off Peak Frequency	50	30
Span of Service	7:20 AM to 7:37 PM	7:20 AM to 7:33 PM

Note:

Discontinued.

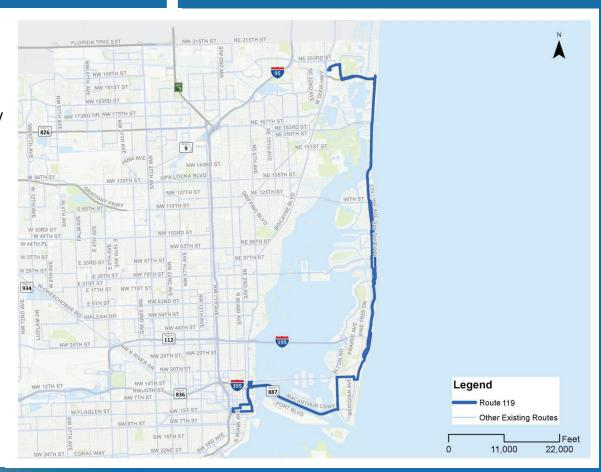


Route 119 – S-Aventura-Downtown via Collins Ave

Key Destinations: Bus Terminal at Aventura Mall, Downtown Miami, Miami Beach, Adrienne Arsht Center Metromover station / Omni Metrobus terminal, Government Center Metrorail / Metromover station.

	Weekdays	Weekends
Peak Frequency	12/15	15/20 Sat.
Off Peak Frequency	15	15 Sun.
Span of Service	24 hours	24 hours

Note: Merged into Better Bus Route 1.



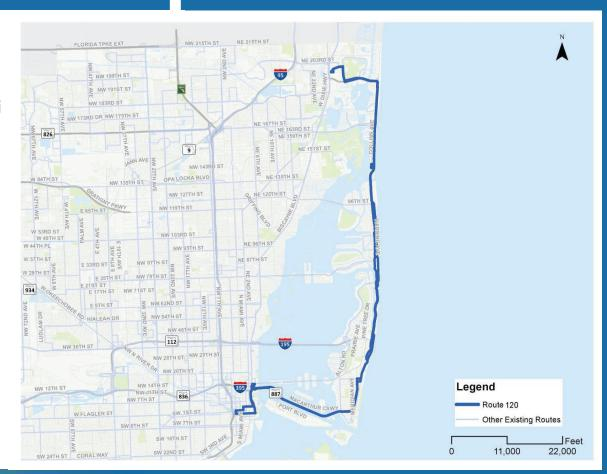
Route 120 – Beach Max: Downtown-Aventura Mall

Key Destinations: Bus Terminal at Aventura Mall, Downtown Miami, Miami Beach, Omni Metrobus Terminal / Adrienne Arsht Center Metromover station, Government Center Metrorail and Metromover station.

	Weekdays	Weekends
Peak Frequency	12/24	15/30 Sat.
Off Peak Frequency	12/24	30 Sun.
Span of Service	5:00 AM to 11:45 PM	5:49 AM to 11:35 PM Sat. 6:00 AM to 10:30 PM Sun.

Note:

Merged into Better Bus Route 1.



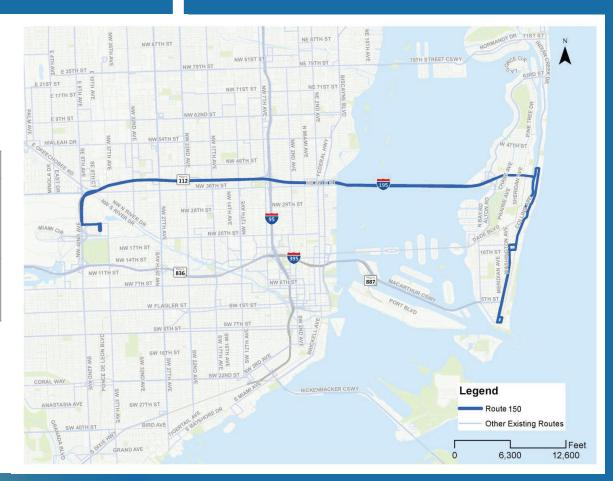
Route 150 – Miami Beach Airport Flyer

Key Destinations: Miami International Airport Metrorail Station, Mid Beach, South Beach.

	Weekdays	Weekends
Peak Frequency	20	20
Off Peak Frequency	20	20
Span of Service	5:10 AM to 12:17 AM	5:10 AM to 12:16 AM

Note:

Discontinued. Areas served by existing Route 150 will be served by Better Bus Route 20, which will connect MIA to Miami Beach.





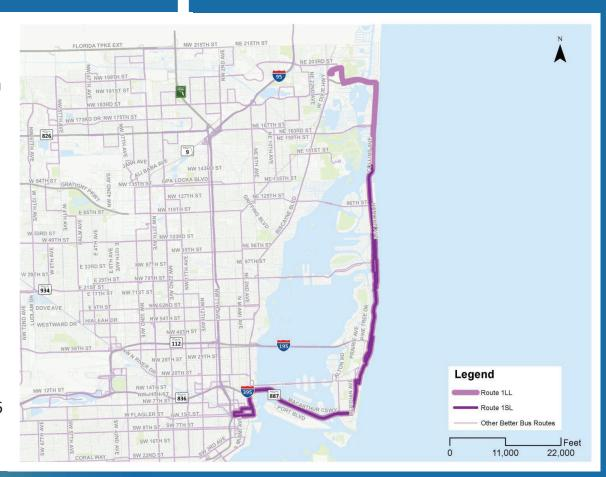
Better Bus Route 1 – Downtown to Aventura Mall

Key Destinations: Bus Terminal at Aventura Mall, Downtown Miami, Miami Beach, Government Center Metrorail and Metromover station.

	Weekdays	Weekends
Peak Frequency	7.5/15	7.5/15 Sat
Off Peak Frequency	7.5/15	10/30 Sun
Span of Service	24 hours	24 hours

Note:

Will serve same alignment as existing route 120 except for Omni terminal and stops north of 186 St in Sunny Isles Beach. All day frequency 7.5 min. to Haulover and 15 min. to Aventura.



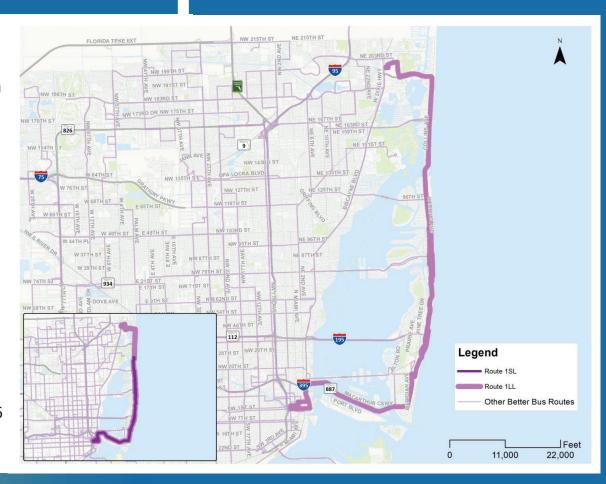
Better Bus Route 1 – Downtown to Aventura Mall (LL)

Key Destinations: Bus Terminal at Aventura Mall, Downtown Miami, Miami Beach, Government Center Metrorail and Metromover station.

	Weekdays	Weekends
Peak Frequency	15	15 Sat
Off Peak Frequency	15	30 Sun
Span of Service	24 hours	24 hours

Note:

Will serve same alignment as existing route 120 except for Omni terminal and stops north of 186 St in Sunny Isles Beach.



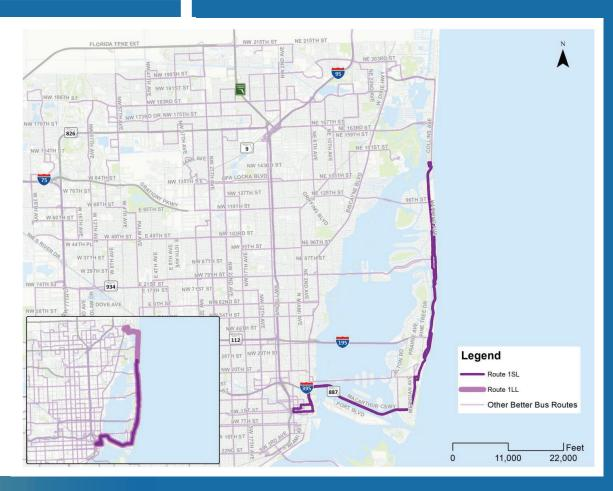
Better Bus Route 1 – Downtown to Aventura Mall (SL)

Key Destinations: Haulover, Downtown Miami, Miami Beach, Government Center Metrorail and Metromover station.

	Weekdays	Weekends
Peak Frequency	15	15 Sat 15 Sun
Off Peak Frequency	15	
Span of Service	4:00 AM to 12:00 AM	5:00 AM to 12:00 AM

Note:

Will serve same alignment as existing route 120 except for Omni terminal.



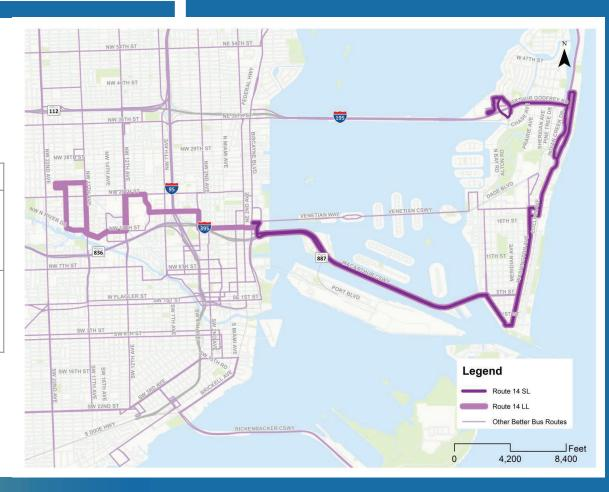
Better Bus Route 14 - Mt. Sinai-Civic Center

Key Destinations: Miami Beach, South of Fifth, Mt.Sinai Hospital, Adrienne Arsht Center Metromover station / Omni Metrobus terminal.

	Weekdays	Weekends
Peak Frequency	30/60	30/60 Sat 30/60 Sun
Off Peak Frequency	30/60	
Span of Service	6:00 AM to 22:00 PM	6:00 AM to 22:00 PM Sat 6:00 AM to 22:00 PM Sun

Note:

New route.



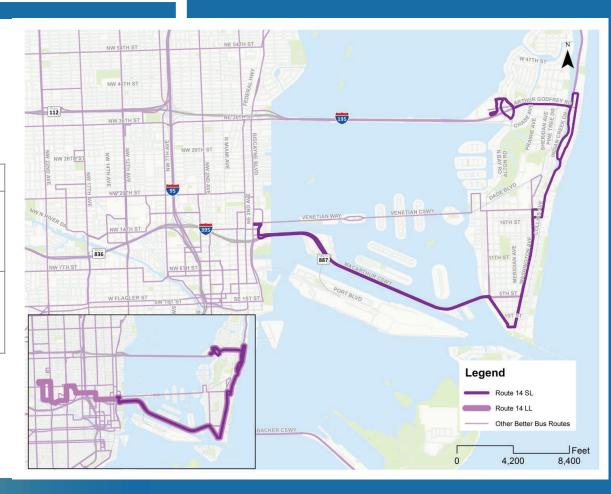
Better Bus Route 14 – Mt. Sinai-Civic Center (SL)

Key Destinations: Miami Beach, South of Fifth, Mt.Sinai Hospital, Adrienne Arsht Center Metromover station / Omni Metrobus terminal.

	Weekdays	Weekends
Peak Frequency	60	60 Sat 60 Sun
Off Peak Frequency	60	
Span of Service	6:00 AM to 22:00 PM	6:00 AM to 22:00 PM Sat 6:00 AM to 22:00 PM Sun

Note:

New route.



Better Bus Route 14 – Mt. Sinai-Civic Center (LL)

Key Destinations: Miami Beach, South of Fifth, Mt.Sinai Hospital, Adrienne Arsht Center Metromover station / Omni Metrobus terminal.

	Weekdays	Weekends
Peak Frequency	60	60 Sat
Off Peak Frequency	60	60 Sun
Span of Service	6:00 AM to 22:00 PM	6:00 AM to 22:00 PM Sat 6:00 AM to 22:00 PM Sun

Note:

New route.



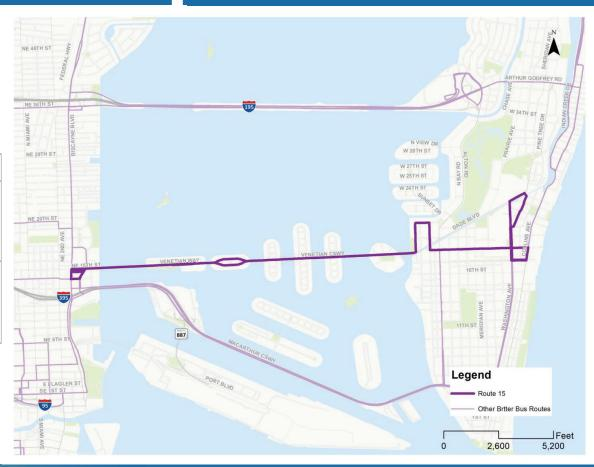
Better Bus Route 15 via Venetian Causeway

Key Destinations: Miami Beach, Adrienne Arsht Center Metromover station / Omni Metrobus terminal

	Weekdays	Weekends
Peak Frequency	30	30 Sat 30 Sun
Off Peak Frequency	30	
Span of Service	5:00 AM to 12:00 AM	5:00 AM to 12:00 AM Sat 5:00 AM to 10:00 PM Sun

Note:

Renamed from existing Route 101. Extended to Washington Ave/Dade Blvd. 30 min all day service.



Better Bus Route 20 - Airport-Miami **Beach**

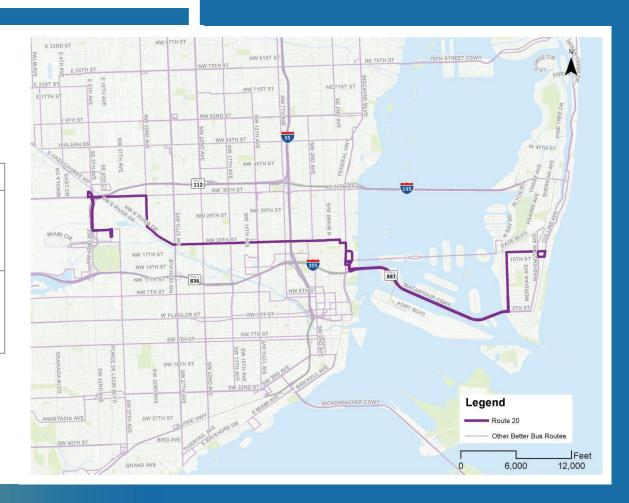
Key Destinations: Miami Beach, Adrienne Arsht Center Metromover station / Omni Metrobus terminal, Miami International

Airport.

	Weekdays	Weekends
Peak Frequency	15	15 Sat
Off Peak Frequency	15	20 Sun
Span of Service	4:00 AM to 12:00 AM	5:00 AM to 12:00 AM

Note:

New route from MIA to Miami Beach. Route mimics routes 119/S and 32 with an extension to MIA. 15 min frequency all day.



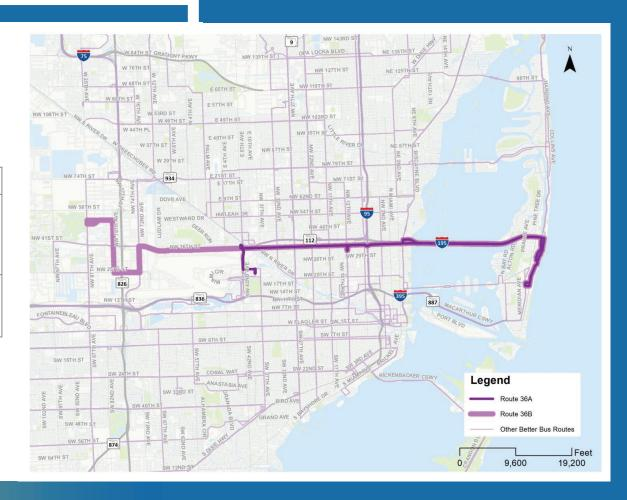
<u>Better Bus Route 36 – Miami Beach-Airport/Doral</u>

Key Destinations: Miami International Airport, Downtown Doral, Allapattah Metrorail station, Miami Beach.

	Weekdays	Weekends
Peak Frequency	15/30	30 Sat
Off Peak Frequency	15/30	20/40 Sun
Span of Service	4:00 AM to 12:00 AM	5:00 AM to 12:00 AM

Note:

Existing service is consolidated with route 110/J into one continuous route every 15 minutes to the beach from NW 42 Ave. Truncated in Doral. Deviated to serve new Jackson West Campus.



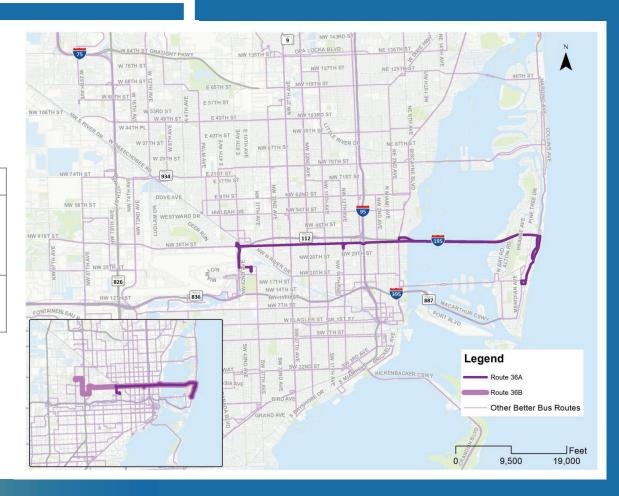
<u>Better Bus Route 36A – Miami Beach-Airport/Doral</u>

Key Destinations: Miami International Airport, Downtown Doral, Allapattah Metrorail station, Miami Beach.

	Weekdays	Weekends
Peak Frequency	30	30 Sat
Off Peak Frequency	30	40 Sun
Span of Service	4:00 AM to 12:00 AM	5:00 AM to 12:00 AM

Note:

Existing service is consolidated with route 110/J into one continuous route every 15 minutes to the beach from NW 42 Ave. Truncated in Doral. Deviated to serve new Jackson West Campus.



<u>Better Bus Route 36B – Miami Beach-Airport/Doral</u>

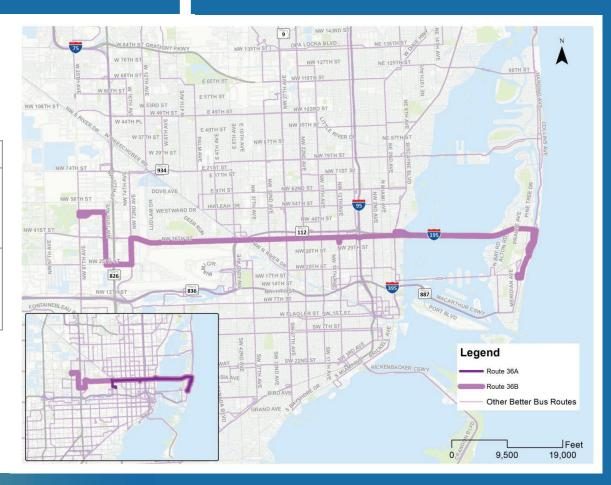
Key Destinations: Downtown

Doral, Allapattah Metrorail station, Miami Beach.

	Weekdays	Weekends
Peak Frequency	30	30 Sat
Off Peak Frequency	30	40 Sun
Span of Service	4:00 AM to 12:00 AM	5:00 AM to 12:00 AM Sat 6:00 AM to 8:00 PM Sun

Note:

Existing service is consolidated with route 110/J into one continuous route every 15 minutes to the beach from NW 42 Ave. Truncated in Doral. Deviated to serve new Jackson West Campus.

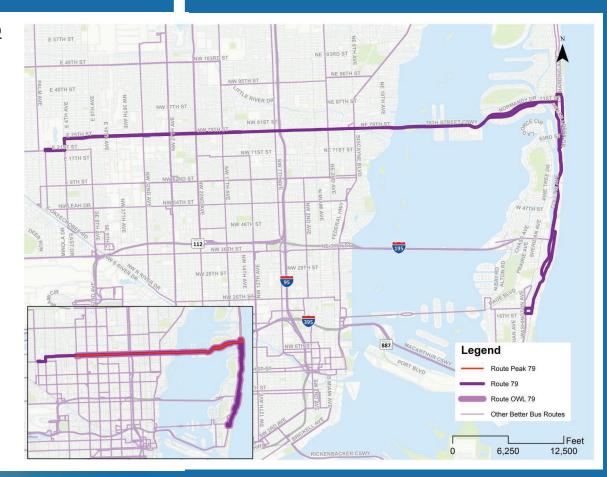


Better Bus Route 79 – Hialeah Metrorail to South Beach via NE 79th St

Key Destinations: Northside Metrorail Station, Hialeah Metrorail, Tri-Rail Station, South Beach

	Weekdays	Weekends
Peak Frequency	15	15 Sat
Off Peak Frequency	15	20 Sun
Span of Service	4:00 AM to 12:00 AM	5:00 AM to 12:00 AM

Note: Same as existing but does not enter Amtrak and does not directly serve E 32nd St and Palm Ave in Hialeah

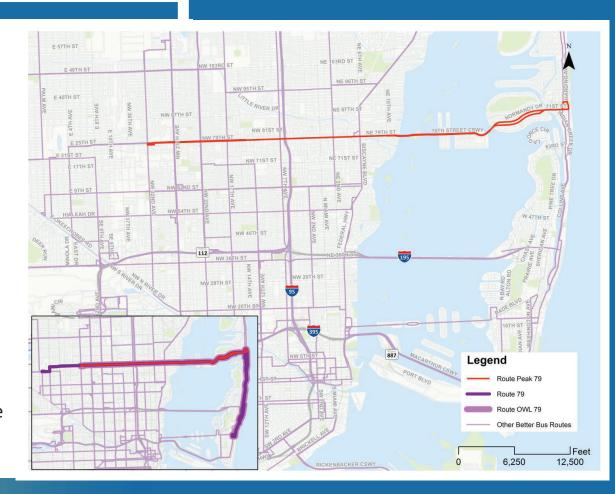


<u>Better Bus Peak 79 MAX – Mia Beach -</u> Northside Metrorail

Key Destinations: Key Destinations: Northside Metrorail station, to 73 St & Collins Ave on Miami Beach.

	Weekdays	Weekends
Peak Frequency	24	
Off Peak Frequency	No Service	No Service
Span of Service	6:00 AM – 9:00AM 3:30 PM – 7:00PM	No Service

Note: Limited stops. Same as existing route

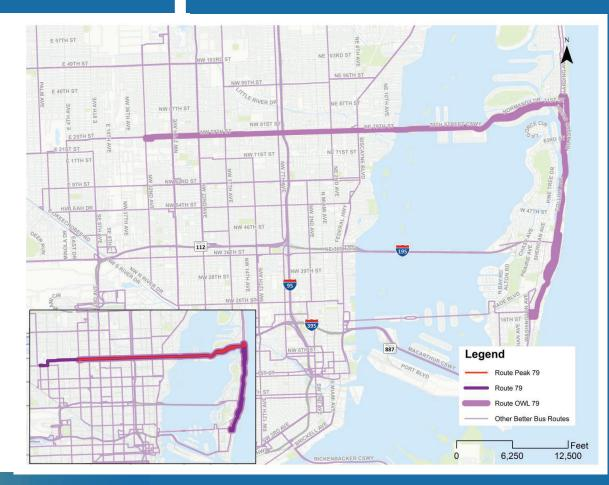


<u>Better Bus Route 79 OWL - Northside-</u> Miami Beach

Key Destinations: Northside Metrorail station, 73 St & Collins Ave on Miami Beach, South Beach.

	Weekdays	Weekends
Peak Frequency	60	60
Off Peak Frequency	60	00
Span of Service	12:00 AM to 4:00 AM	12:00 AM to 5:00 AM

Note: Same as existing. Service to Lincoln Rd overnight.



<u>Better Bus Route 125 – MDC North-Surfside</u>

Key Destinations: Miami Dade College North Campus, Bay Harbor Islands, Bal Harbour, Surfside.

	Weekdays	Weekends
Peak Frequency	15	15 Sat
Off Peak Frequency	15	20 Sun
Span of Service	4:00 AM to 12:00 AM	5:00 AM to 12:00 AM

Note:

Will serve areas currently served by existing route 19 and 107/G. More frequent service along 119 St and service removed from 125 St.

