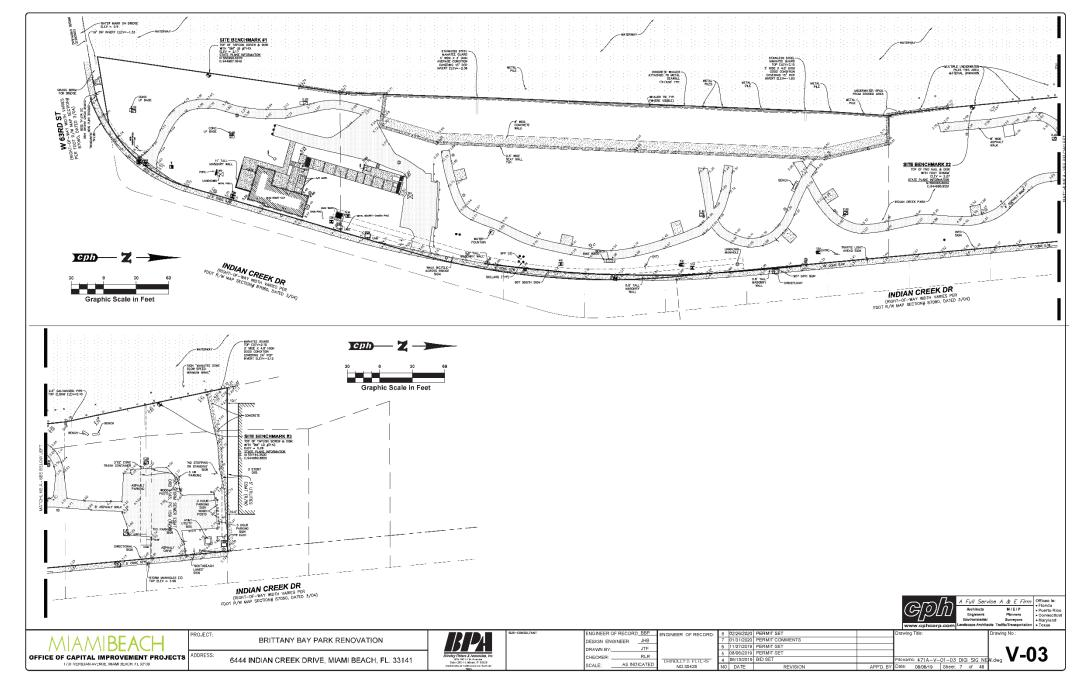


YOUR VOICE, IN ACTION!

MIAMIBEACH



Brittany Bay Park Renovation, Overlook and Living Shoreline





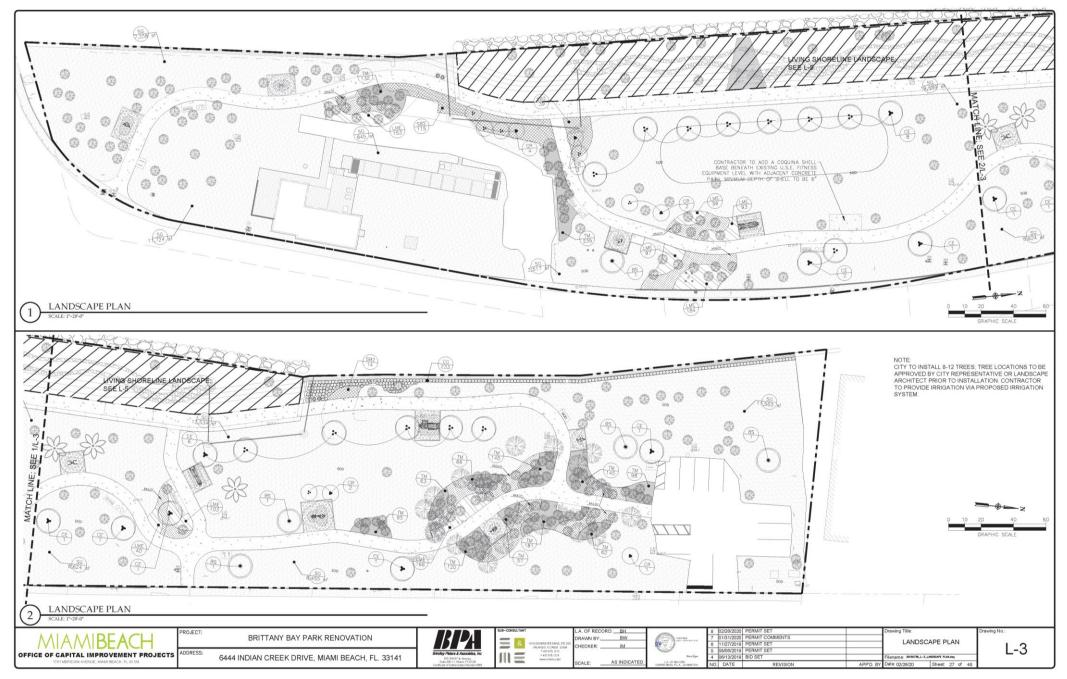












PI	lant s	CHEE	ULE				
SH	RUB AREAS	CODE	QTY	BOTANICAL NAME	COMMON NAME	CONT.	SPACING
		AD	62	ACROSTICHUM DANAEIFOLIUM	LEATHER FERN	3 GAL.	36° o.c.
		BM	751	BATIS WARITIMA	TURTLEWEED	1 GAL.	18° a.c.
		BF	1,384	BORRICHIA FRUTESCENS	SEA OXEYE DAISY	1 GAL.	18° o.c.
		IP	428	IPOMOEA PES-CAPRAE BRASILENSIS	BEACH MORNING GLORY	1 GAL.	18" o.c.
		JR	229	JUNCUS ROEMERIANUS	BLACK NEEDLEGRASS RUSH	1 GAL.	18° o.c.
		LR	36	LAGUNCULARIA RACEMOSA	WHITE MANGROVE	3 GAL.	36° o.c.
		MC	562	MUHLENBERGIA CAPILLARIS	PINK MUHLY	3 GAL.	24" o.c.
		RR	546	RHIZOPHORA MANGLE	RED MANGROVE	UNER; SINGLE LEADER, STAKED	18° o.c.
		SR	25	SERENOA REPENS	SAW PALMETTO	7 GAL.	36° o.c.
		TD	10	TRIPSACUM FLORIDANUM	DWARF FAKAHATCHEE	3 GAL.	30° o.c.
		ZP	284	ZAMIA PUMILA	COONTIE	3 GAL.	24° o.c.
			_		RR 19		
Tank a starting))					Image: Constraint of the state of the st
1000	00		A	10- 1 - of Test more	1		
		K		- (9			
	12	Ś	$\frac{1}{\sqrt{2}}$	(SB2)	-		

NOTE:

1. PRIOR TO PLANTING, THE CONTRACTOR SHALL STAKE AND MARK TREE LOCATIONS AND PLANTING BEDS FOR REVIEW BY THE CITY ARBORIST AND PROJECT LANDSCAPE ARCHITECT.

2. PRIOR TO EXCAVATION AND CONSTRUCTION OF STONE STABILIZATION OOLITIC LIMESTONE WALLS. THE CONTRACTOR IS TO STAKE THE WALL ALIGNMENT W/ PROPOSED GRADES FOR REVIEW / ADJUSTMENT AS NECESSARY BY THE CITY REPRESENTATIVE.

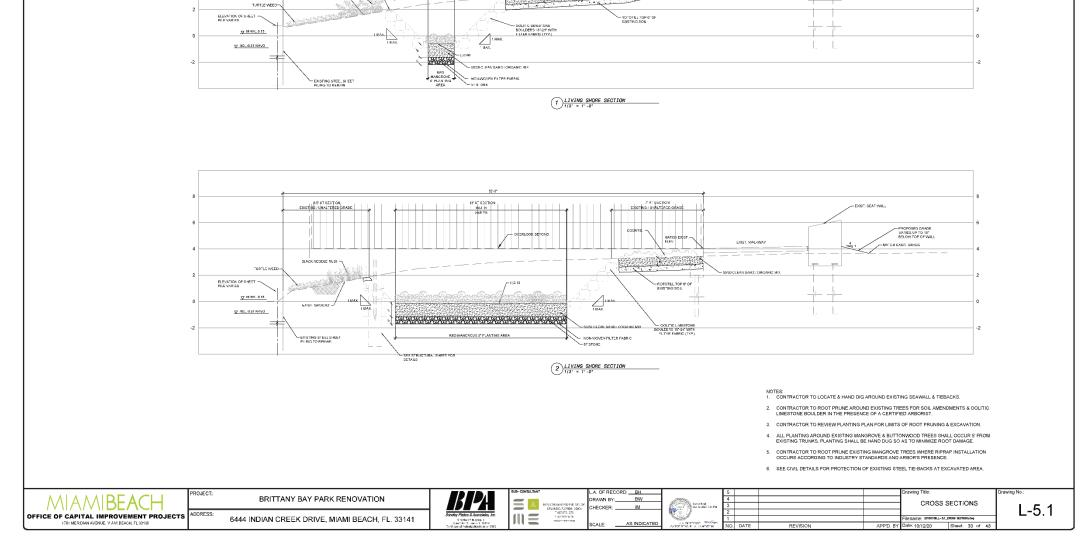
3. CONTRACTOR TO MULCH ALL AREAS IN LIVING SHORELINE ABOVE HIGH TIDE LEVEL.

4. CONTRACTOR TO ROOT PRUNE EXISTING MANGROVE TREES WHERE RIPRAP INSTALLATION OCCURS ACCORDING TO INDUSTRY STANDARDS AND ARBOR'S PRESENCE.

					Dece Sign.	GRAPHIC SCALE				
PROJEČ	T:		SUB-CONSULTANT	L.A. OF RECORD: BH		8 02/26/2020 PERMIT SET		Drewing Title:		Drawing No.:
	BRITTANY BAY PARK RENOVATION	RD	-	DRAWN BY:BW		7 01/31/2020 PERMIT COMMENTS		LIVING SHORELI	INE LANDSCAPE	1
			CELLARY BOOK AND A STREET	CHECKER M		6 11/27/2019 PERMIT SET		PLAN, SCHEDUL	E AND DETAILS	
OFFICE OF CAPITAL IMPROVEMENT PROJECTS ADDRES	\$		*4075751279			5 08/06/2019 PERMIT SET				L-0
1701 MER DAN AVENUE, MIAMI BEACH, FL33139	6444 INDIAN CREEK DRIVE, MIAMI BEACH, FL. 33141	S'SNA 51 Fearmer	1407 STL 228	10 10 10 17 10		4 06/13/2019 BID SET		Filename: 2010734_L-1_UM	ING SHORDERT PLANTING AND	1
17G1 MER DISN AVENDE, MISWI DEKUR, ELISATAB		Subc 200-11, Viant, Fi Straf Certificate of Authorization Number 2040		SCALE: AS INDICATED	. A OF READED CANNERSAU PLA, LA 3986, STO	NO. DATE REVISION	APP'D. BY	Date: 02/26/20	Sheet: 29 of 48	1

(1P) (262)

an



22'-0*

SAW-PALMETTO 8.6" AT SECTION EXISTING FUNAL TERED GRADE

EXIST. GRADE

COONTIE

FLAT AREA

ROPOSED GRADE

-MATCH EXIST.

50/50 CLEAN SAND / ORGANIC MIX

EXIST, WALKAMY

EXPANSION JOINT

T T

- EXIST, SEAT WALL

PROPOSED GRADE.
VARIES UP TO 18"
BELOW TOP OF WALL

MATCH EXIST. GRADE

I 5 AT SECTION

VARJES

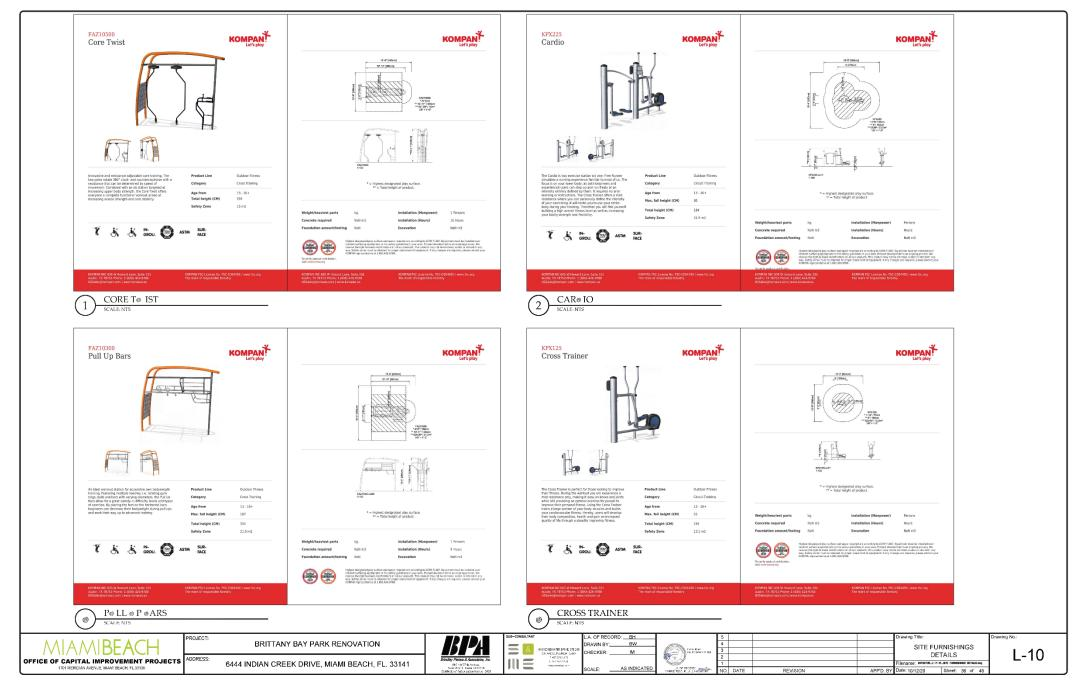
8.5' AT SECTION EXISTING - DRACTERED GRADE

CONTRACTOR TO FIELD STAKE COLITIC L WESTONE BOULDER WALL UNIT FOR PROVAL BY DITY PRIOR TO COMMENCING CONSTRUCTION

OXEYE DA S

EXIST. GRADE

6



EXISTING MANGROVE & BUTTONWOOD TREES

> LIVING SHORELINE RIP RAP FOR GRADING AROUND EXISTING TREES

GRASSES & MANGROVE PLANTING IN TREE AREA EXISTING MANGROVE & BUTTONWOOD

EXISTING SEAWALL

LIVING SHORELINE TIDAL AREA W/ MANGROVE & GRASSES

OVERLOOK



LIVING SHORELINE

8' PROMENADE

SEAWALL/SEATWALL

