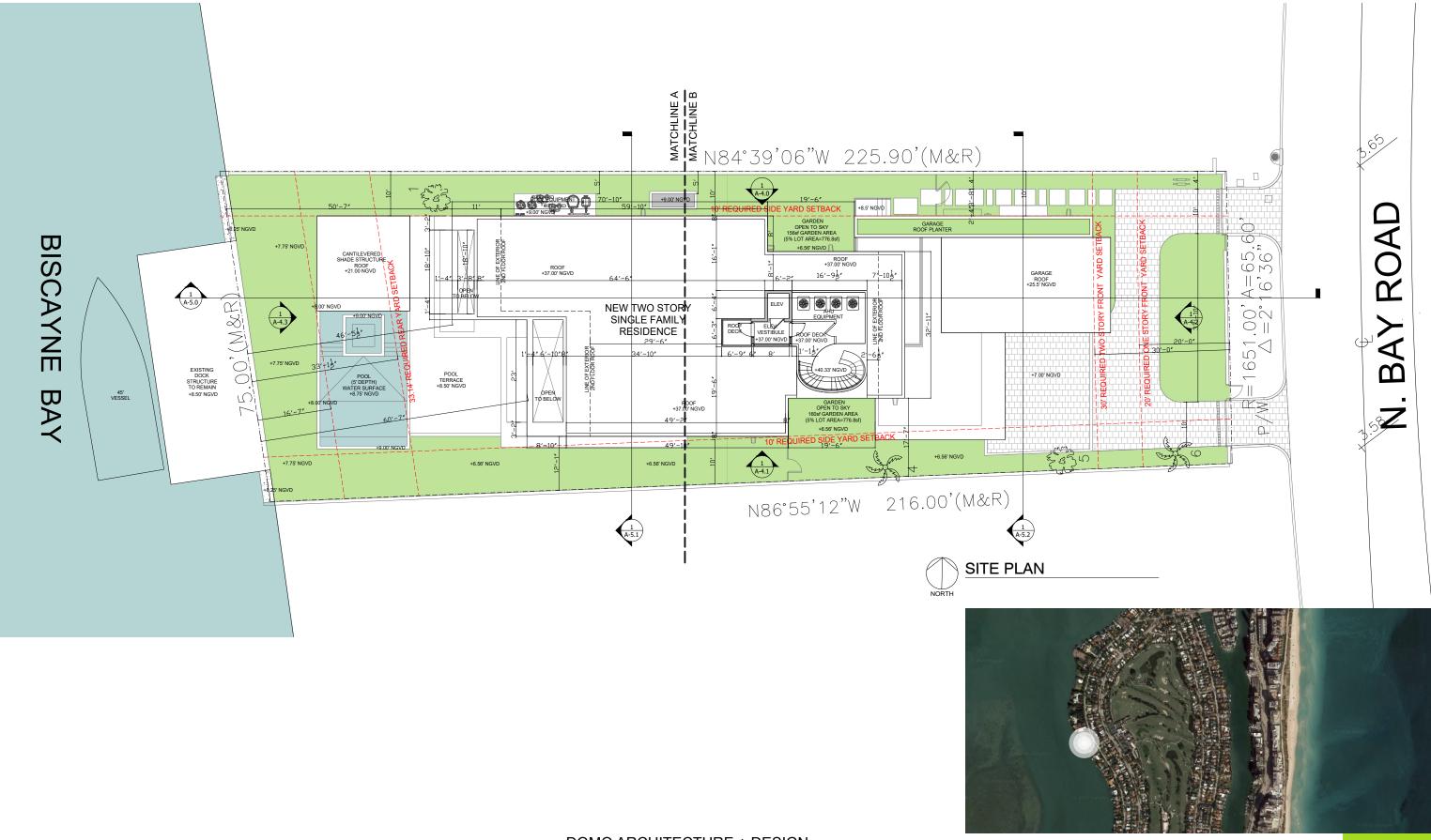
	SING	LE FAMILY RESIDEN	TAL - ZONING D	ATA SHEET	1
TEM #	Zoning Information				
#	Address:	5718 NORTH BAY ROAD, MIAMI BEACH, FL 33140			
	Folio number(s):		2-3215-003-0310		
	Board and file numbers :				
	Year built:		Zoning District: RS-3		
,	Based Flood Elevation:	+8'-0" NGVD	Grade value in NGVD:		+3.62' NGVD
	Adjusted grade (Flood+Grade/2):	+5'-9" NGVD	Free board:		+5.00'
	Lot Area:	15,536 SQ.FT			
	Lot width:	60'-9 1/2"	Lot Depth:		220'-11 1/2"
	Max Lot Coverage SF and %:	4,660.8 SF (30%)	Proposed Lot Coverage SF and %:		4,600 SF (29.6%)
0	Existing Lot Coverage SF and %:	,,,,,,,,,,,,,,,,,,,,,,,,,,,,,,,,,,,,,,,	Lot coverage deducted (garage-storage) SF:		500 SF (NOT INCL
1	Front Yard Open Space SF and %:		Rear Yard Open Space SF and %:		1764 SF (71.62%)
2	Max Unit Size SF and %:	7,768 SQ.FT (50%)	Proposed Unit Size SF and %:		8,245 SF (49.8%)
3	Existing First Floor Unit Size:	TBD	Proposed First Floor Unit Size:		5,011 SF
4	Existing Second Floor Unit Size		Proposed Second Floor volumetric Unit Size SF and % (Note: to exceed 70% of the first floor of the main home require DRB Approval)		3,138 SF (65.0%)
5 		TBD	Proposed Second Floor Unit Size SF and % :		3,138 SF
6			Proposed Roof Deck Area SF and % (Note: Maximum is 25% of the enclosed floor area immediately below):		167.0 SF (5.12%)
<u></u>		Required	Existing	Proposed	Deficiencies
7	Height:	24'-0"		28'-0"	N/A
8	Setbacks:			10'-0"	
9	Front First level:	20'-0"		20'-0"	N/A
) 	Front Second level:	30'-0"		30'-0"	N/A
1	Side 1:	10'-0"		10'-0"	ĮN/A
2	Side 2 or (facing street):	10'-0"		10'-0"	
3	Rear:	33'-1 5/8"		41'-10 5/8"	N/A
	Accessory Structure Side 1:	7'-6"		10'-0"	N/A
4	Accessory Structure Side 2 or (facing street) :	N/A		N/A	N/A
5	Accessory Structure Rear:	16'-6 7/8"		20'-1"	N/A
6	Sum of Side yard :	20'-0"		20'-0"	
7	Located within a Local Historic District?		по		
8	Designated as an individual Historic Single Family Residence Site?		no		
9	Determined to be Architecturally Significant?		no		
lotes	:				
not	applicable write N/A				
ll oth	ner data information should be presente	d like the above format			

5718 NORTH BAY ROAD MIAMI BEACH, FLORIDA

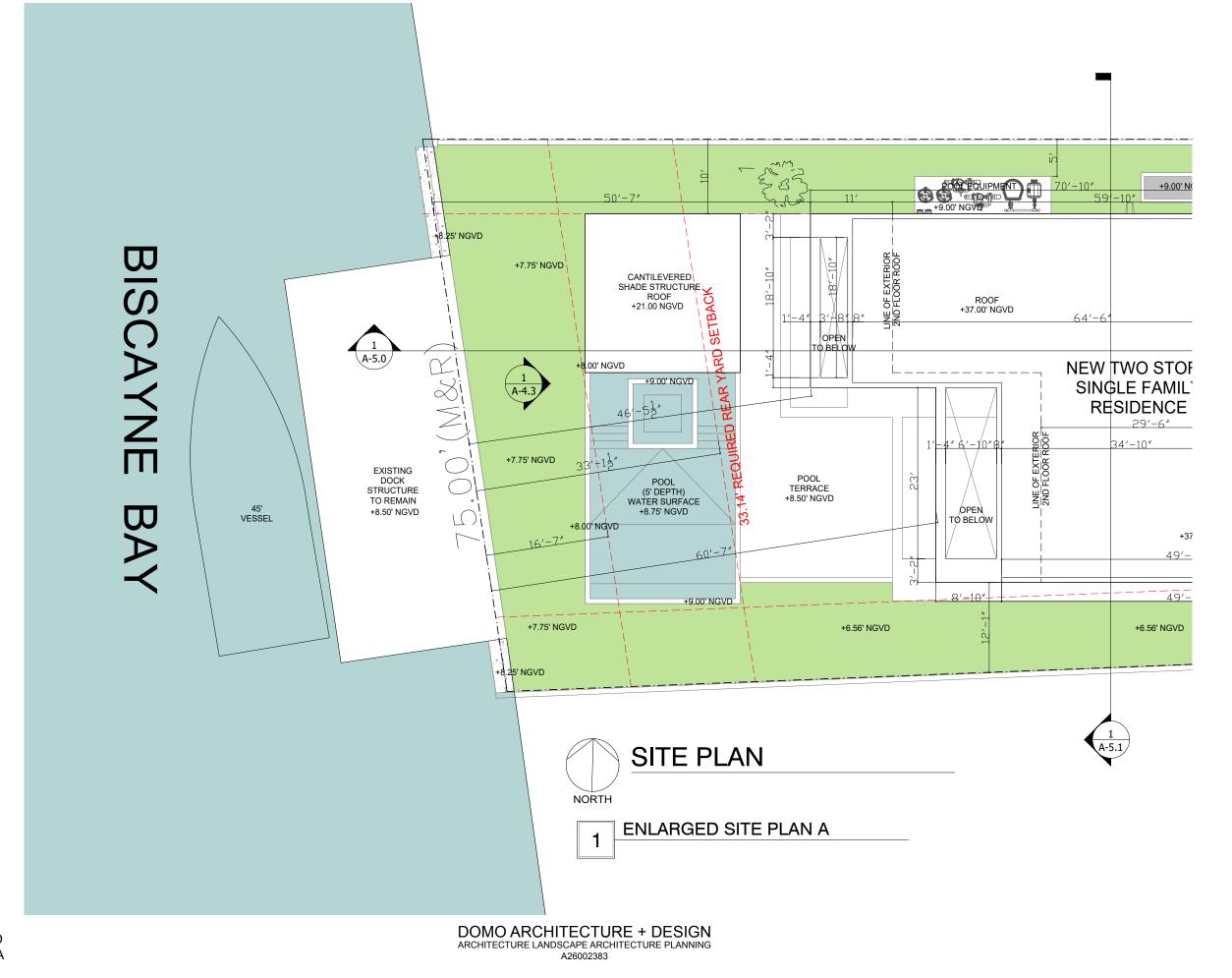
#### DOMO ARCHITECTURE + DESIGN ARCHITECTURE LANDSCAPE ARCHITECTURE PLANNING A26002383

### **PROPOSED BUILDING - SITE PLAN**



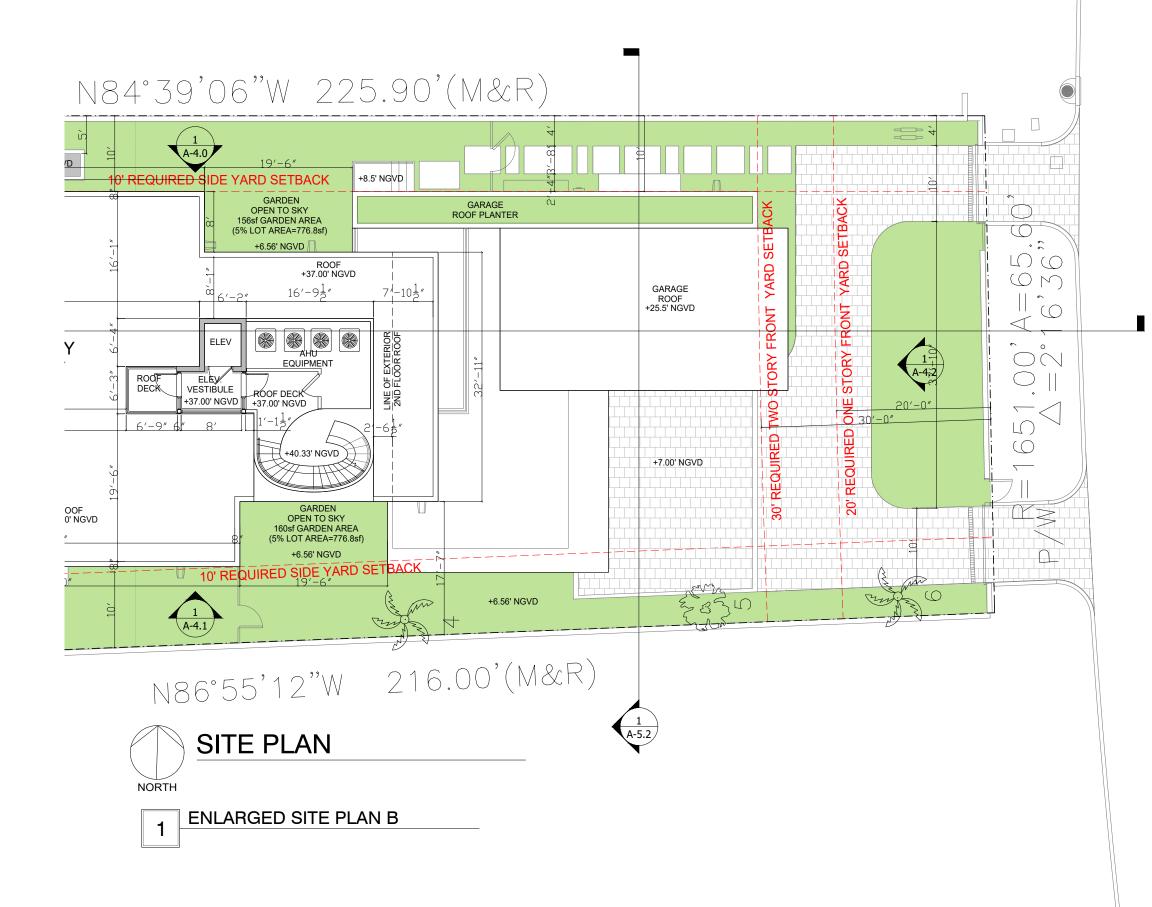
A-1.0

#### **PROPOSED BUILDING - SITE PLAN ENLARGED A**



5718 NORTH BAY ROAD MIAMI BEACH, FLORIDA

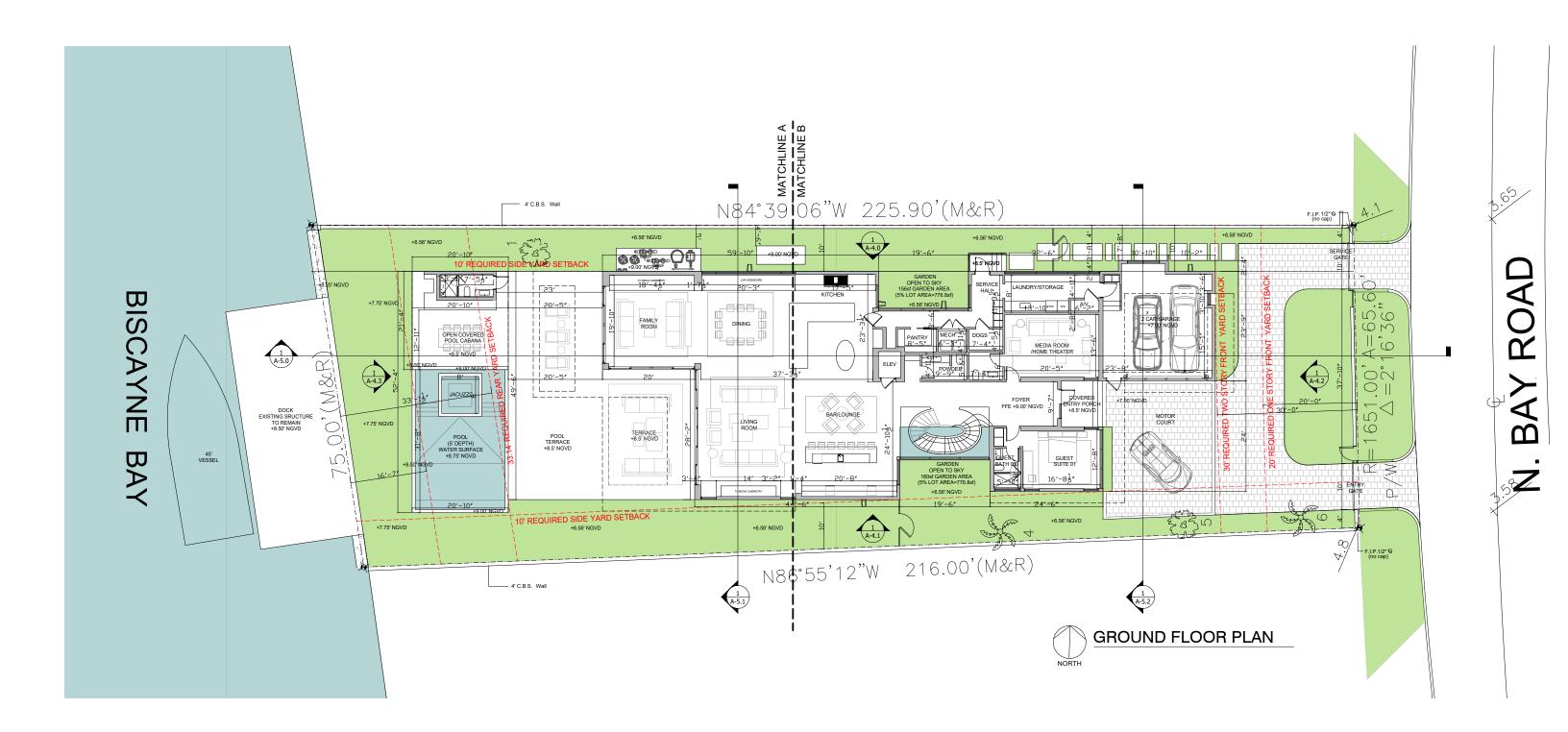
A-1.0A



6 **NAL** Ř BAY

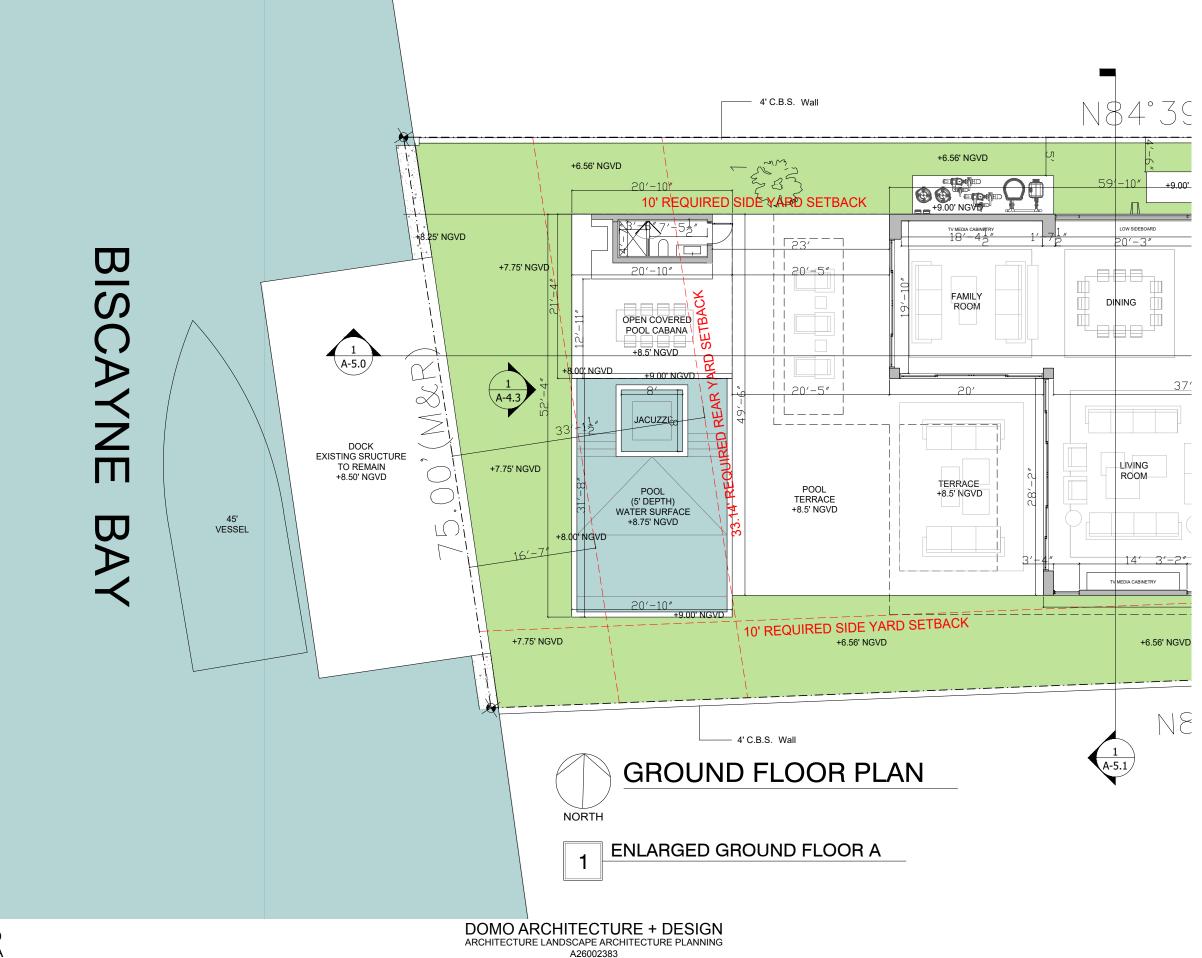


#### **PROPOSED BUILDING - GROUND FLOOR PLAN**

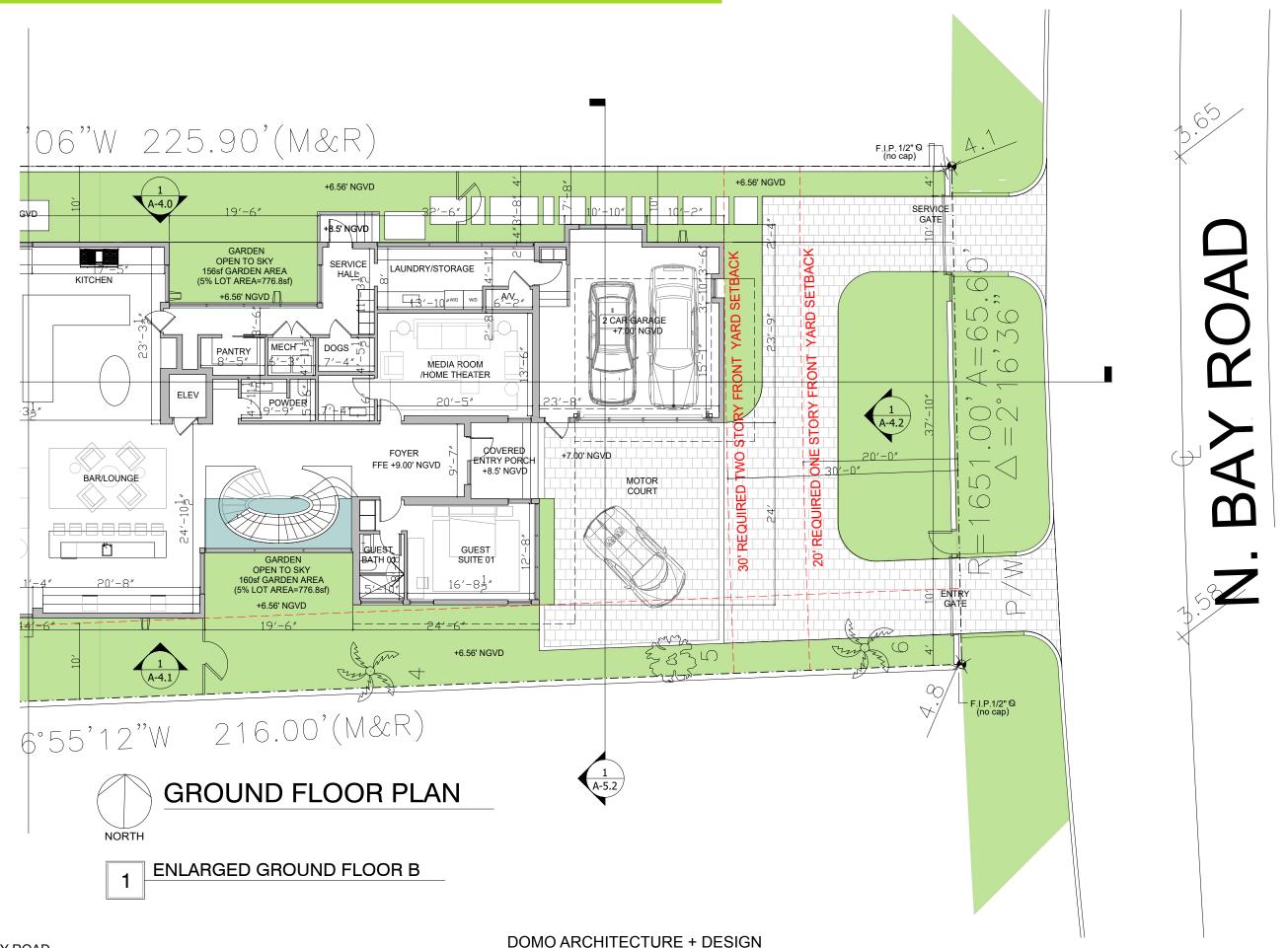


A-1.1

**PROPOSED BUILDING - GROUND FLOOR PLAN ENLARGED A** 





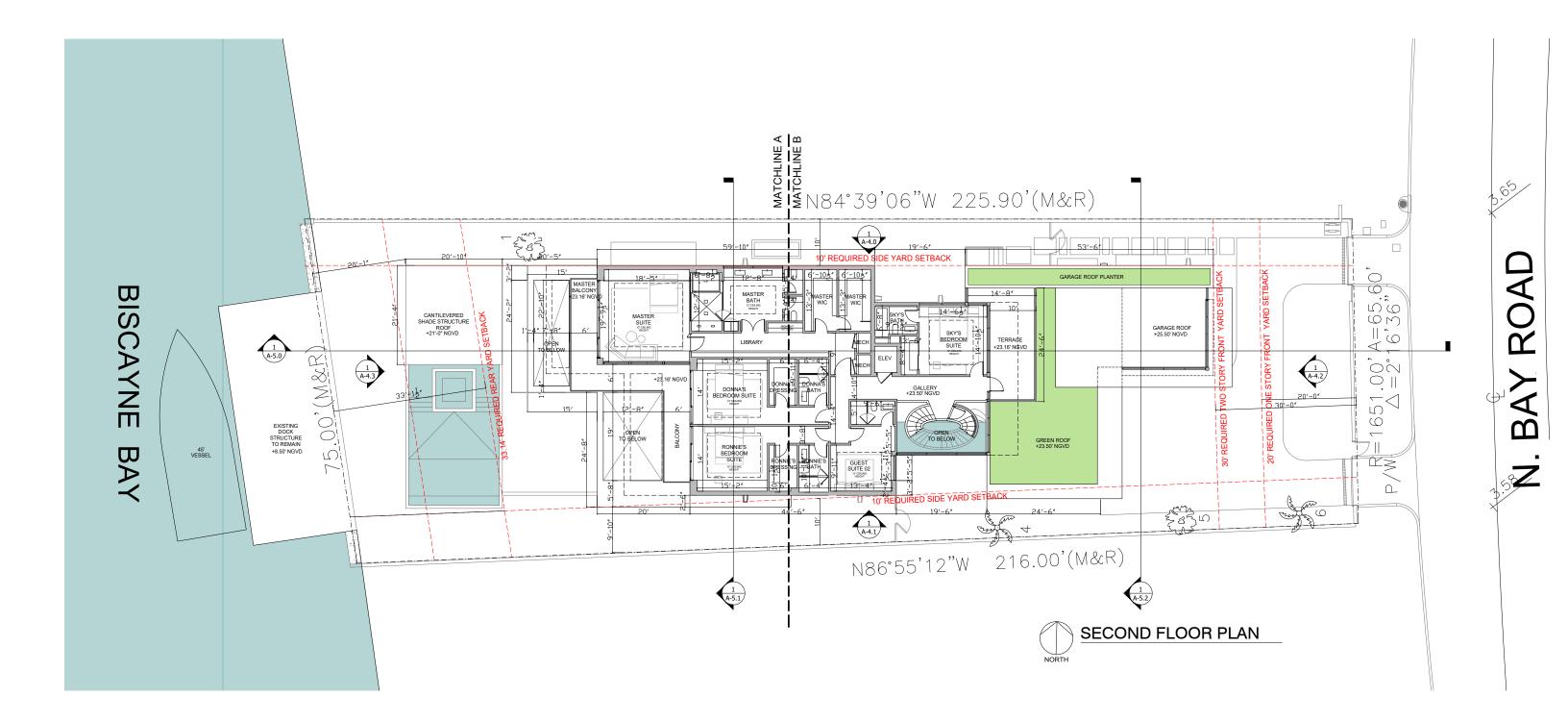


ARCHITECTURE LANDSCAPE ARCHITECTURE PLANNING

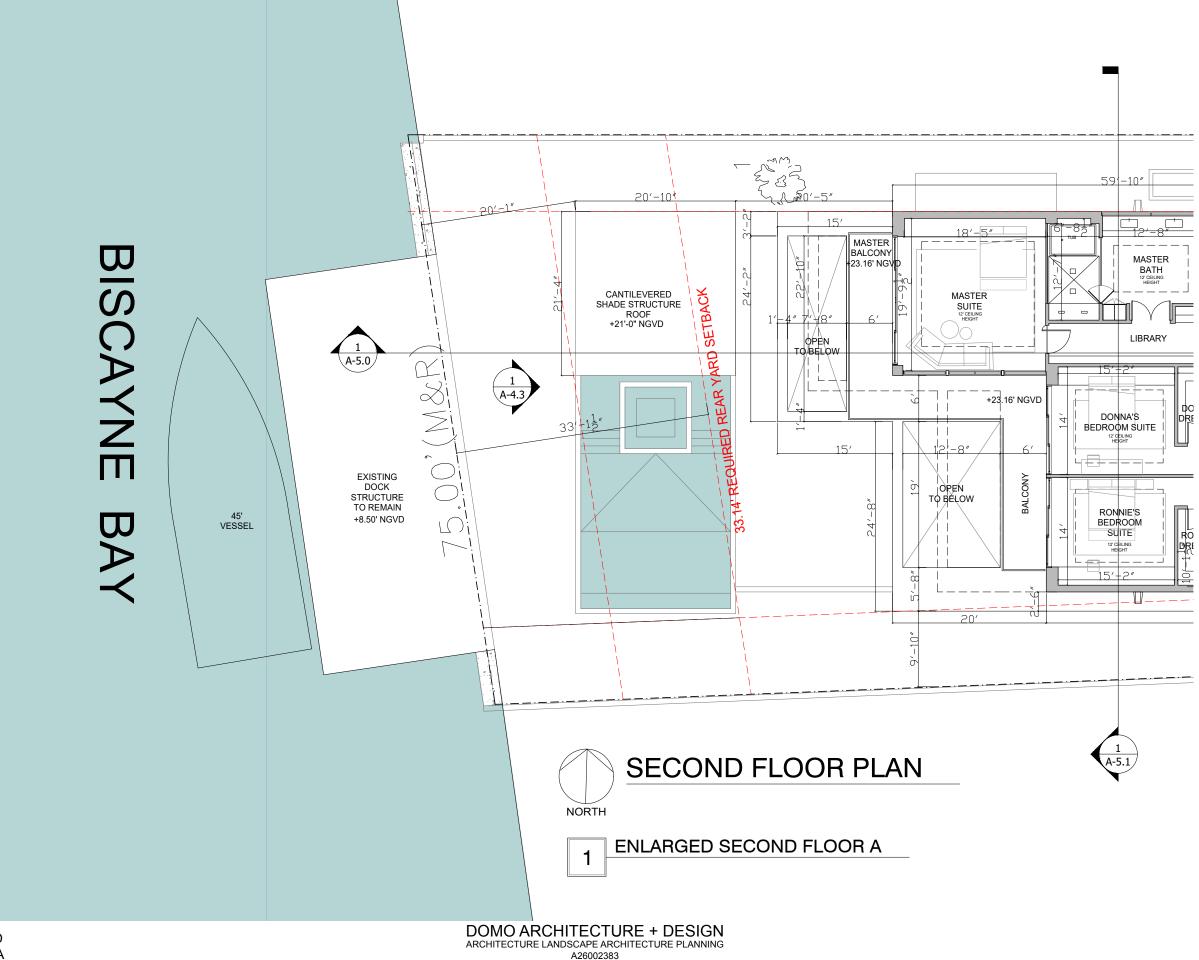
A26002383



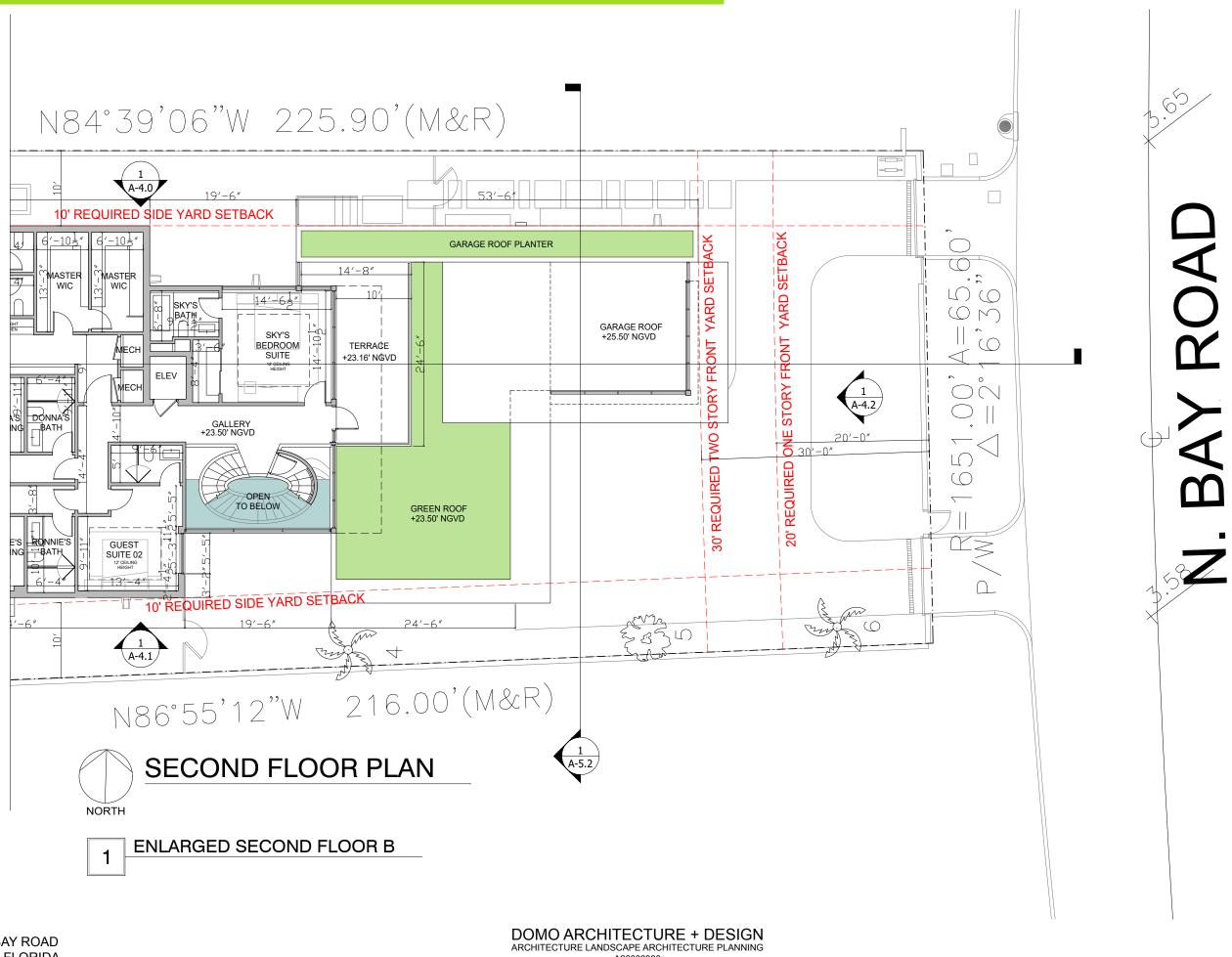
### **PROPOSED BUILDING - SECOND FLOOR PLAN**



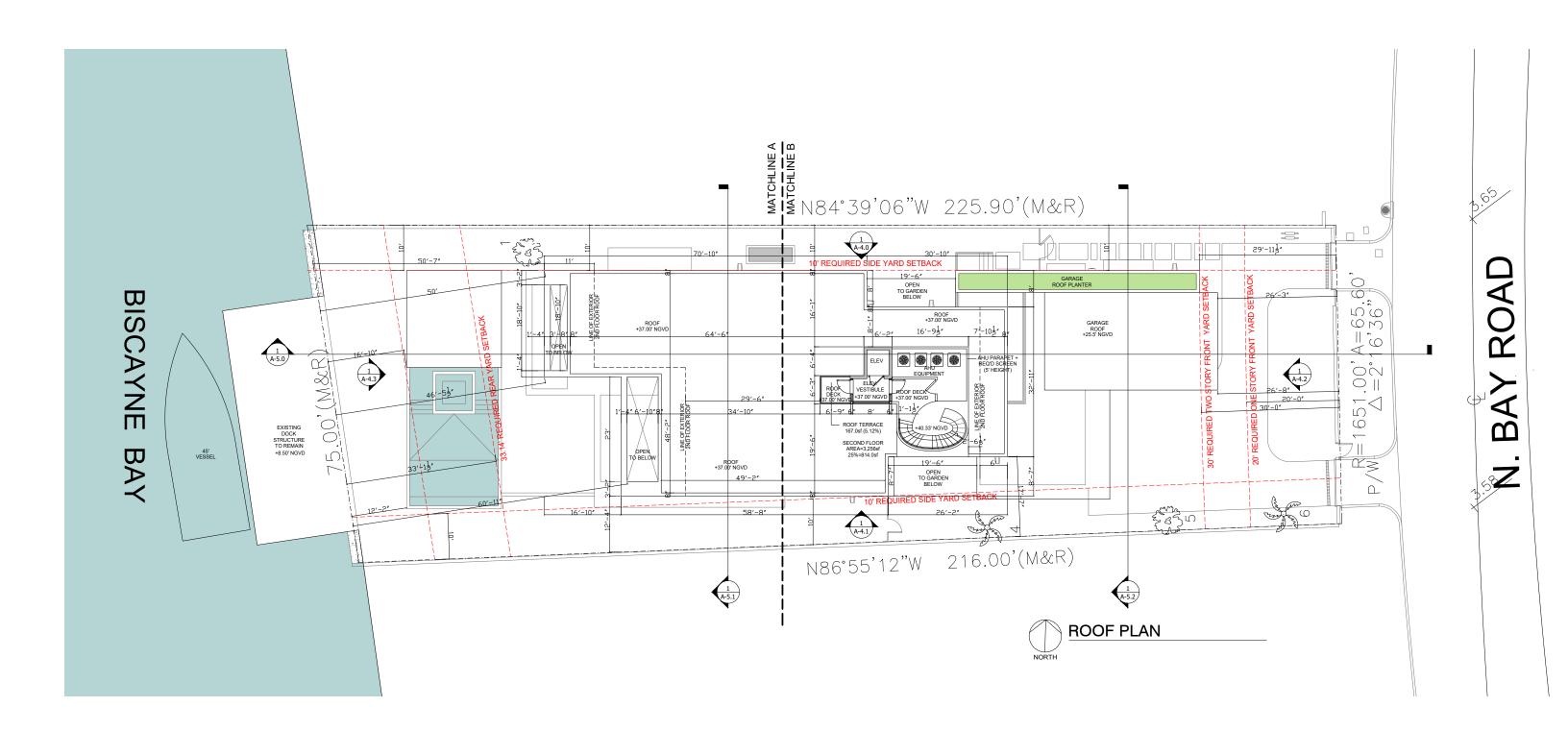
## PROPOSED BUILDING - SECOND FLOOR PLAN ENLARGED A





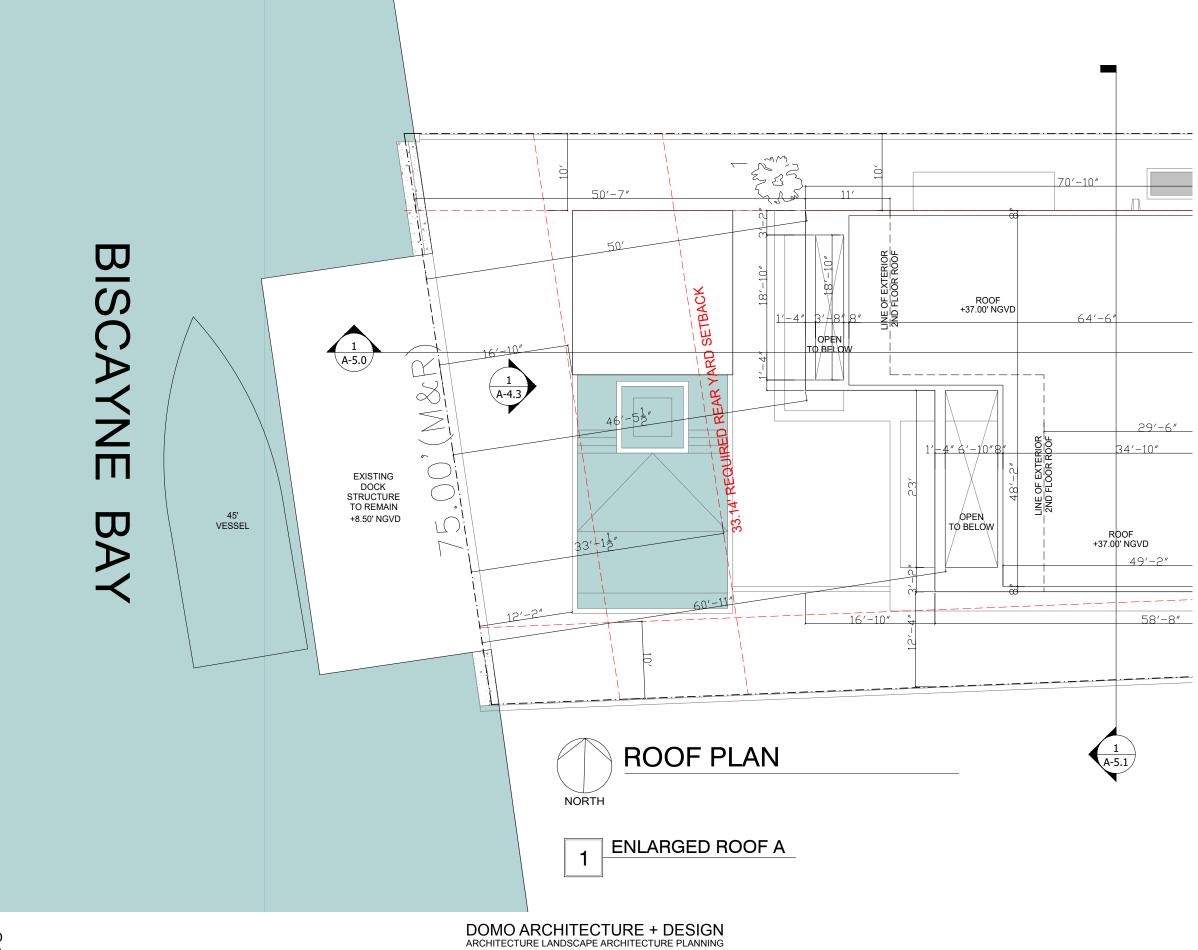


A-1.2B



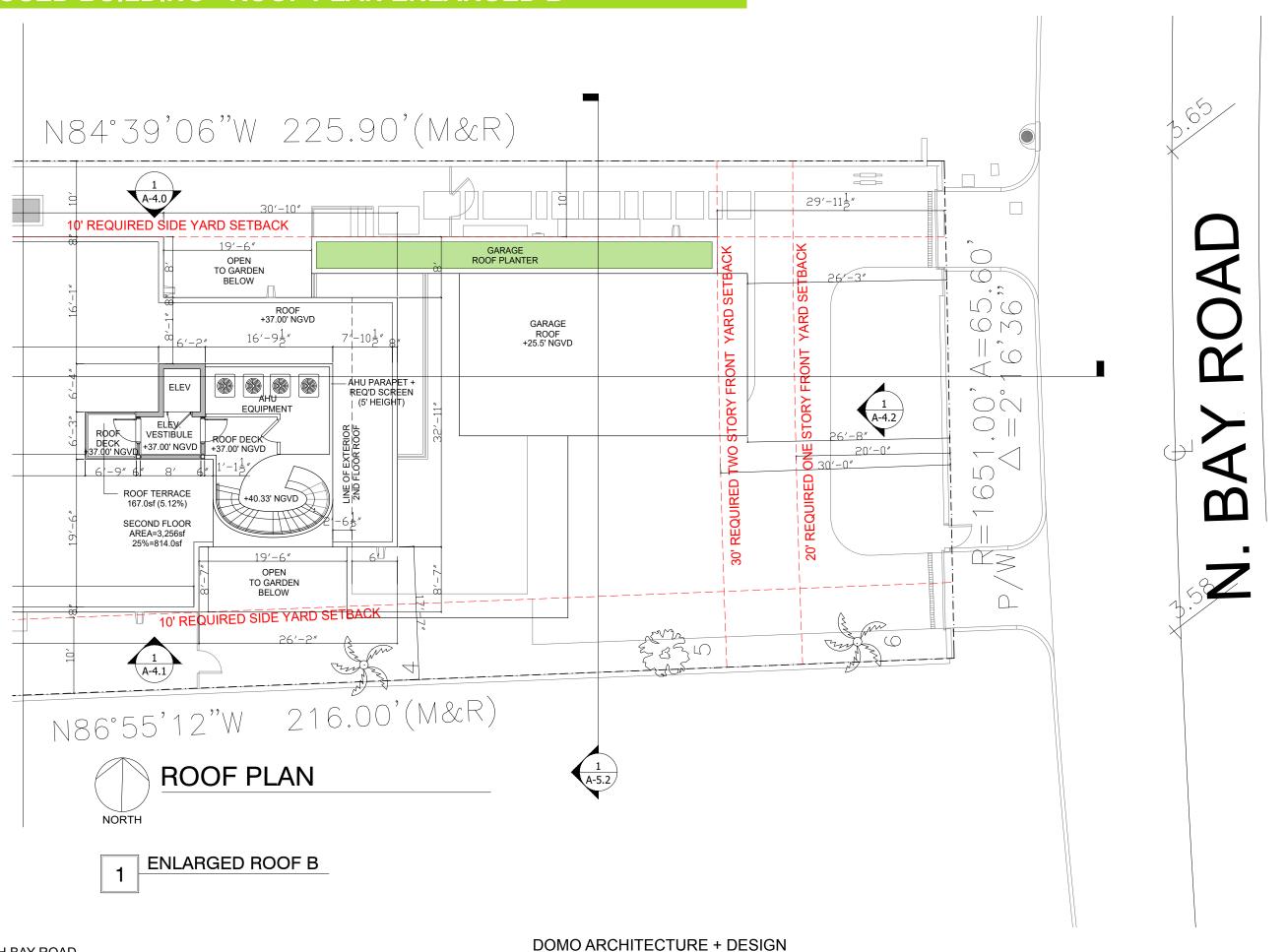
A-1.3

### **PROPOSED BUILDING - ROOF PLAN ENLARGED A**



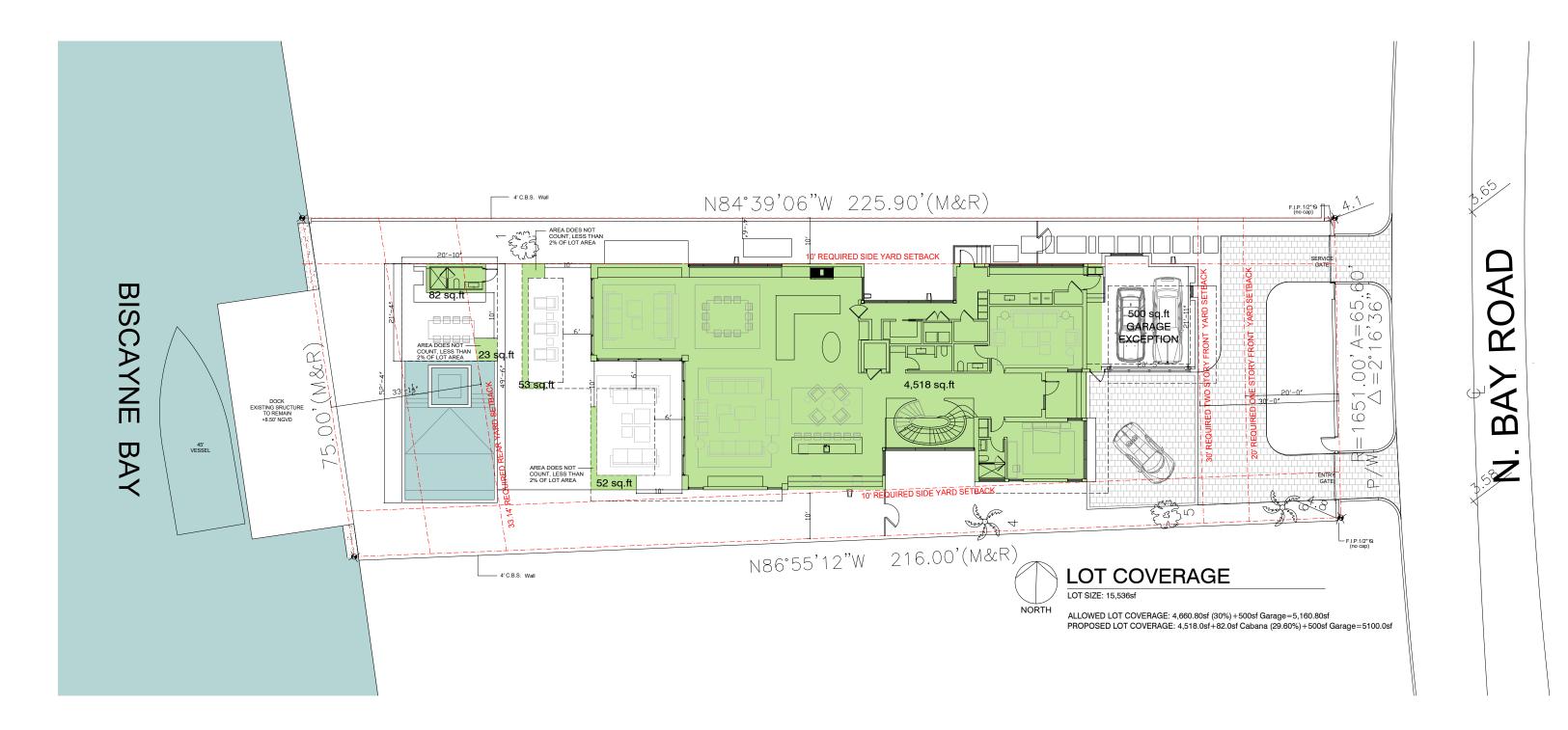
A26002383

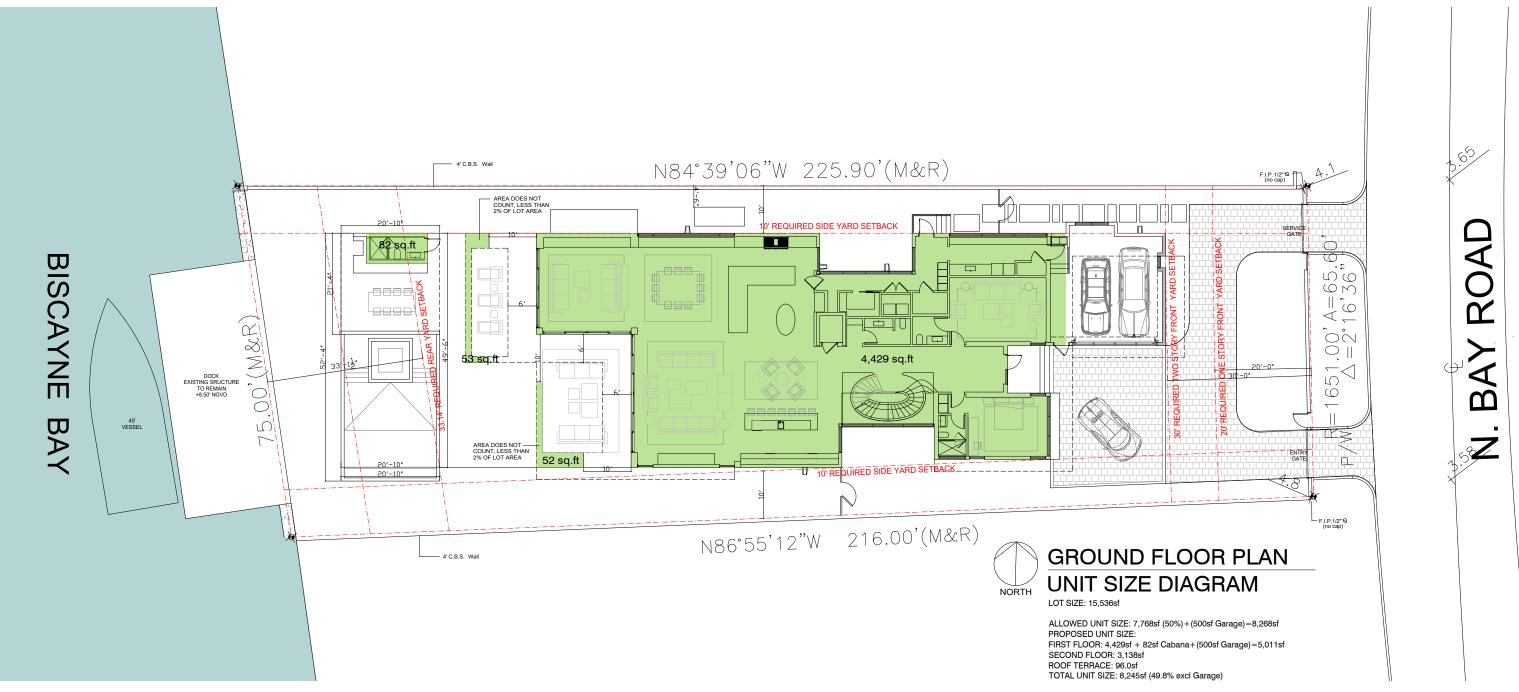




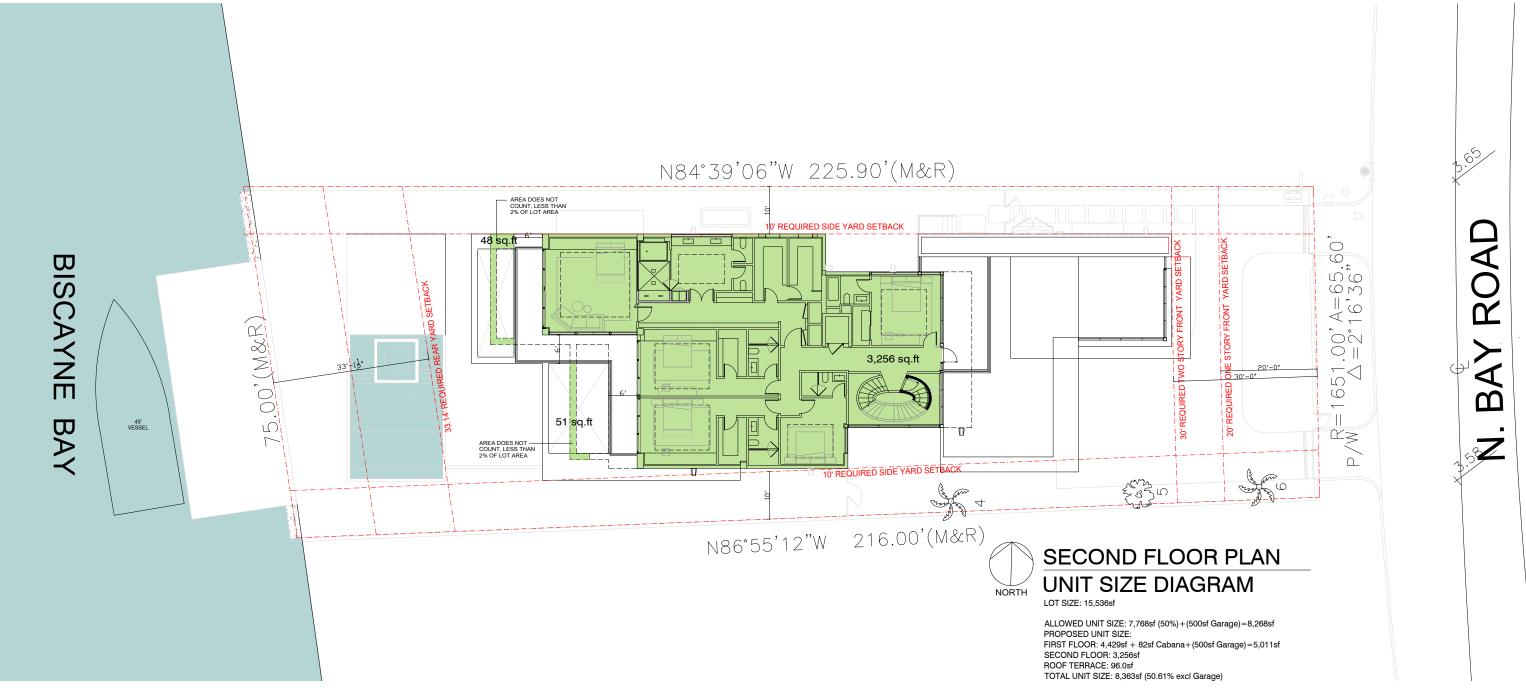


### **ZONING DIAGRAM - LOT COVERAGE**

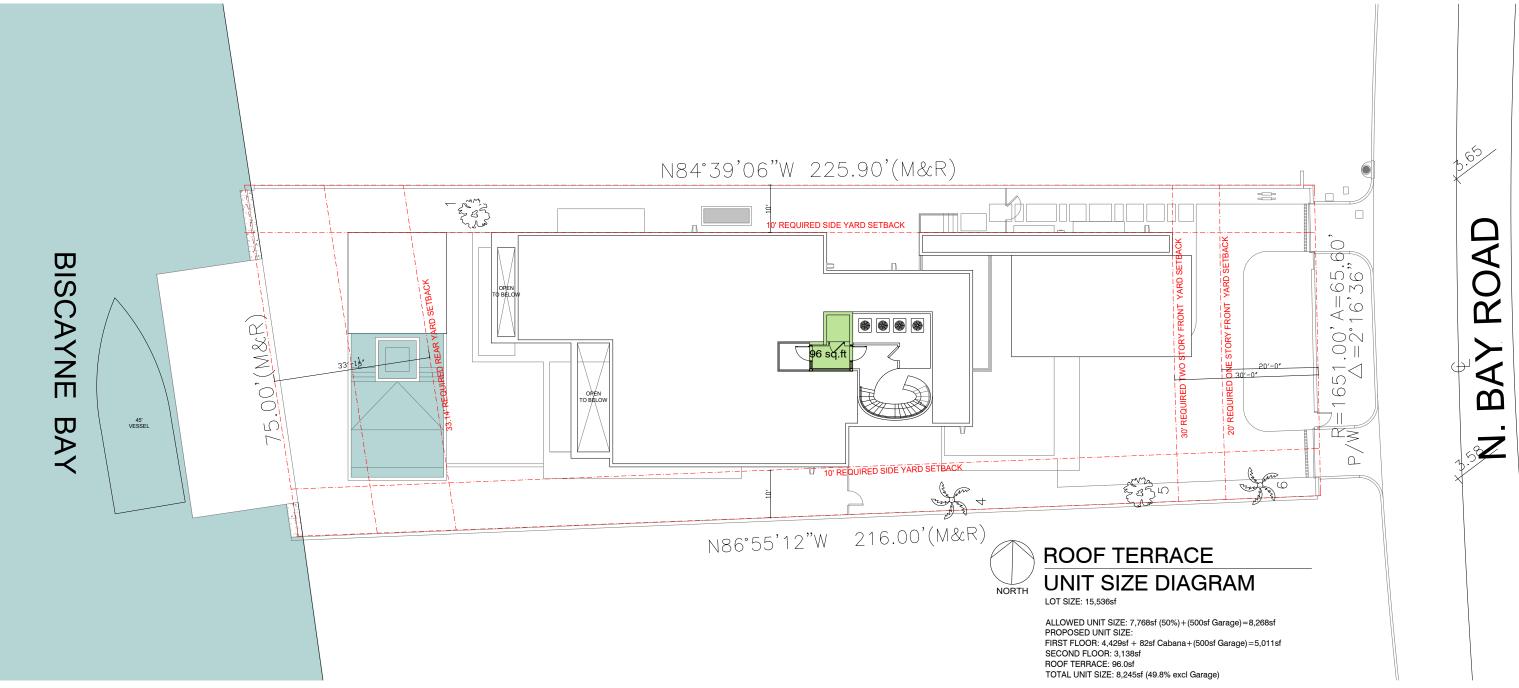




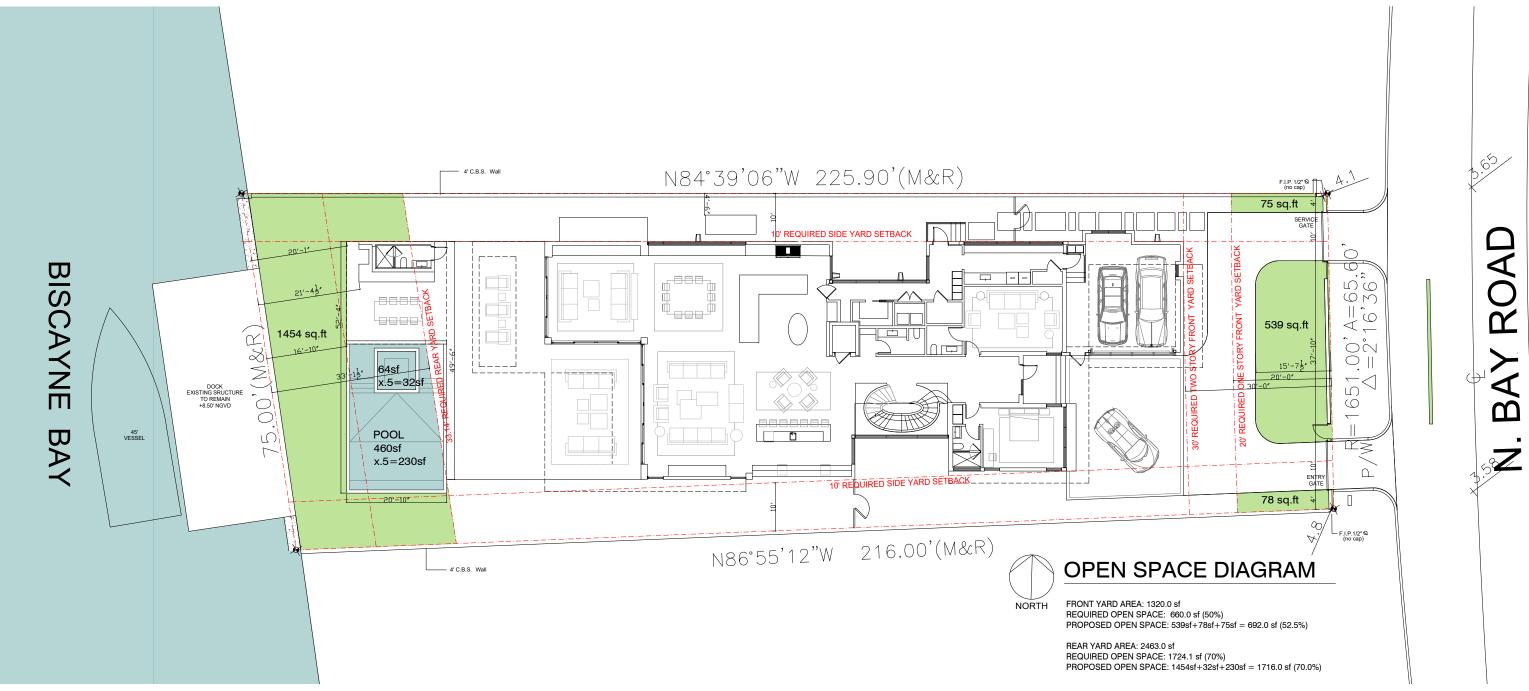
A-2.1



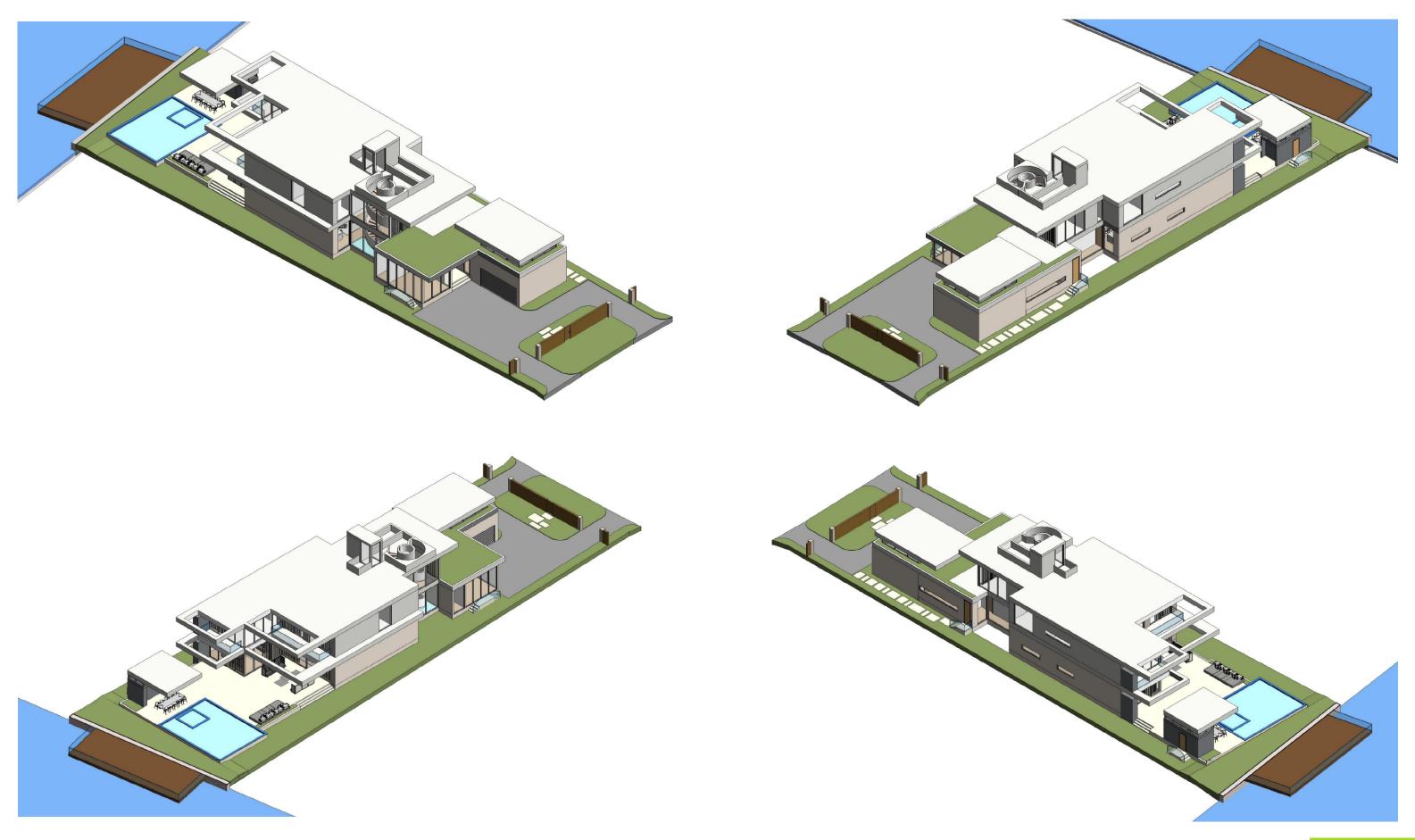




A-2.3

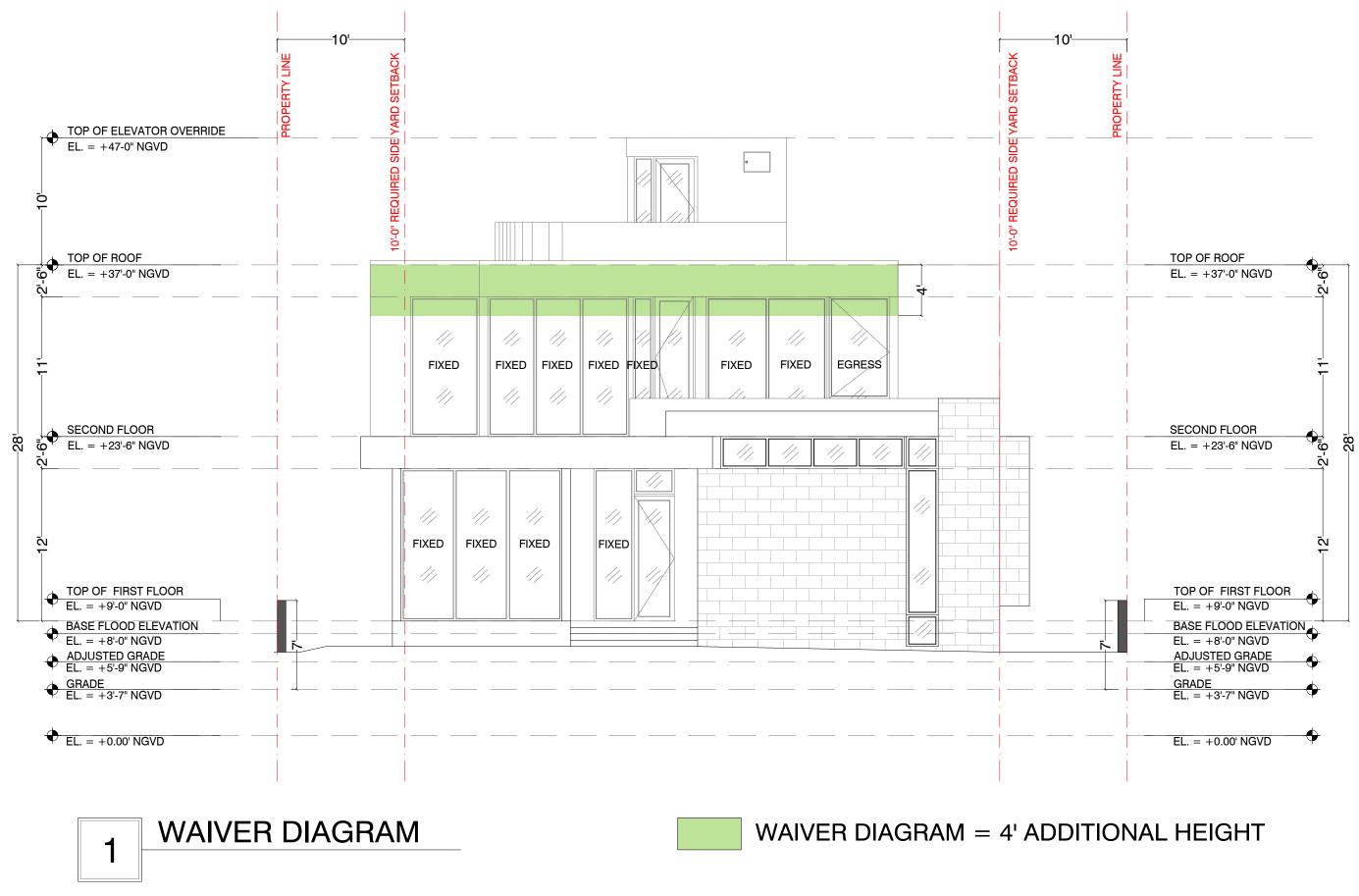


## **AXONOMETRIC VIEWS**

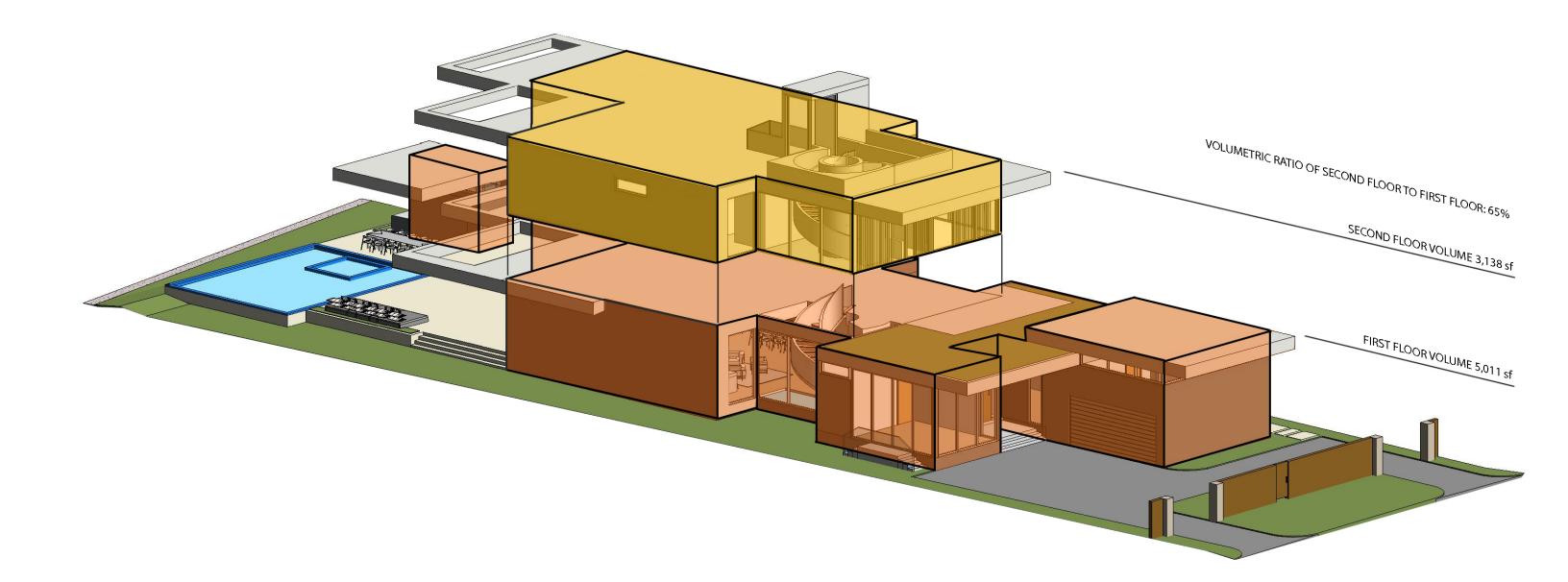




#### **WAIVER DIAGRAM**



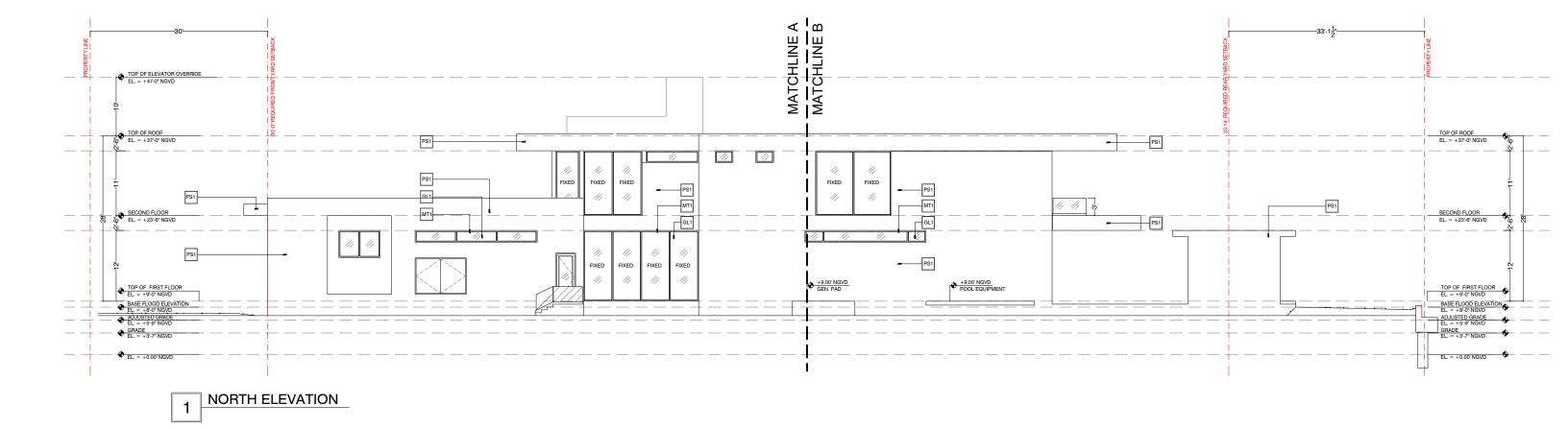
#### A-2.6



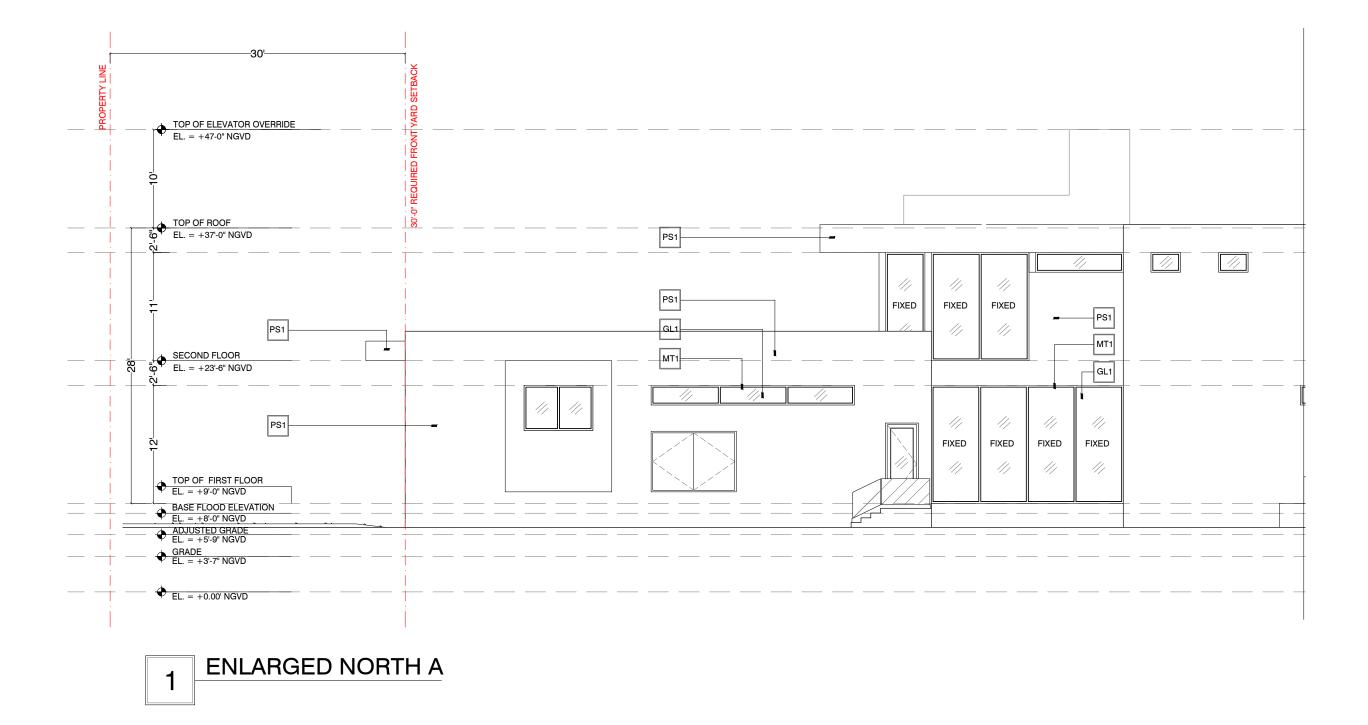






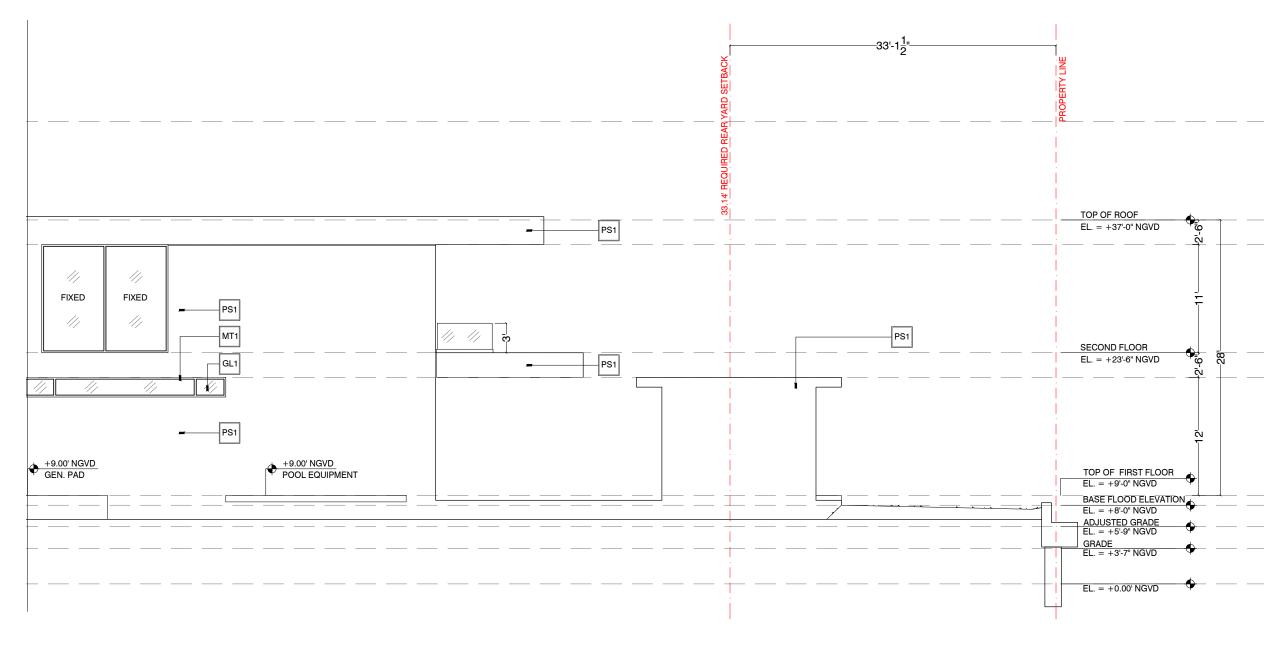








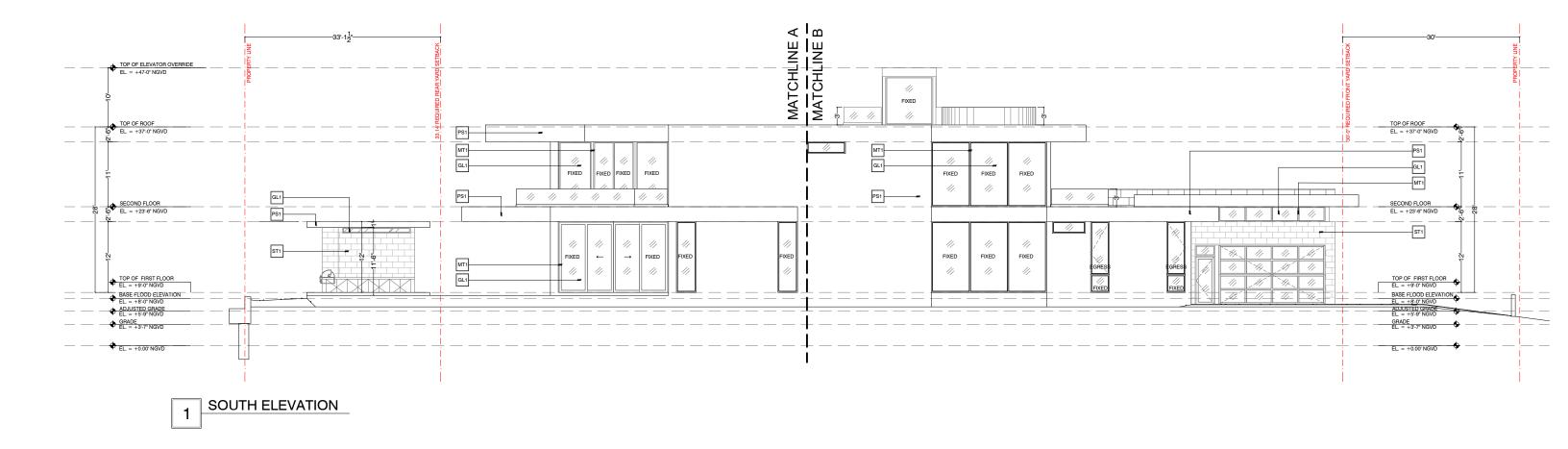
### **ELEVATIONS - NORTH ENLARGED B**



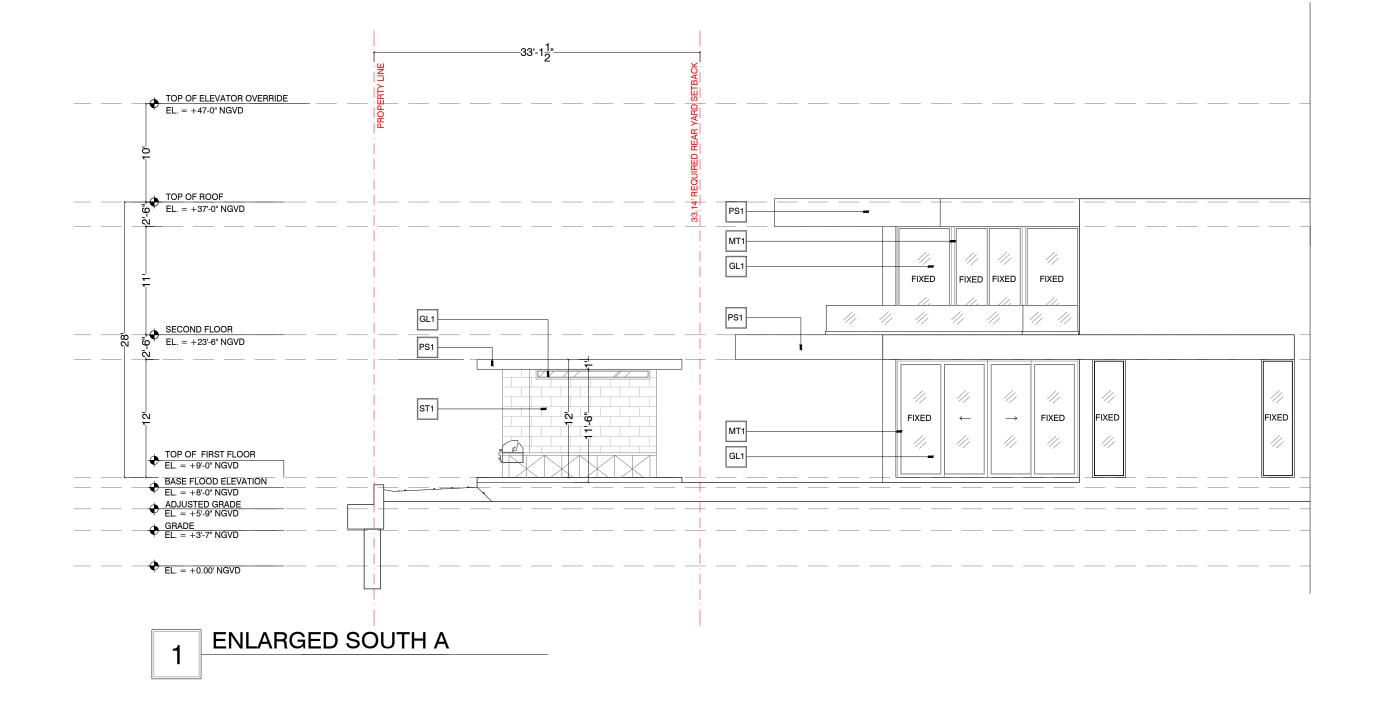


A-4.0B

#### **ELEVATIONS - SOUTH**

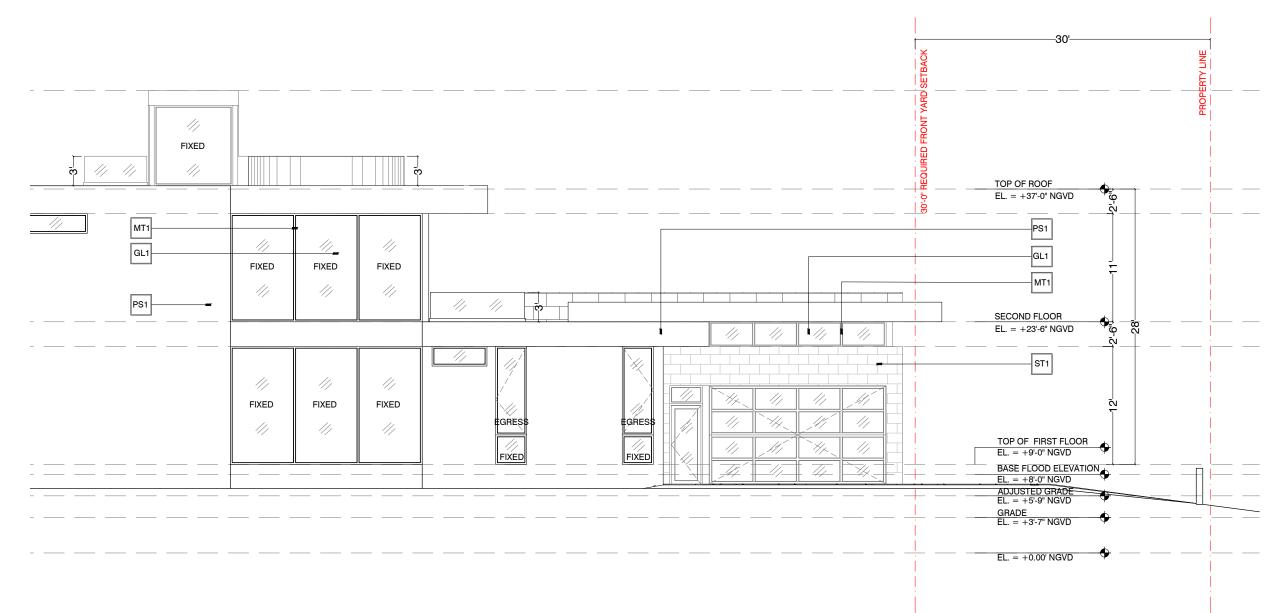








#### **ELEVATIONS - SOUTH ENLARGED B**

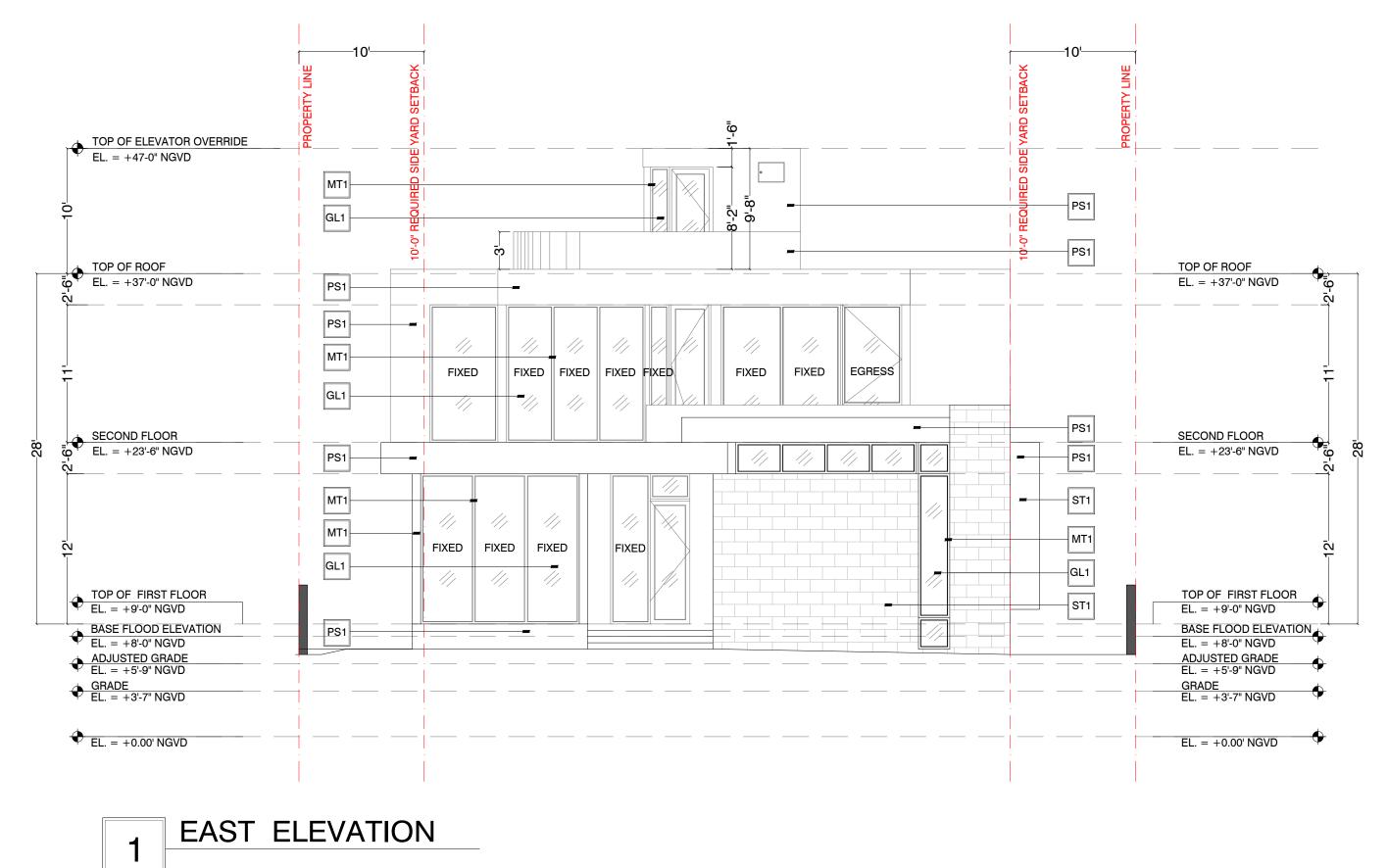


1 ENLARGED SOUTH B

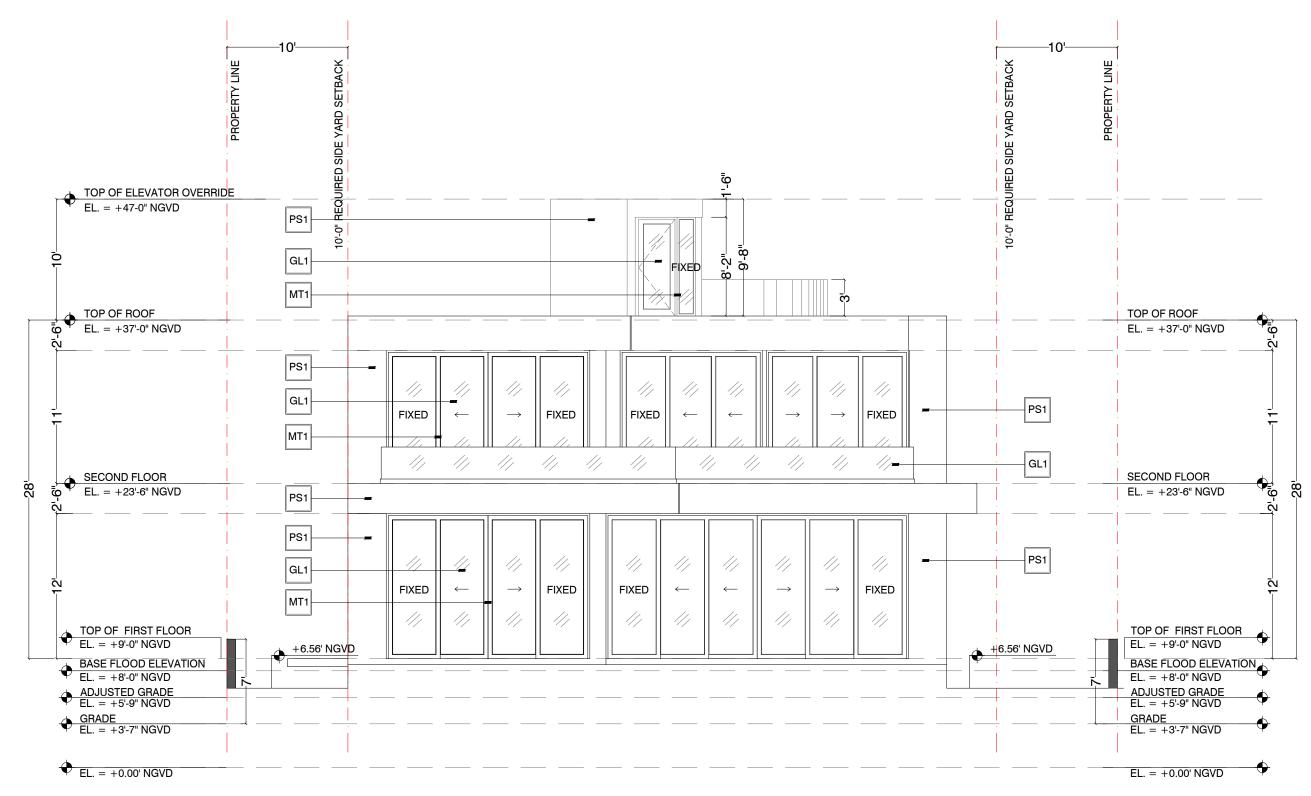
DOMO ARCHITECTURE + DESIGN ARCHITECTURE LANDSCAPE ARCHITECTURE PLANNING A26002383



#### **ELEVATIONS - EAST**

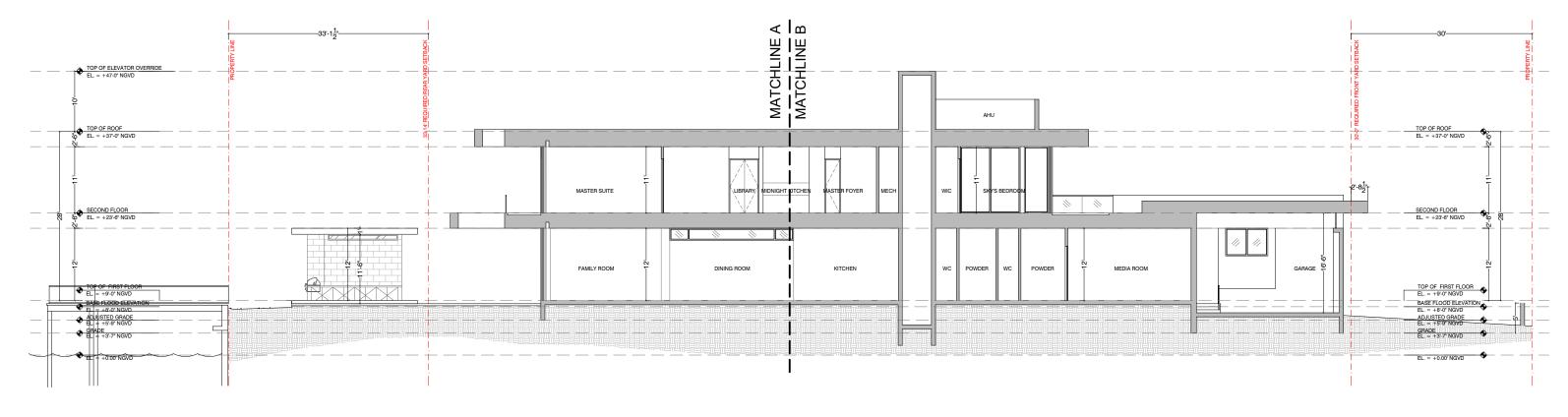


#### **ELEVATIONS - WEST**



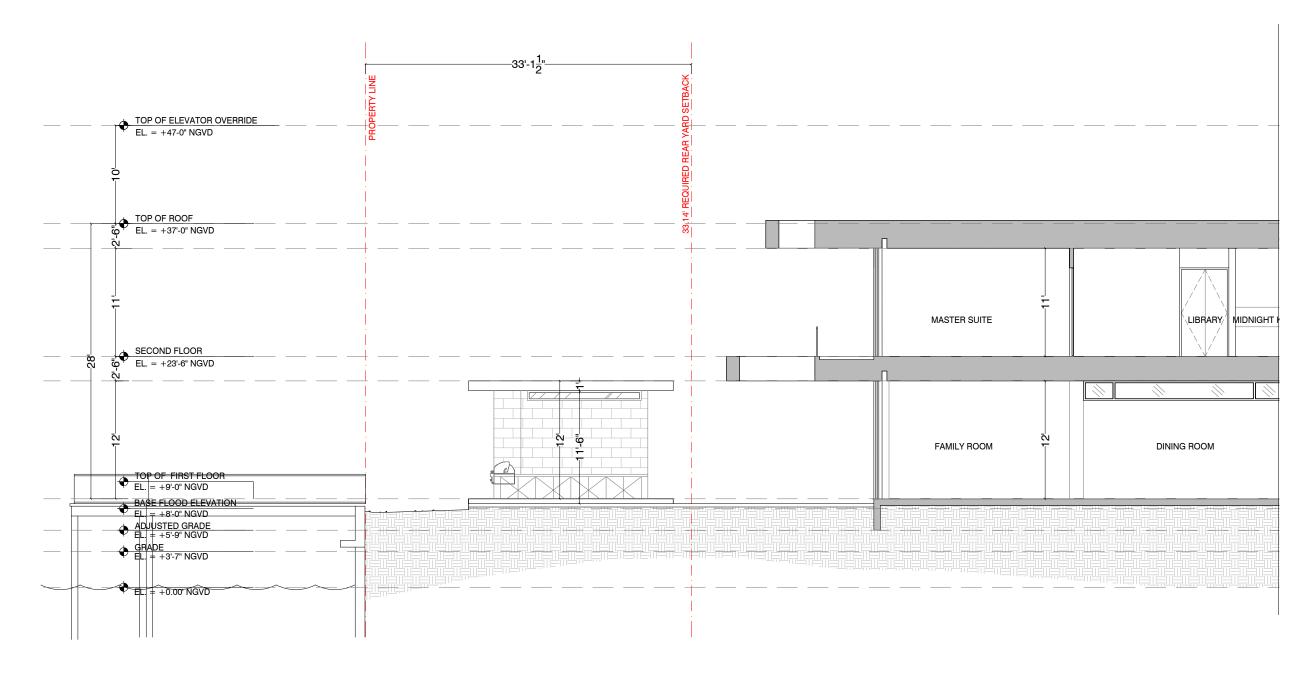


A-4.3



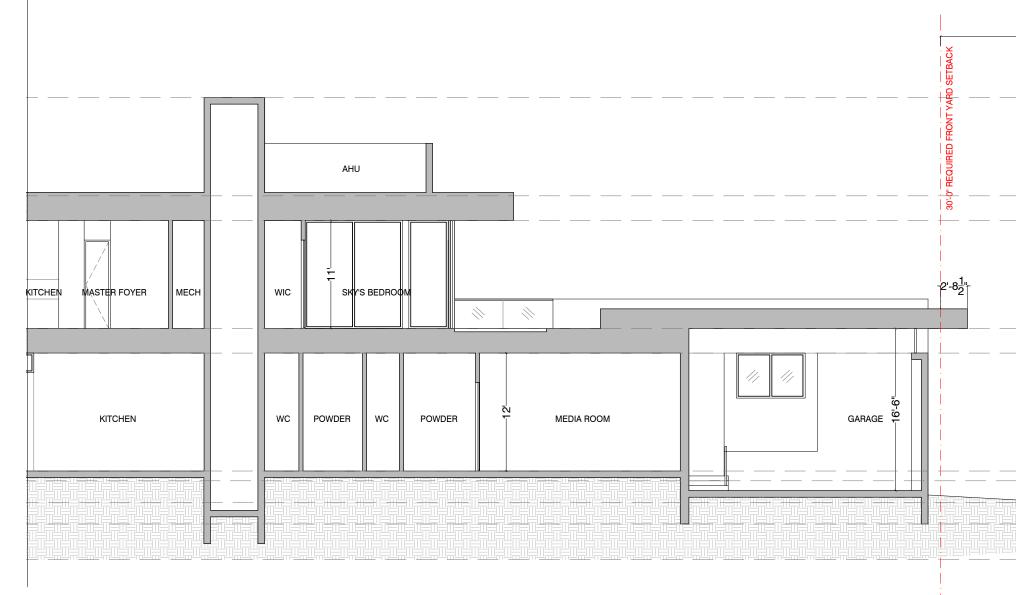
1 LONGITUDINAL SECTION



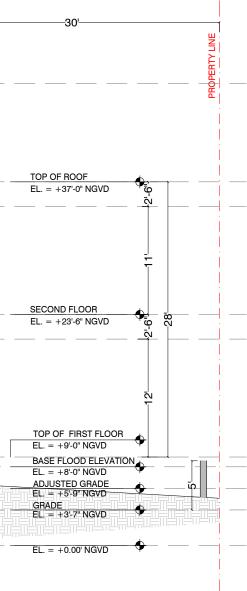






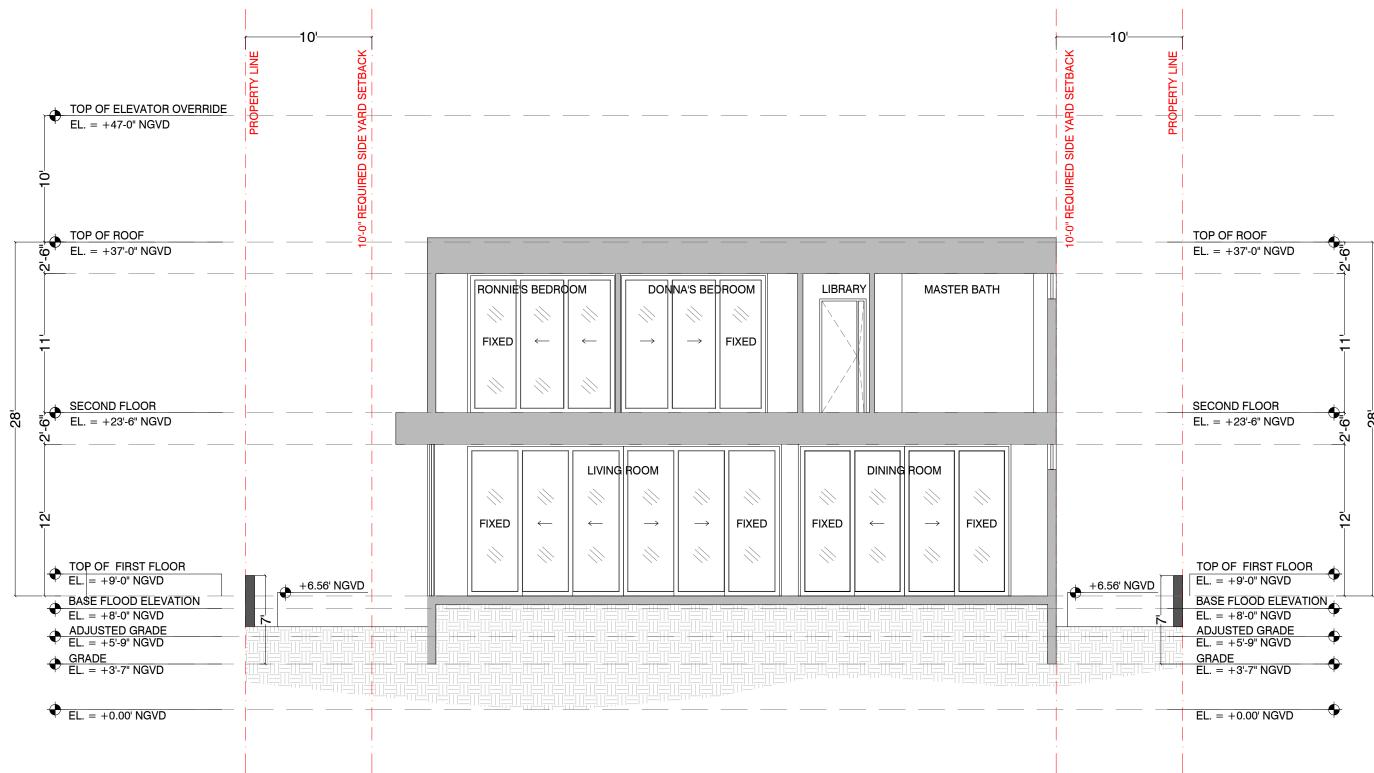








#### **SECTIONS**



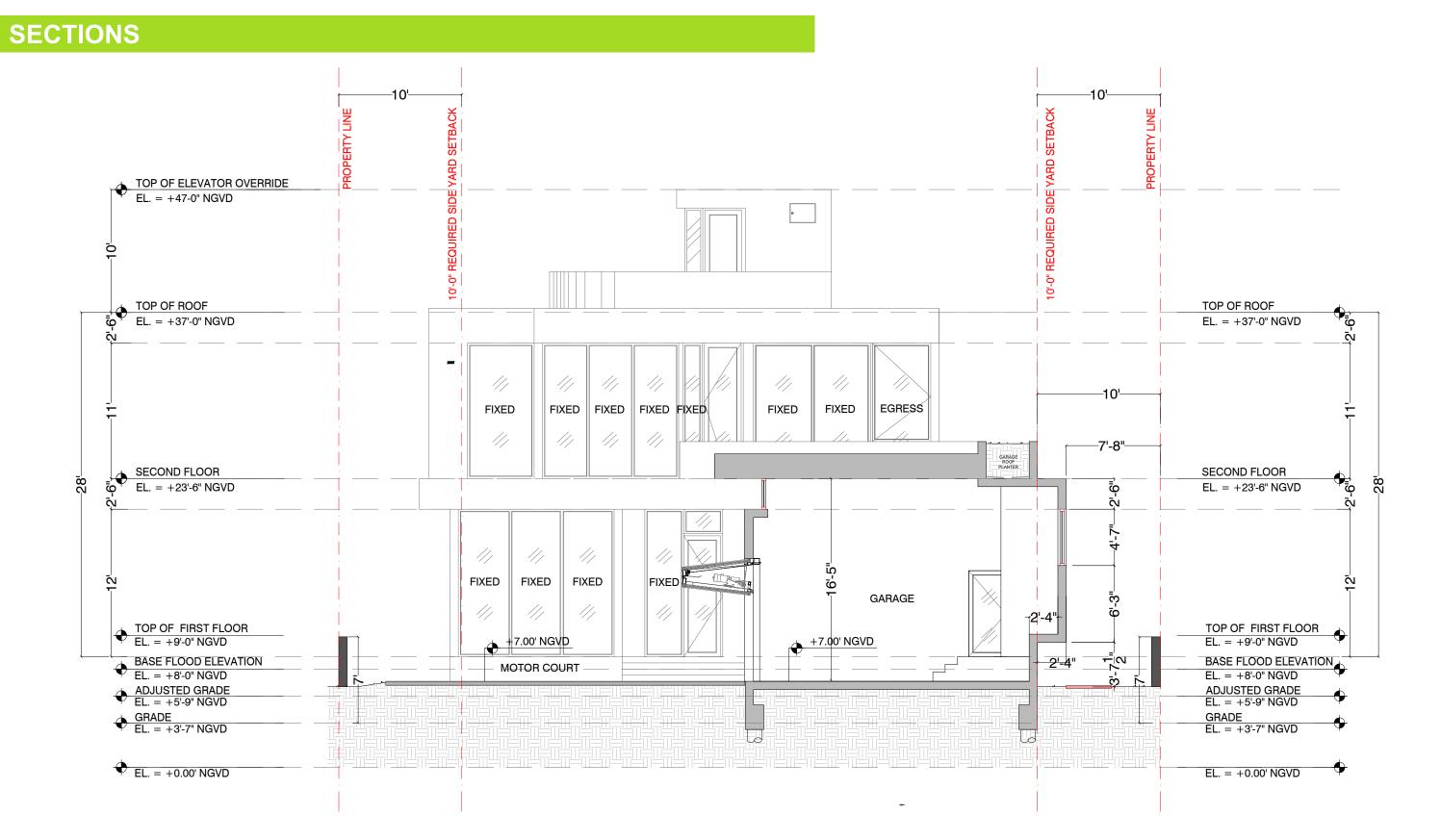
**TRANSVERSE SECTION** 1

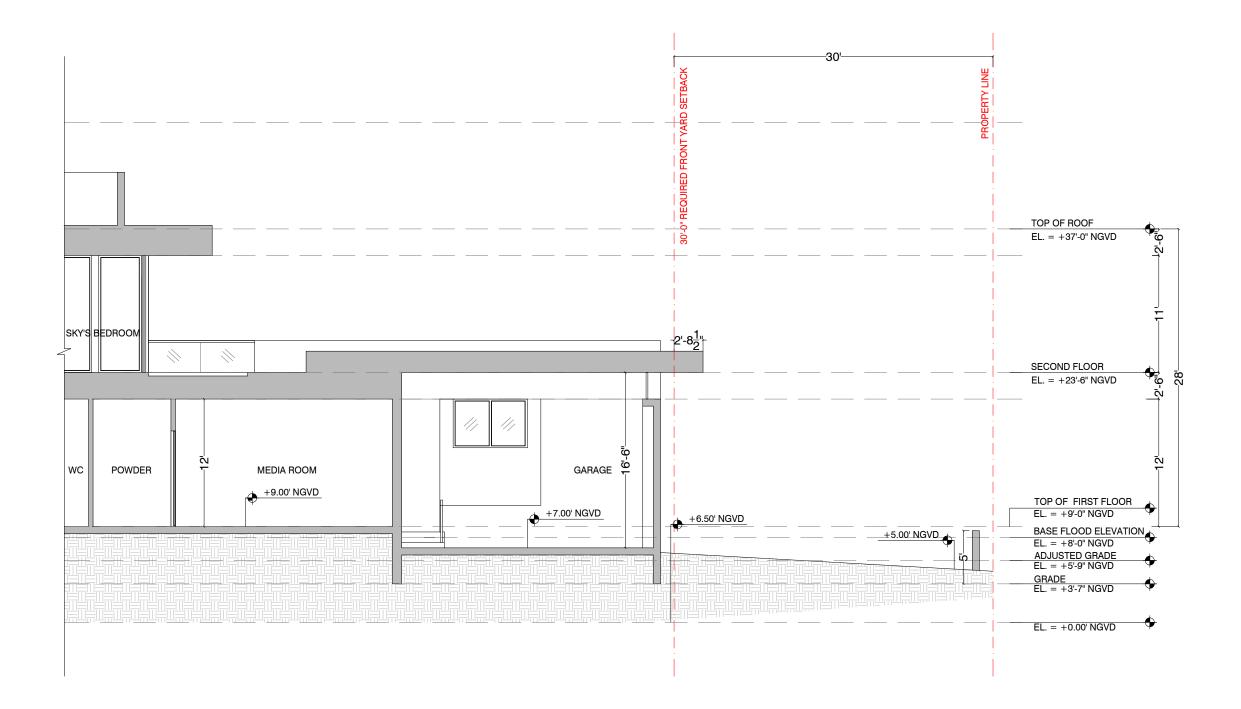
#### DOMO ARCHITECTURE + DESIGN ARCHITECTURE LANDSCAPE ARCHITECTURE PLANNING A26002383

A-5.1

#### DOMO ARCHITECTURE + DESIGN ARCHITECTURE LANDSCAPE ARCHITECTURE PLANNING A26002383

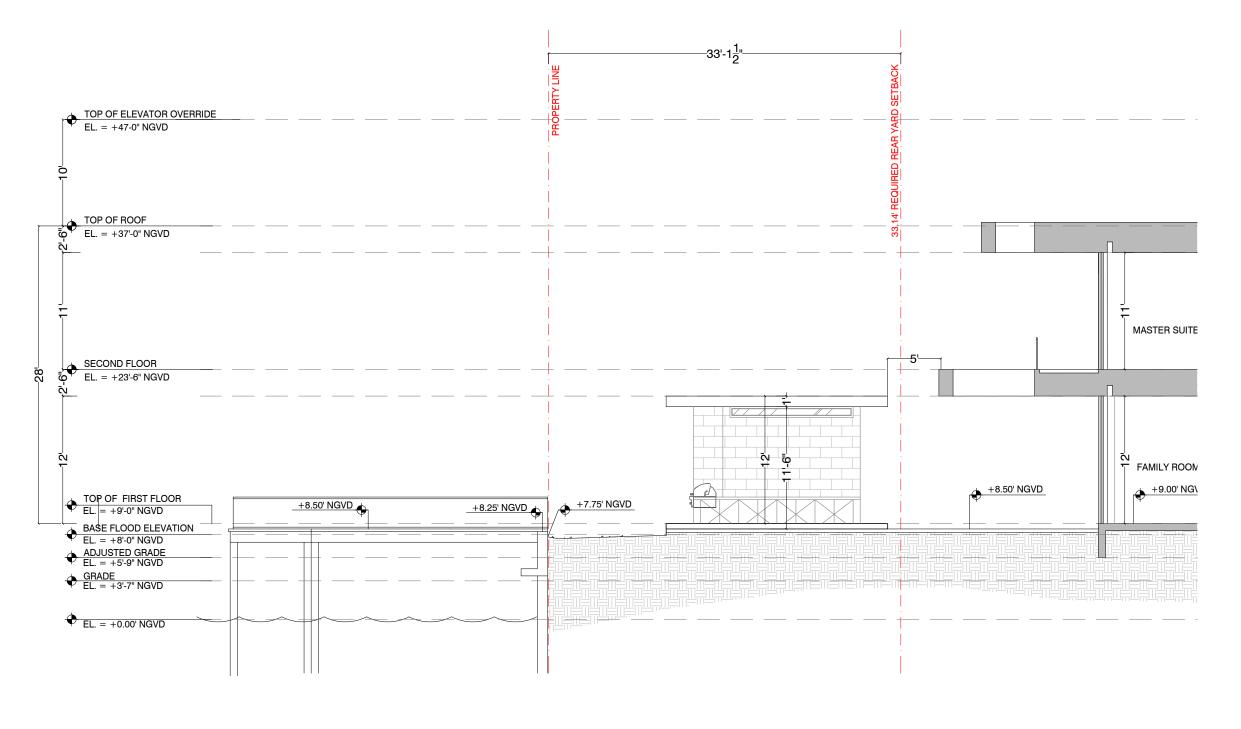
# 1 TRANSVERSE SECTION





# 1 FRONT YARD SECTION

A-6.0



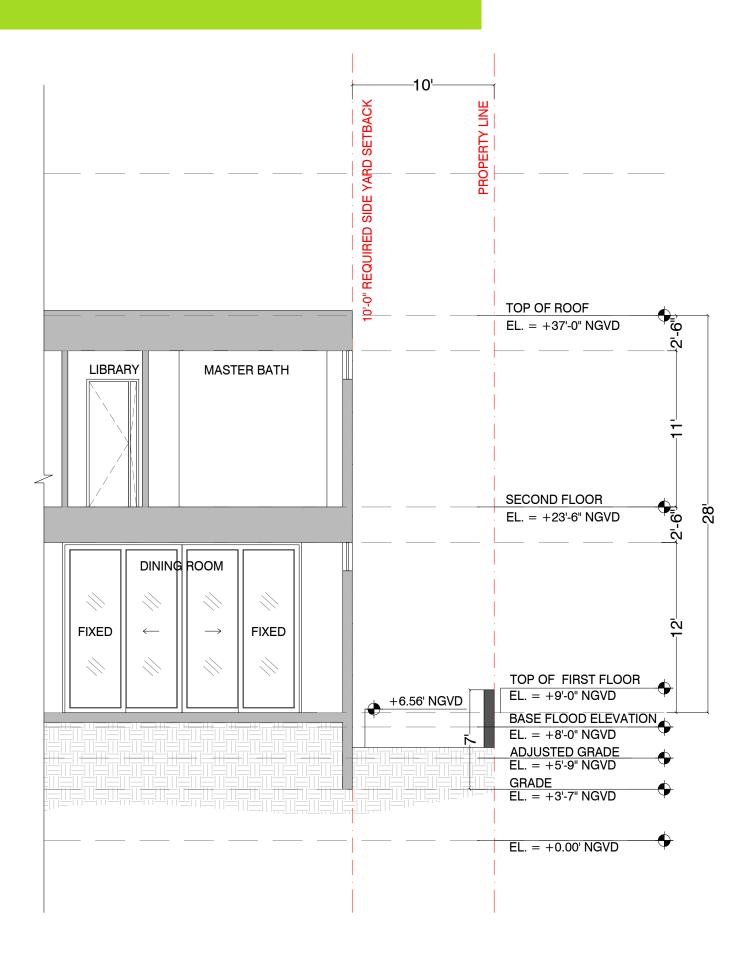
1 REAR YARD SECTION



#### **SIDE YARD SECTIONS**



#### SIDE YARD SECTIONS



DOMO ARCHITECTURE + DESIGN ARCHITECTURE LANDSCAPE ARCHITECTURE PLANNING A26002383

A-6.3



MAIN ENTRY VIEW





REAR VIEW

